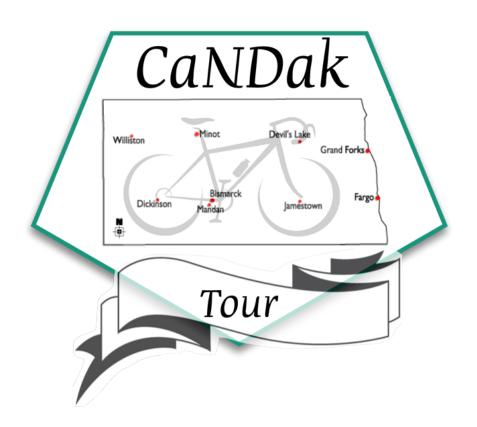
# Missouri River Tour August 6<sup>th</sup>-13<sup>th</sup>, 2022 TRIP SHEETS



Welcome to

CaNDak

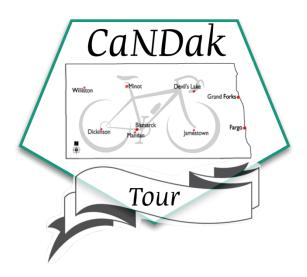
Cycling Around North Dakota

#### **Greetings CaNDak Cyclists!**

Welcome to CaNDAK 2022- we are thrilled to have you joining us on our fifth tour! Our group is excited to be offering the experience that many of you cherish and look forward to all year long. The scenery and uniqueness of North Dakota are truly one of a kind and this tour will give you the opportunity to see the beauty of North Dakota first hand on two wheels. North Dakota's small- town hospitality has made a lasting impression for many tourists and we hope you get that experience as well!

Our group consists of high school wrestling teams from around the area. Minot High School, Velva High School, and Bishop Ryan High School has come together to offer this amazing event in hopes to offer a great ride and to help fund their teams for the upcoming season. We have been working tirelessly with host community members in the Southern portion of North Dakota. The mighty Missouri is our focus this year as we get to see it on few legs of this tour. We have been working with the area communities and have put together what we hope will be an experience that you will seek out again and again.

Enjoy yourselves as we deliver what North Dakota has to offer!

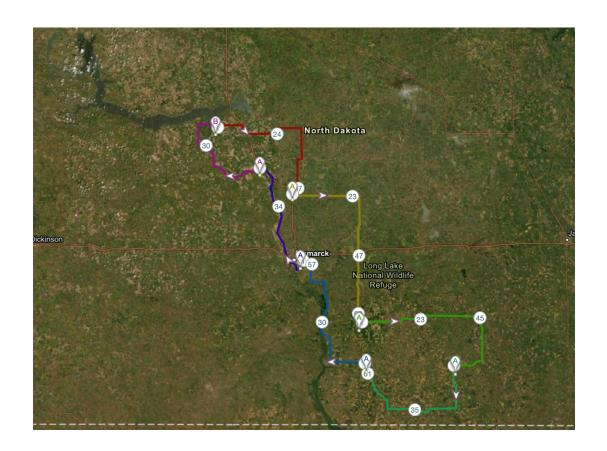


### WELCOME TO CaNDak!! CaNDAK TOUR 2022 ITINERARY

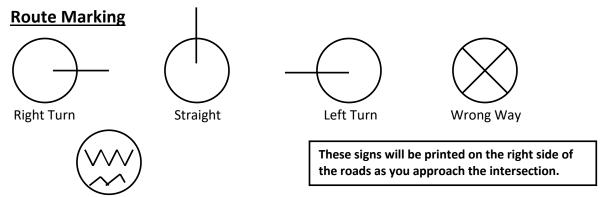
#### "Missouri River Tour"

August 6<sup>th</sup>- 13<sup>th</sup>, 2021

DATE	LOCATION	MILES
Saturday, August 6	Riverdale	
Sunday, August 7	Riverdale to Wilton	60 miles
Monday, August 8	Wilton to Hazelton	72 miles
Tuesday, August 9	Hazelton to Wishek	72 miles
Wednesday, August 10	Wishek to Linton	68 miles
Thursday, August 11	Linton to Buckstop Junction (Bismarck)	63 miles
Friday, August 12	Buckstop Junction to Washburn	52 miles
Saturday, August 13	Wasburn to Riverdale	63 miles
		432 miles



#### **GENERAL INFORMATION**



Rough Crossing Ahead (Railroads, rumble strips). Go very slowly.

Emergency Number: 1-800-472-2121 or 911

#### **Baggage Loading and Hauling**

5:00 am to 8:00 am – **Baggage Truck will leave at 8:00 am sharp.** 

#### **SAG Wagons**

Thumbs down signal if you want help: water, first aid, energy snacks, etc.

Transportation to next rest stop or overnight stop.

If the riders spread out too far within the day's route, CANDAK Officials have the discretion to mandate that riders sag to the next rest stop or to a safe stopping point closer to the rider group. This is due to safety concerns of CANDAK Officials having to sag many miles along each day's route in order to ensure full patrol for the entire rider group.

#### **CaNDak Wristband**

Wristbands must be worn at all times during the ride.

Wristbands will be used to identify pre-paid meal plan purchasers.

Red: No Meal Plan, Green: Full Meal Plan, Blue: Supper Only Plan, Yellow: Breakfast Only Plan

#### **MEALS**

Must have a meal plan wristband. Individual meals may be sold at the discretion of the host community if they have an adequate amount of food left, but will not be sold or served until after 7:00pm/7:00am. This is not guaranteed.

Minor Waiver- Waiver must be carried at all times by cyclists under 18.

#### **Information Van**

Weather information, trip sheets, emergency numbers, lost and found, etc. can be found in the information van. If you have any questions, please visit the info van.

#### **Staff Vehicles**

CANDAK Staff Vehicles are all marked with signage on the sides.

**CaNDak Day Riders/Late registrations-** Available at the Information Van.

#### WEAR YOUR HELMET!!! Riding permitted only during daylight hours.

#### **HOW TO RIDE CanDak SAFELY**

- 1. OBEY TRAFFIC LAWS: In North Dakota, bicyclists enjoy the same rights as motorists. In accepting those rights, bicyclists also assume the responsibilities for riding in a safe and legal manner by:

  \*\*\*\*Stopping completely at stop signs, obeying yield signs, not crossing yellow lines in your lane, riding to the right, signaling for turns, not cutting corners, and riding in a respectful manner.
- 2. STOP OFF THE ROAD SURFACE: When stopping along the CaNDak route please signal to let those behind know your intentions. Stop at the right edge of the roadway and immediately move to the shoulder. Stay clear of the roadway. Stopping is especially dangerous at the crest of a hill or on a curve.
- 3. BE CONSIDERATE: The bicycling skills of those participating in CaNDak cover the full range of the spectrum. Each rider must look out for everyone else, as well as themselves. These tips will help:

  \*\*\*\*Don't weave. Make sure no bicyclists or motor vehicles are immediately behind you when you stop. Signal turns and stops. Sound off when passing. Use phrases such as "On your left," "On your right," or "Coming through the middle." Ride to the right, leaving room to pass on your left. Keep your bicycle in good condition. Turn left from the center of the roadway. Park completely off the roadway. Be courteous to passing vehicles and other bicyclists. Instead of riding several abreast, go single file and let those behind you pass. Use a rear view mirror.
- **4. WEAR A HELMET**: It is estimated that 85% of bicycling accidents result in injury to face or head. Wear a good protective helmet!
- 5. CROSS RAILROAD TRACKS AT RIGHT ANGLES.
- **6. BEWARE OF LOOSE GRAVEL:** Especially at intersections, on curves and going down hills.
- **7. DON'T DRAFT:** Drafting in crowds is dangerous. There is no place for it on CaNDak. Drafting vehicles is also dangerous and will not be tolerated.
- **8. DON'T RIDE AT NIGHT:** North Dakota offers 16 hours of daylight; riders will not be allowed to ride before sunrise or after dark.
- **9. BE IN CONDITION:** You should be in good shape and be capable of riding the distances each day before you come on the ride.
- **10. PACE YOURSELF:** CaNDak is not a race; it is a touring bicycle ride in the state of N.D. All riders do not travel at the same speed, so don't try to keep up with someone who rides too fast for you. Riding too fast or in too high a gear is tough on your knees, heart and lungs.
- **11. EAT AND DRINK FREQUENTLY:** Rather than loading up once in the middle of the day, stop frequently for fluid and food and also carry water with you.
- **12. COOPERATE WITH CaNDak OFFICIALS:** State Troopers, Deputy Sheriffs, and other law enforcement personnel will be patrolling the route. Obey their signals. Please stay on the marked route. (Services are not available to you if you are off the route.)
- **13. CONTROL YOUR SPEED WHEN GOING DOWN HILLS:** Don't ride your brakes and be very careful on down hill curves.

**14. REMOVE BIKING GLOVES AND WASH HANDS AS OFTEN AS POSSIBLE BEFORE EATING:** Remove biking gloves when using toilet facilities.

#### **CAMPGROUND ETIQUETTE**



Everywhere we CaNDakers go, we want to be welcomed guests, so please treat our hosts with courtesy and respect.

- 1. **DO NOT LITTER**. Pick up your own trash in the campground and along the route.
- 2. **RESPECT THE PROPERTY OF OTHERS**. Leave the campground in better condition than you found it. If the meal is inside, please respect that property by taking off your cleats before walking onto the floor.
- 3. **KEEP THE CAMPGROUND QUIET**. Most riders want to get a good night's rest. Quiet hours will begin at 9:30 PM. When you get up in the mornings, please be quiet and respect that others might still be sleeping.
- 4. **CAMP ONLY WHERE DIRECTED.** Local communities go through a great deal of work to set up the campground. Please be respectful.

5

#### **ENJOY Candak AND ENJOY NORTH DAKOTA!!**

We hope you make great friends and memories to last a lifetime on CaNDak.

#### **PRE-RIDE DAY**

#### SATURDAY, AUGUST 6th, 2022 The Knights Hotel and Restuarant Registration starts at 4 p.m.

\_\_\_\_\_

#### -CAMPING-

Tent Camping is available behind the Knights hotel.

#### -SHOWERS-

**No Showers** 

#### -BREAKFAST MEAL-

5:00-7:00 a.m. at the Park

#### -SUPPER MEAL-

5:00-8:00pm at the Knights Burger Bar, Salads, drink

Breakfast casserole, potatoes, OJ, Coffee, Milk

#### -ENTERTAINMENT-

Pre-Ride Information Meeting

8:00pm

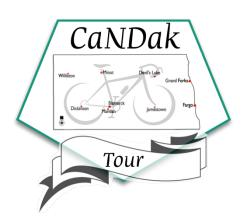
By the Luggage trialer

We recommend all riders & support vehicles attend this meeting. Very Important!!

New riders REQUIRED to attend.

**SEVERE WEATHER SHELTER**—The Knights hotel **ATM**—Knights bar and Restaurant

### This blank page is left for you to start making memories & meeting friends!



#### <u>DAY 1</u> SUNDAY, AUGUST 8th, 2021 Riverdale to Wilton 60 MILES

\_\_\_\_\_

#### -REST STOPS-- (Check map)-

MILES		
13	Riverdale to Underwood	Full Service C-Store
17	Underwood to Rest Stop	Water and Toilet (Porta)
18	Rest Stop to Rest Stop	Water and Toilet (Porta)
12	Rest Stop to Wilton	FINAL DESTINATION

#### -POINTS OF INTEREST-

#### -CAMPING-

Camping will be in the Mission Evangical Church

-SUPPER MEAL-5:00-8:00pm at the Church TBA -SHOWERS-

The Shower Shack

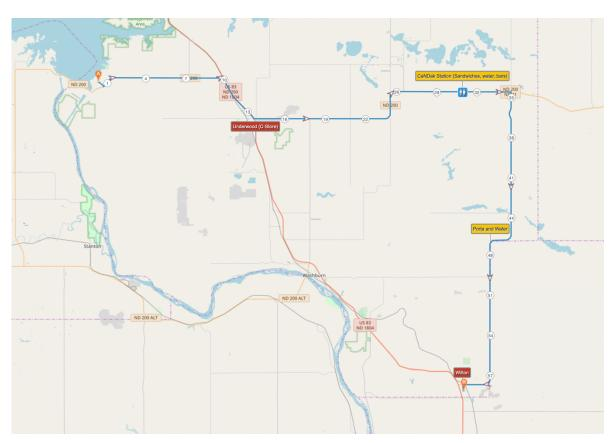
-BREAKFAST MEAL-5:00-7:00am at the Church TBA

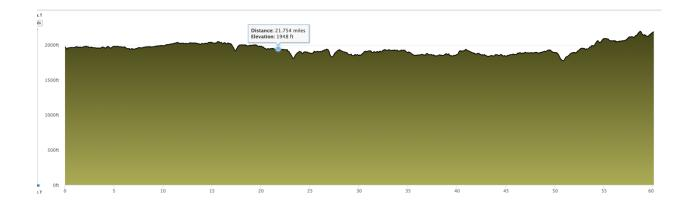
INTERNET ACCESS – None LAUNDROMAT — None ATM — C-Store

**SEVERE WEATHER LOCATION**— Mission Evangical Church



#### <u>DAY 1</u> SUNDAY, AUGUST 7th, 2022 Riverdale to Wilton 60 MILES





#### <u>DAY 2</u> MONDAY, AUGUST 8th, 2022 Wilton to Hazelton 70 MILES

\_\_\_\_\_\_

#### -REST STOPS-- (Check map)-

MILES—		
14	Wilton to Rest Stop	Water and Porta
11	Rest Stop to Wing	C-Store/ Cafe
20	Wing to Sterling	C-Store
10	Sterling to Rest Stop	Water and Porta
12	Rest Stop to Hazelton	Final Destination

#### -POINTS OF INTEREST-

#### -CAMPING-

Camping at the Hazelton High School

#### -SUPPER MEAL-

5:00-8:00pm at Coffee Shop Pulled Pork, Beans, Salad, Fruit, Veggies, water/coffee/drink

#### -SHOWERS-

**Shower Shack** 

#### -BREAKFAST MEAL-

5:00-7:00am at Coffee Shop Pancakes, Scrambled Eggs, sausage, fruit, coffee, juice, milk

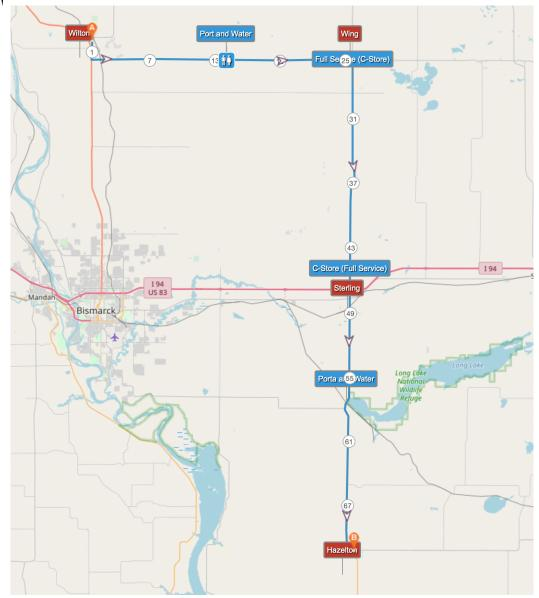
**ENTERTAINMENT-** Singer will be singing from 8-9 and ND wine offered.

INTERNET ACCESS— None ATM— Corner Stone C-Store

**SEVERE WEATHER LOCATION**— Hazelton Public School

# N

# DAY 2 MONDAY, AUGUST 8th, 2022 Wilton to Hazelton 72 MILES





## DAY 3 TUESDAY, AUGUST 9th, 2022 Hazelton to Wishek 72 MILES

\_\_\_\_\_

#### -REST STOPS-- (Check map)-

MILES		
15	Hazelton to Rest Stop	Porta and Water
11	Rest Stop to Napoleon	C-Store/ 2 Café's
20	Napoleon to Rest Stop	Sandwiches, water, bars
18	Rest Stop to Lehr	Porta and Water
10	Lehr to Wishek	Final Destination

#### -POINTS OF INTEREST-

#### -CAMPING-

Camping at the Wishek City Park

-SUPPER MEAL-5:00-8:00pm at Wishek Park Knephla and Ham

#### -BREAKFAST MEAL-

-SHOWERS-Shower Shack

5:00-7:00am At Wishek Park Breakfast Burritos

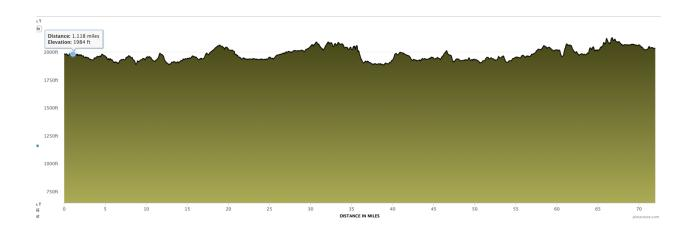
INTERNET ACCESS—None
LAUNDROMAT— Main Street
ATM— various locations on Main Street

**SEVERE WEATHER LOCATION**— Wishek Fire Hall



# DAY 3 TUESDAY, AUGUST 9th, 2022 Hazelton to Wishek 72 MILES





#### DAY 4

### WEDNESDAY, AUGUST 10th, 2022 Wishek to Linton 65 MILES

-----

#### -REST STOPS-- (Check map)-

N	11	ΙF	S
ıv			J

11	Wishek to Rest Stop	Porta and Water
22	Rest Stop to Rest Stop	Porta and Water

11 Rest Stop to Hague Thirst Quencher Bar Food for riders (Pulled pork

and chips \$5)

14Hague to StrasburgC-Store, Cafe's11Strasburg to LintonFinal Destination

#### -CAMPING-

Tent camping is at the football Field

#### -SHOWERS-

**Showers Shack** 

#### -SUPPER MEAL-

**5:00-8:00pm at Linton High School** Spaghetti, Garlic Bread, etc.

#### -BREAKFAST MEAL-

**5:00-7:00am at Linton High School**Pancakes, scrambled eggs,
sausage, fruit, drinks.

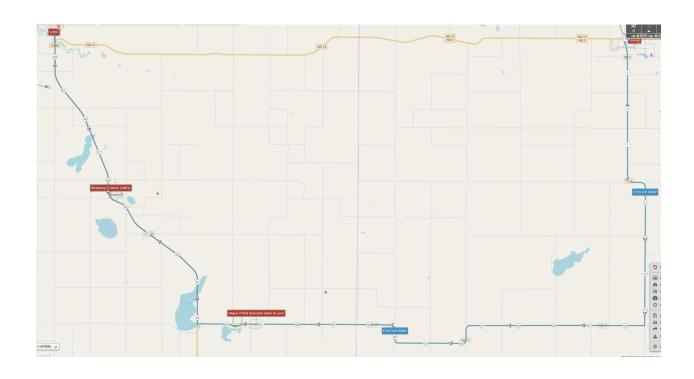
#### LAWRENCE WELK'S HOME TOURS START AT 12 NOON at the Blue Room in Strasburg!!!! 622 Main Street

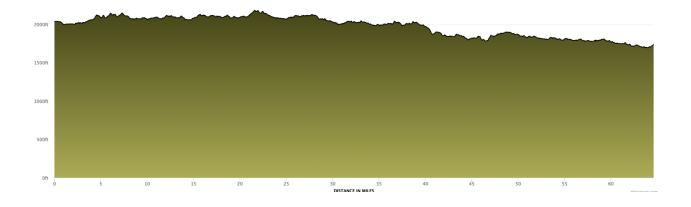
**ATM**— Main Street

**SEVERE WEATHER LOCATION**— Linton High School



# DAY 4 WEDNESDAY, AUGUST 10th, 2022 Wishek To Linton 65 MILES





### <u>DAY 5</u> THURSDAY, AUGUST 11th, 2022 Linton to Buckstop Junction (Bismarck) 63 MILES

\_\_\_\_\_\_

#### -REST STOPS-- (Check map)-

IVIILES		
14	Linton to Rest Stop	Porta and Water
19	Rest Stop to CaNDak Food Station	Sandwiches, water, Bars
13	Food Station to Rest Stop	Porta and Water
16	Rest Stop to Buckstop Junction	Final Destination

#### -POINTS OF INTEREST-

#### -CAMPING-

Tent camping is available at Buckstop

Junction

#### -SUPPER MEAL-

5:00-8:00pm at Campground Philly Sandwiches, Marinated veggie salad, macaronie salad, coleslaw, dessert, drinks.

#### -SHOWERS-

**Shower Shack** 

-BREAKFAST MEAL-

5:00-8:00am at Campground Frenchtown bake

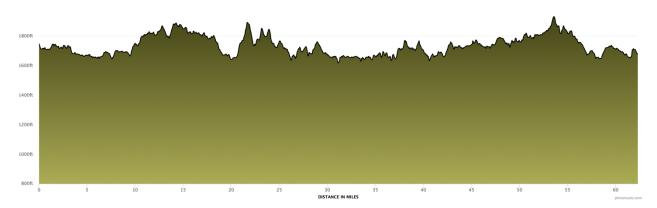
**INTERNET ACCESS**— None **ATM**— Several Downtown

**SEVERE WEATHER LOCATION**—Buckstop Junction Building



# <u>DAY 5</u> THURSDAY, AUGUST 11th, 2022 Linton to Buckstop Junction (Bismarck) 63 MILES





### <u>DAY 6</u> FRIDAY, AUGUST 12th, 2022 Bismarck to Washburn 52 MILES

\_\_\_\_\_

#### -REST STOPS-- (Check map)-

MILES		
14	<b>Buckstop Junction to Rest Station</b>	Vault and Water
18	Rest Stop to CaNdak Station	Sandwiches, water, bars
11	CaNdak Stat to Rest Stop	Water and Porta
11	Rest Stop to Washburn	Final Destination

#### -POINTS OF INTEREST-

#### -CAMPING-

Tent camping at Riverboat Park

#### -SUPPER MEAL-

5:00-8:00pm at the Park TBA

#### -SHOWERS-

The Shower Shack

#### -BREAKFAST MEAL-

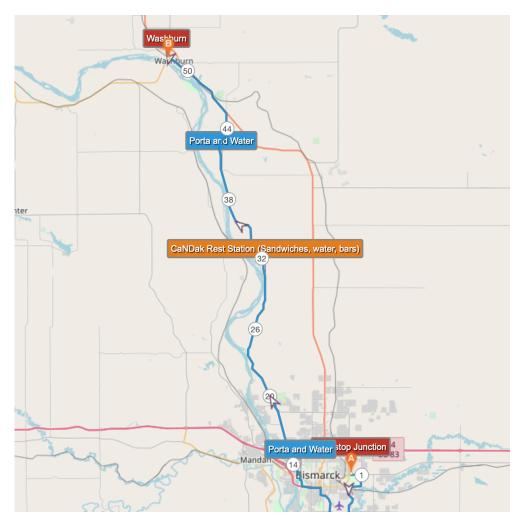
**5:00-7:00am at the Park**Breakfast Burritos, fruit, coffee, juice

INTERNET ACCESS—None LAUNDROMAT—Main Street ATM— Gas Station

**SEVERE WEATHER LOCATION**— Washburn Fire Hall

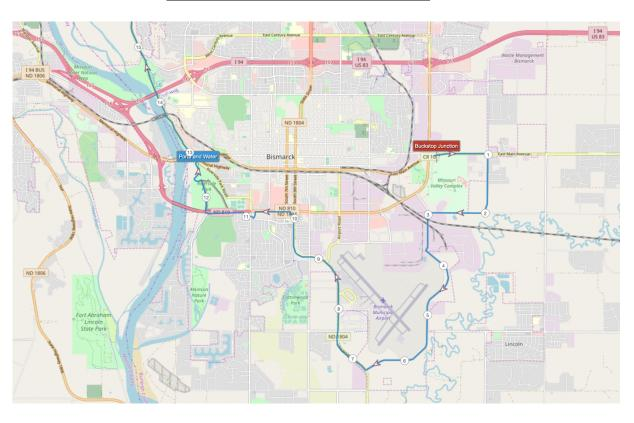


#### <u>DAY 6</u> FRIDAY, AUGUST 11th, 2022 Bismarck to Washburn 52 MILES





#### **Cutout of Bismarck Route**



#### <u>DAY 7</u> SATURDAY, AUGUST 13th, 2022 Washburn to Riverdale 47 MILES

\_\_\_\_\_

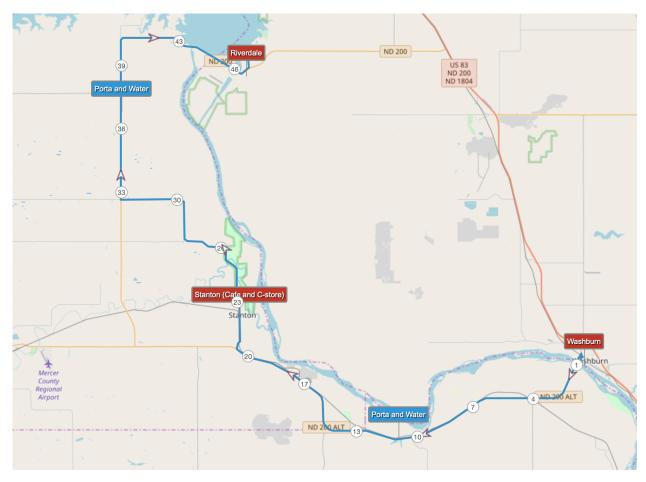
#### -REST STOPS-- (Check map)-

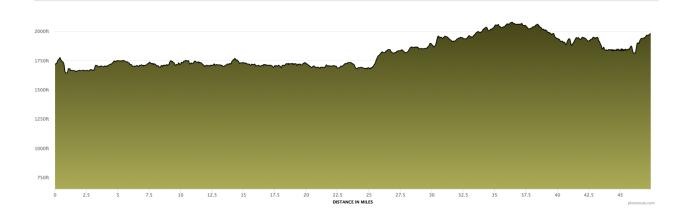
MILES—		
11	Washburn to Rest Stop	Water & Toilet
12	Rest Stop to Stanton	Food, Water, Toilet
15	Stanton to Rest Stop	Water and Toilet
10	Rest Stop to Riverdale	Final Destination

**Showers – Shower Shack** 



#### <u>DAY 7</u> SATURDAY, AUGUST 13th, 2022 Washburn to Riverdale 47 MILES









#### **REMEMBER TO VOTE!**

During the tour, please keep in mind the following questions:

- 1. BEST OVERNIGHT HOST COMMUNITY
- 2. FAVORITE SUPPER MEAL
- 3. FAVORITE BREAKFAST MEAL

The 2022 CaNDak Ballots will be available at the End of Ride Celebration near the luggage truck. A Ballot box will also be available here to turn in your ballot. Otherwise, you can take the survey found on the website.