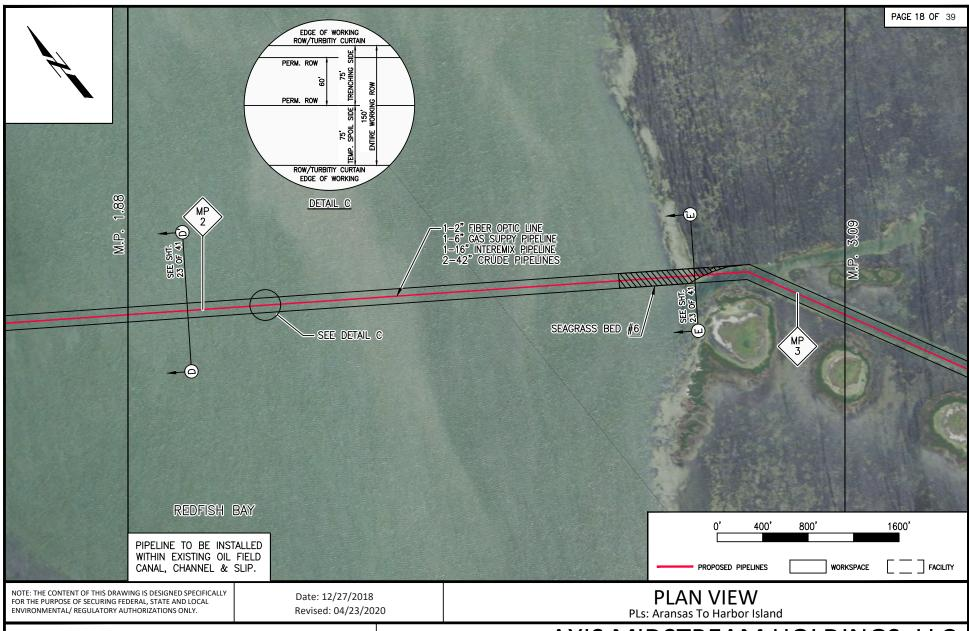




AXIS MIDSTREAM HOLDINGS, LLC

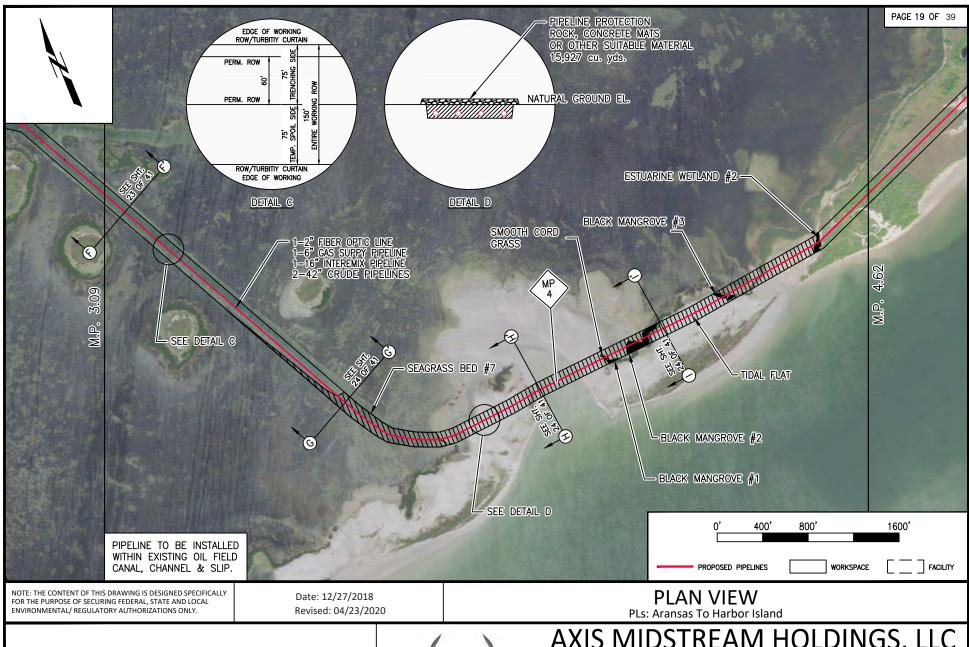
Proposed Pipelines & Facilities
MIDWAY to HARBOR ISLAND PROJECT





AXIS MIDSTREAM HOLDINGS, LLC

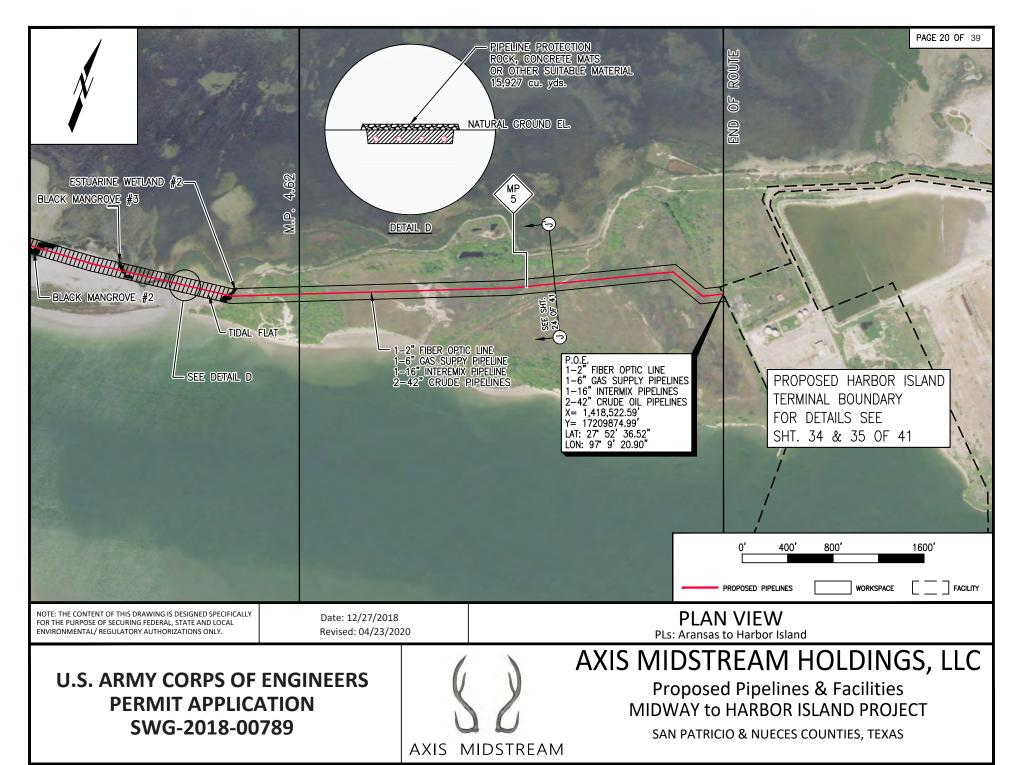
Proposed Pipelines & Facilities
MIDWAY to HARBOR ISLAND PROJECT

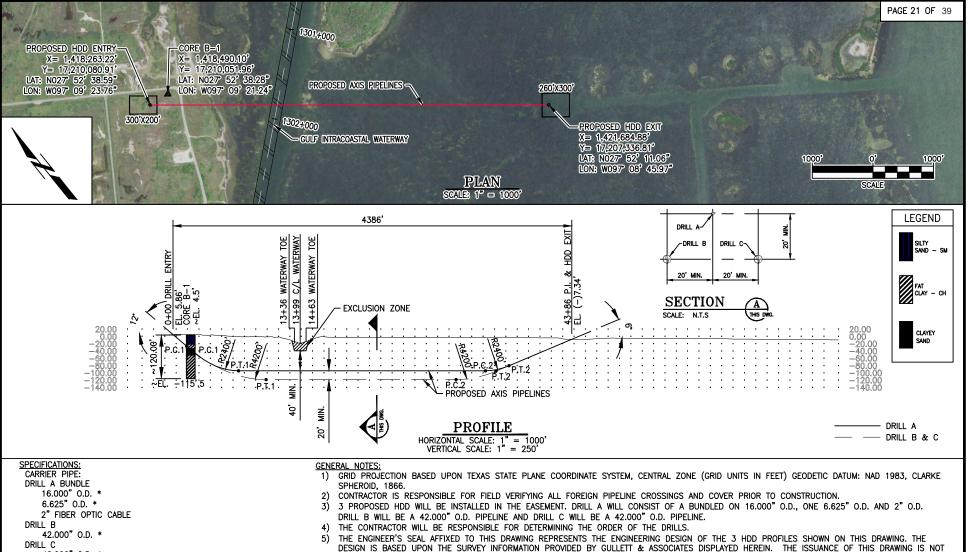




AXIS MIDSTREAM HOLDINGS, LLC

Proposed Pipelines & Facilities MIDWAY to HARBOR ISLAND PROJECT





42.000" O.D. *

* PIPE WALL THICKNESS AND COATING TO BE DETERMINED.

DESIGN IS BASED UPON THE SURVEY INFORMATION PROVIDED BY GULLETT & ASSOCIATES DISPLAYED HEREIN. THE ISSUANCE OF THIS DRAWING IS NOT INTENDED AS A SURVEYING DOCUMENT AND SHOULD NOT BE USED FOR ESTABLISHMENT OR RECORD OF BOUNDARY, EASEMENTS OR ANY OTHER SURVEYING PURPOSE.

NOTE: THE CONTENT OF THIS DRAWING IS DESIGNED SPECIFICALLY FOR THE PURPOSE OF SECURING FEDERAL, STATE AND LOCAL ENVIRONMENTAL/ REGULATORY AUTHORIZATIONS ONLY.

Date: 12/27/2018 Revised: 04/23/2020

PLAN PROFILE

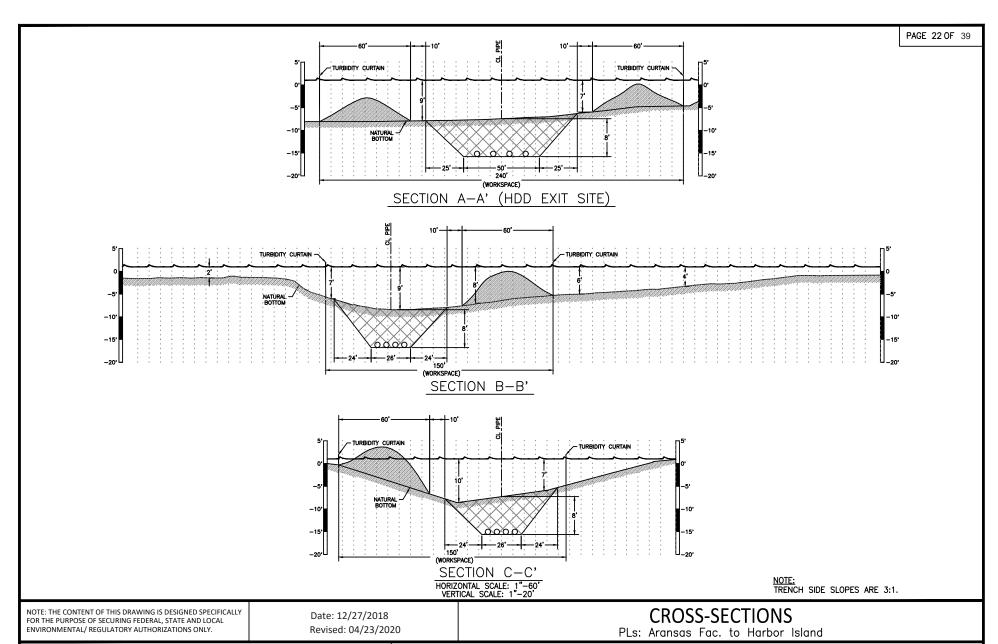
PLs: GIWW HDD

U.S. ARMY CORPS OF ENGINEERS PERMIT APPLICATION SWG-2018-00789



AXIS MIDSTREAM HOLDINGS, LLC

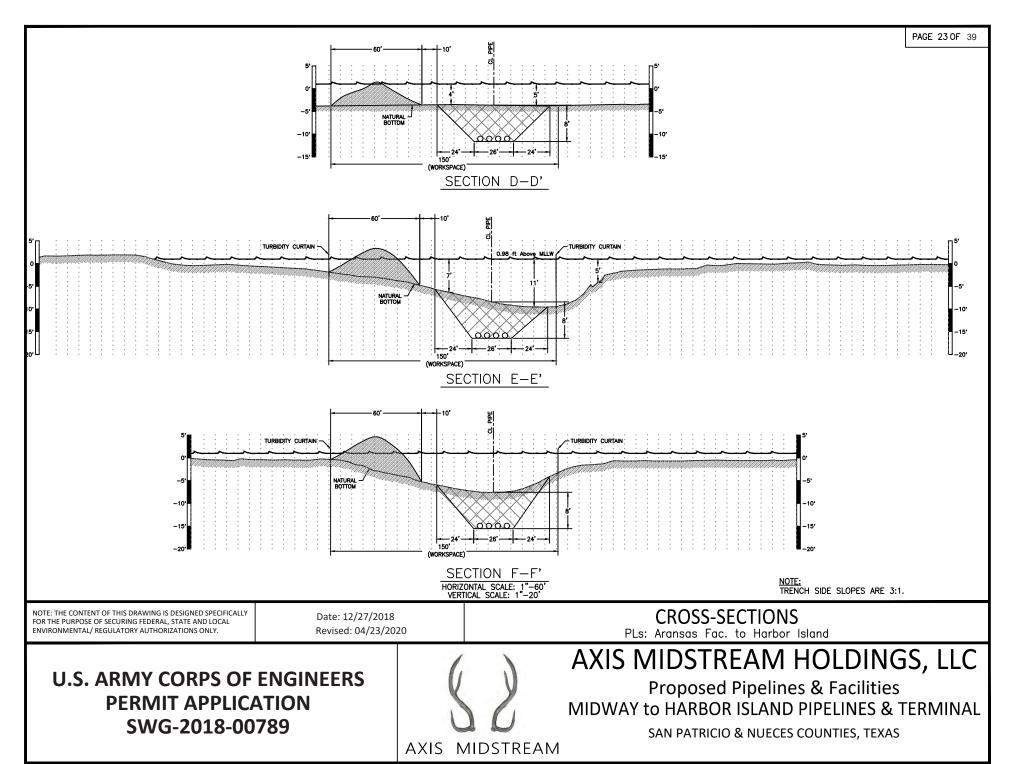
Proposed Pipelines & Facilities MIDWAY to HARBOR ISLAND PIPELINES & TERMINAL

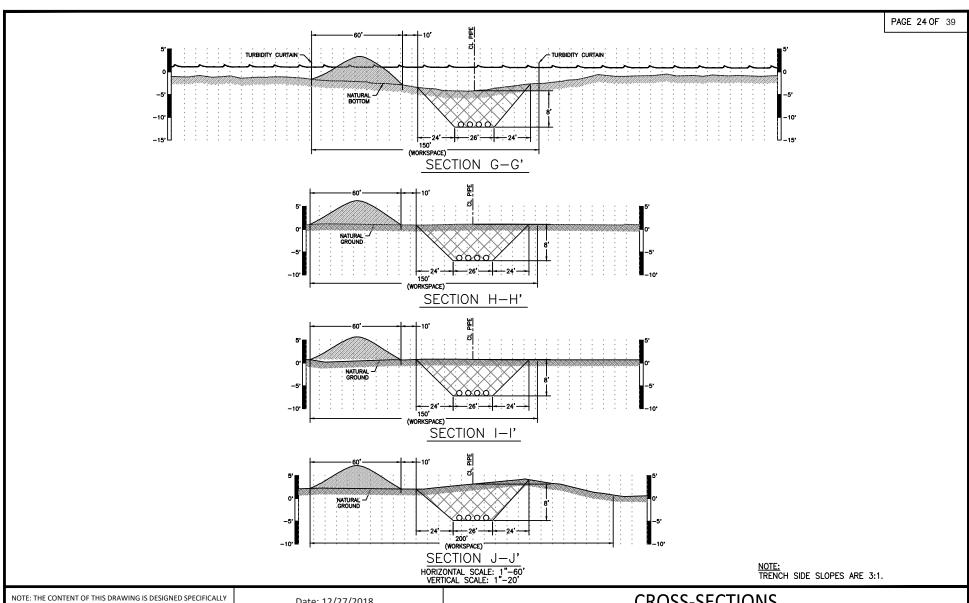




AXIS MIDSTREAM HOLDINGS, LLC

Proposed Pipelines & Facilities
MIDWAY to HARBOR ISLAND PIPELINES & TERMINAL





FOR THE PURPOSE OF SECURING FEDERAL, STATE AND LOCAL ENVIRONMENTAL/ REGULATORY AUTHORIZATIONS ONLY.

Date: 12/27/2018 Revised: 04/23/2020

CROSS-SECTIONS

PLs: Aransas Fac. to Harbor Island

U.S. ARMY CORPS OF ENGINEERS PERMIT APPLICATION SWG-2018-00789



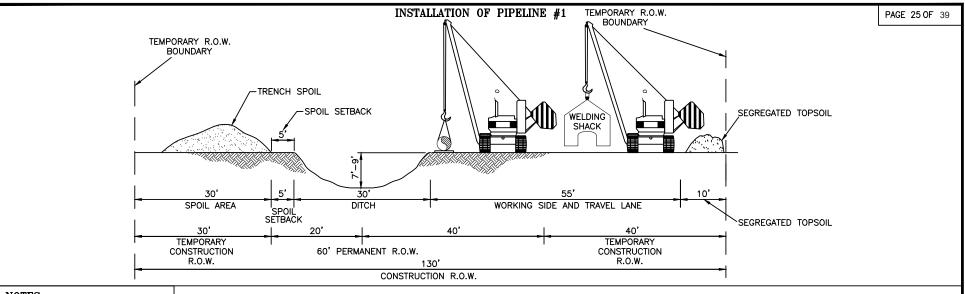
AXIS MIDSTREAM

MIDWAY to HARBOR ISLAND PIPELINES & TERMINAL

SAN PATRICIO & NUECES COUNTIES, TEXAS

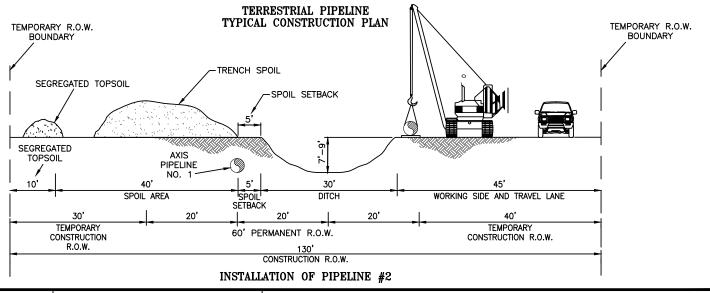
AXIS MIDSTREAM HOLDINGS, LLC

Proposed Pipelines & Facilities



NOTES:

- 1. ALTHOUGH THE DIMENSIONS SHOWN ARE TYPICAL, SOME VARIATIONS MAY EXIST DUE TO SITE SPECIFIC CONDITIONS. UNLESS OTHERWISE INDICATED ON THE ALIGNMENT SHEETS, THE MAXIMUM WIDTH OF THE CONSTRUCTION RIGHT—OF—WAY SHALL BE AS SHOWN IN THE TABLE FOR THE APPROPRIATE PIPE DIAMETER.
- 2. TOPSOIL AND SUBSOIL SHALL BE SEGREGATED WITHIN WETLAND, RESIDENTIAL, AGRICULTURAL, PASTURES, HAYFIELDS AND OTHER AREAS AT LANDOWNER'S OR LAND MANAGING AGENCY'S REQUEST.
- 3. 6" PIPELINE (NOT SHOWN) WILL BE PLACED IN DITCH WITH 1 FT WALL TO WALL SEPARATION WITH EITHER 36" PIPELINE #1 OR #2 DEPENDING ON CONTRACTOR SEQUENCE PREFERENCE AT TIME OF INSTALLATION.



NOTE: THE CONTENT OF THIS DRAWING IS DESIGNED SPECIFICALLY FOR THE PURPOSE OF SECURING FEDERAL, STATE AND LOCAL ENVIRONMENTAL/ REGULATORY AUTHORIZATIONS ONLY.

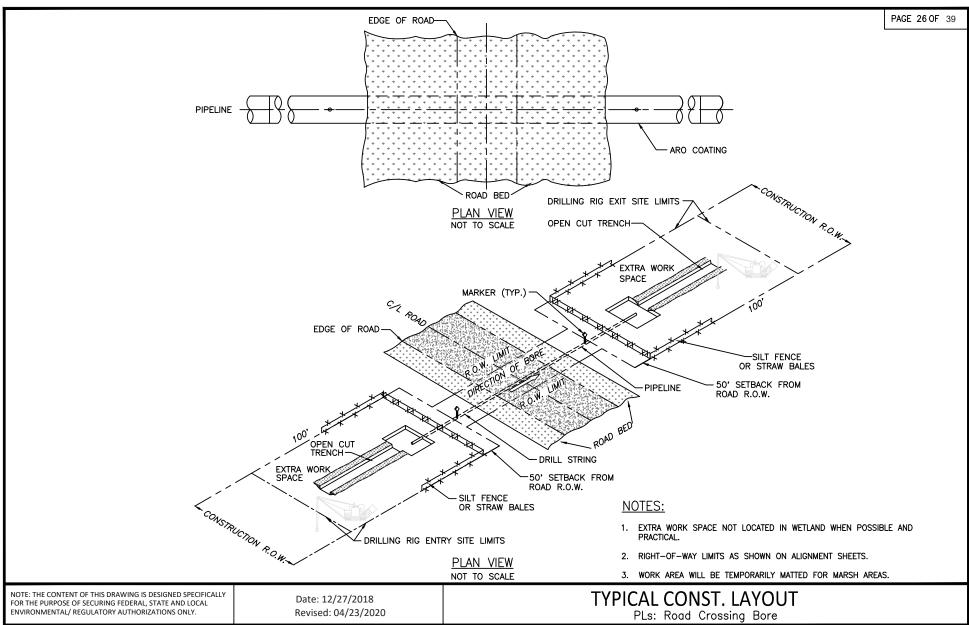
Date: 12/27/2018 Revised: 04/23/2020 TYPICAL CROSS-SECTION
PLs: Midway T.F. to Aransas Fac.

AXIS MIDSTREAM HOLDINGS, LLC

U.S. ARMY CORPS OF ENGINEERS PERMIT APPLICATION SWG-2018-00789



Proposed Pipelines & Facilities
MIDWAY to HARBOR ISLAND PIPELINES & TERMINAL

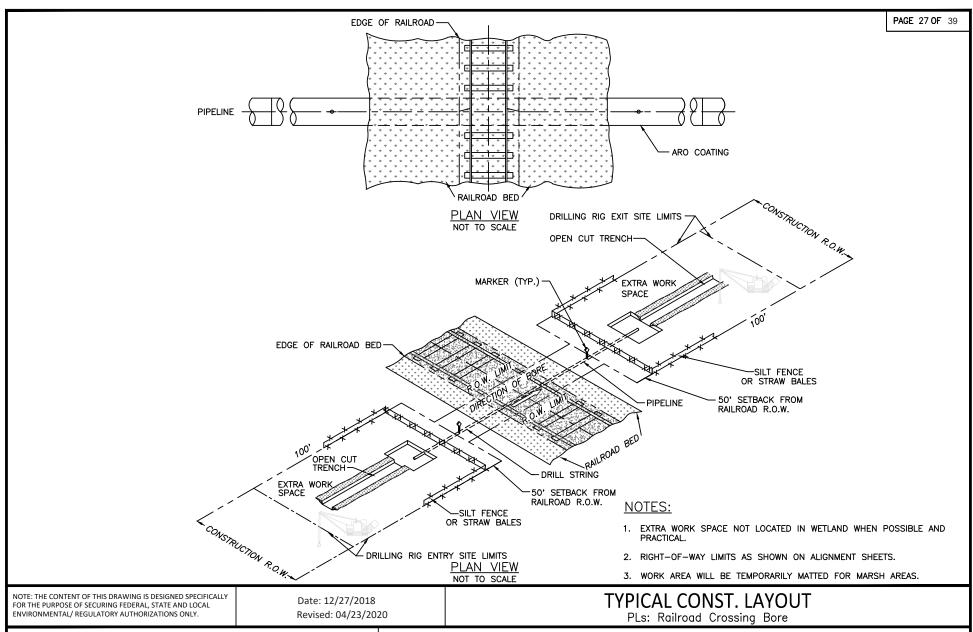




AXIS MIDSTREAM

AXIS MIDSTREAM HOLDINGS, LLC

Proposed Pipelines & Facilities MIDWAY to HARBOR ISLAND PIPELINES & TERMINAL

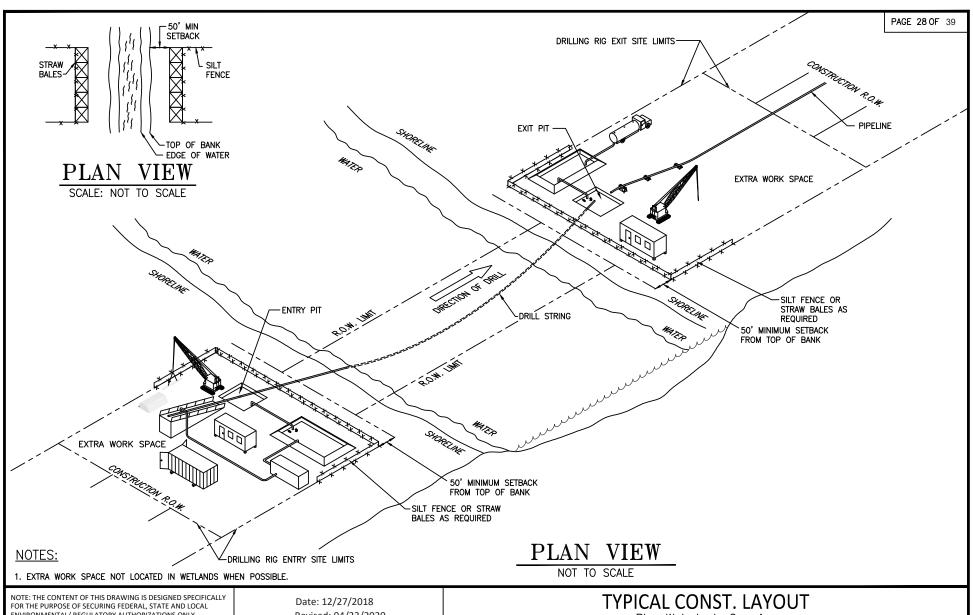




AXIS MIDSTREAM

AXIS MIDSTREAM HOLDINGS, LLC

Proposed Pipelines & Facilities
MIDWAY to HARBOR ISLAND PIPELINES & TERMINAL



ENVIRONMENTAL/ REGULATORY AUTHORIZATIONS ONLY

Revised: 04/23/2020

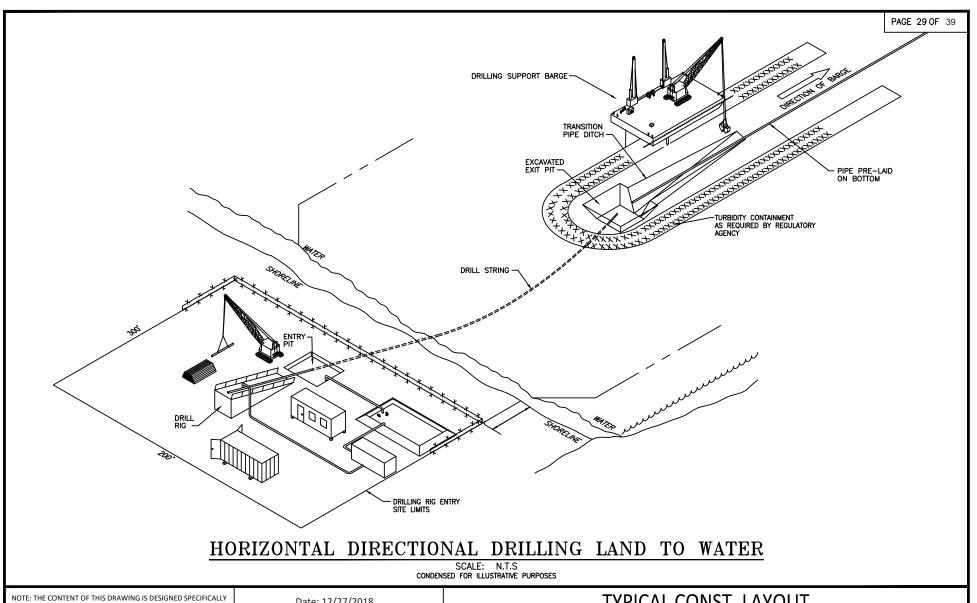
PLs: Waterbody Crossing

U.S. ARMY CORPS OF ENGINEERS PERMIT APPLICATION SWG-2018-00789



AXIS MIDSTREAM HOLDINGS, LLC

Proposed Pipelines & Facilities MIDWAY to HARBOR ISLAND PIPELINES & TERMINAL



FOR THE PURPOSE OF SECURING FEDERAL, STATE AND LOCAL ENVIRONMENTAL/ REGULATORY AUTHORIZATIONS ONLY.

Date: 12/27/2018 Revised: 04/23/2020 TYPICAL CONST. LAYOUT

PLs: Land to Water

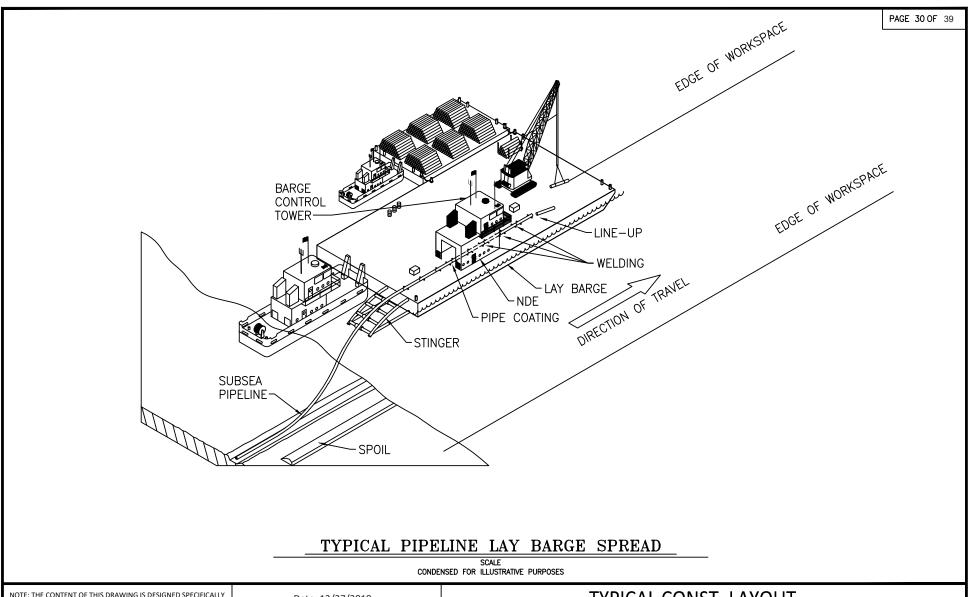
U.S. ARMY CORPS OF ENGINEERS PERMIT APPLICATION SWG-2018-00789



AXIS MIDSTREAM

AXIS MIDSTREAM HOLDINGS, LLC

Proposed Pipelines & Facilities MIDWAY to HARBOR ISLAND PIPELINES & TERMINAL



NOTE: THE CONTENT OF THIS DRAWING IS DESIGNED SPECIFICALLY FOR THE PURPOSE OF SECURING FEDERAL, STATE AND LOCAL ENVIRONMENTAL/ REGULATORY AUTHORIZATIONS ONLY.

Date: 12/27/2018 Revised: 04/23/2020 TYPICAL CONST. LAYOUT

PLs: Shallow Water Lay Barge

U.S. ARMY CORPS OF ENGINEERS PERMIT APPLICATION SWG-2018-00789



6

AXIS MIDSTREAM

AXIS MIDSTREAM HOLDINGS, LLC

Proposed Pipelines & Facilities
MIDWAY to HARBOR ISLAND PIPELINES & TERMINAL



FOR THE PURPOSE OF SECURING FEDERAL, STATE AND LOCAL ENVIRONMENTAL/ REGULATORY AUTHORIZATIONS ONLY.

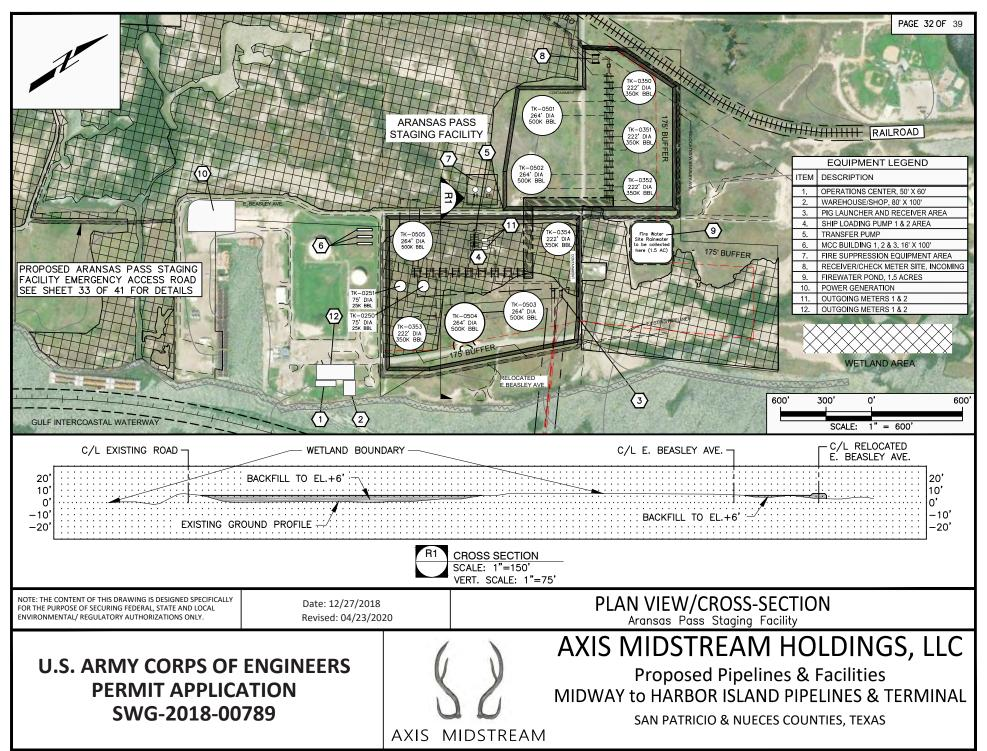
Date: 12/27/2018 Revised: 04/23/2020 PLAN VIEW Midway Tank Farm

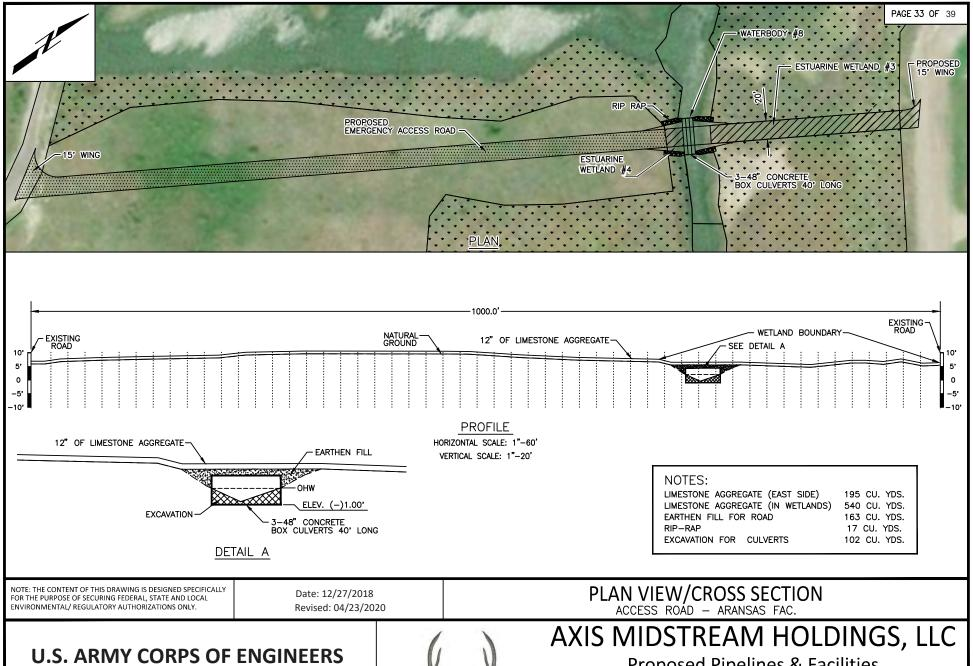
U.S. ARMY CORPS OF ENGINEERS PERMIT APPLICATION SWG-2018-00789



AXIS MIDSTREAM HOLDINGS, LLC

Proposed Pipelines & Facilities
MIDWAY to HARBOR ISLAND PIPELINES & TERMINAL

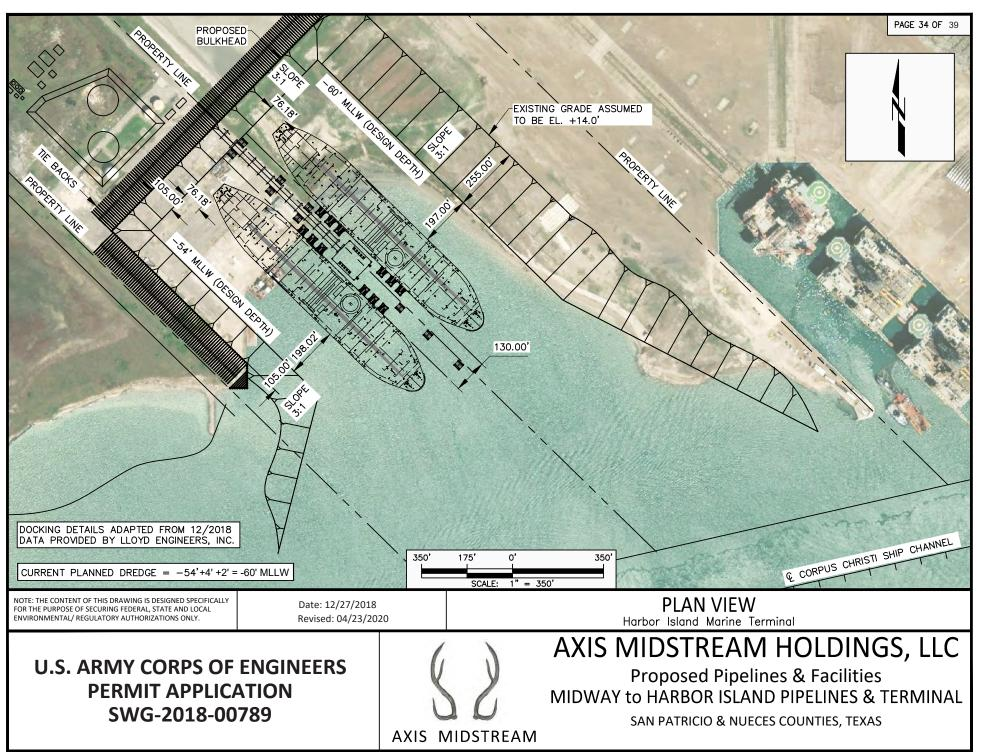


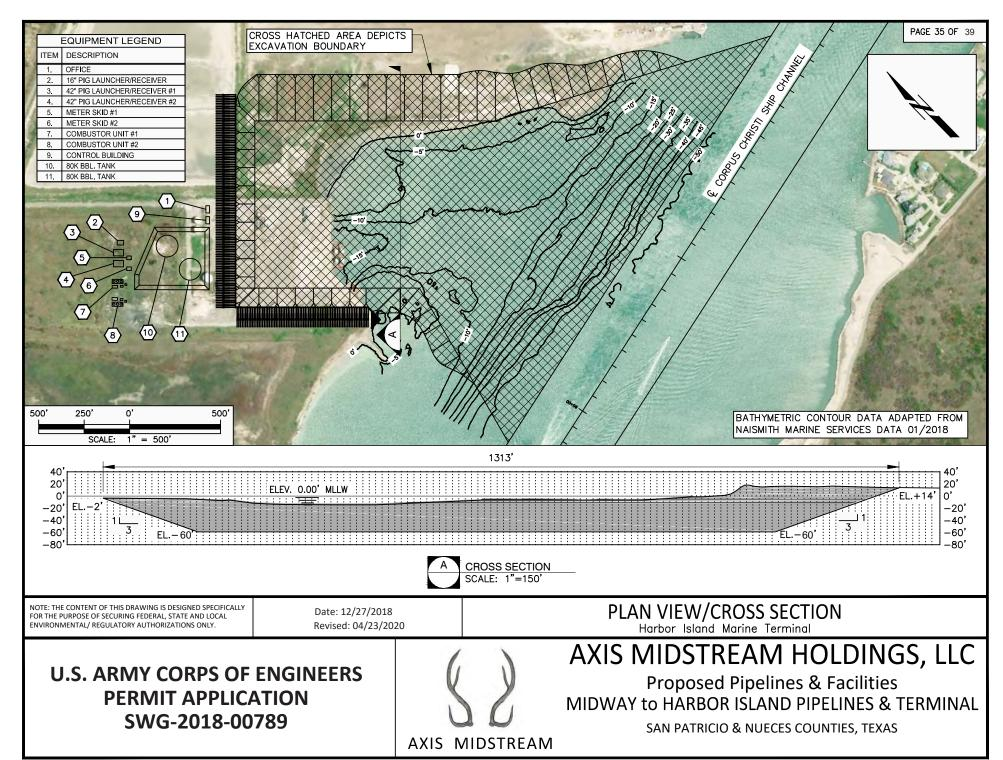


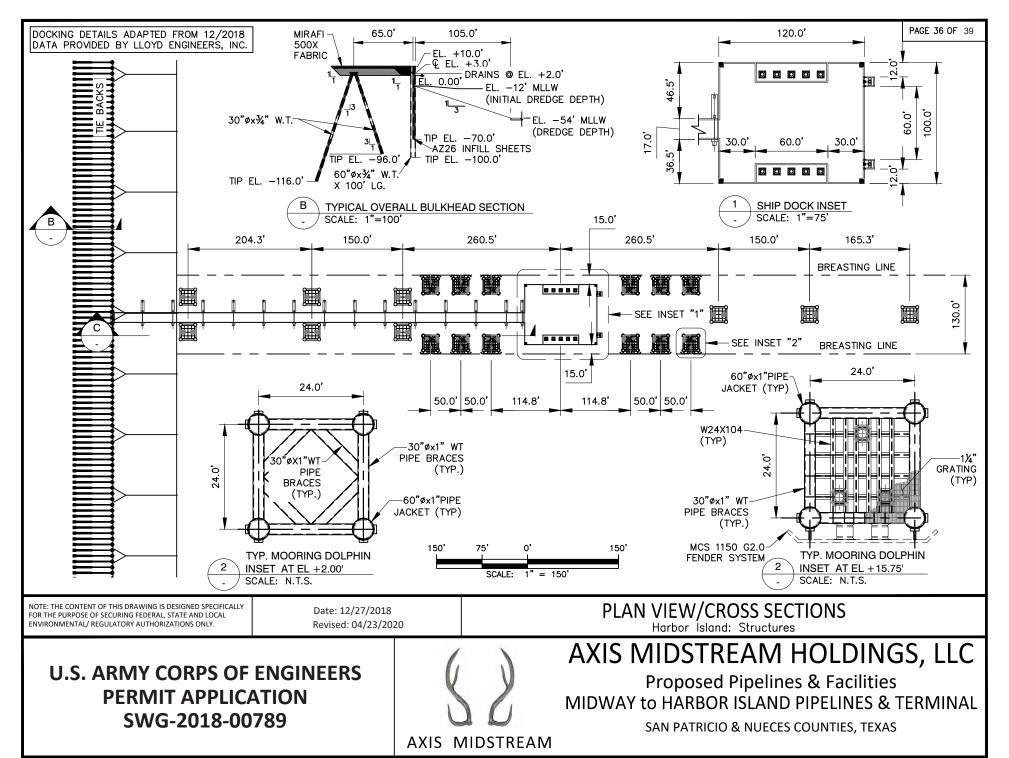
PERMIT APPLICATION SWG-2018-00789

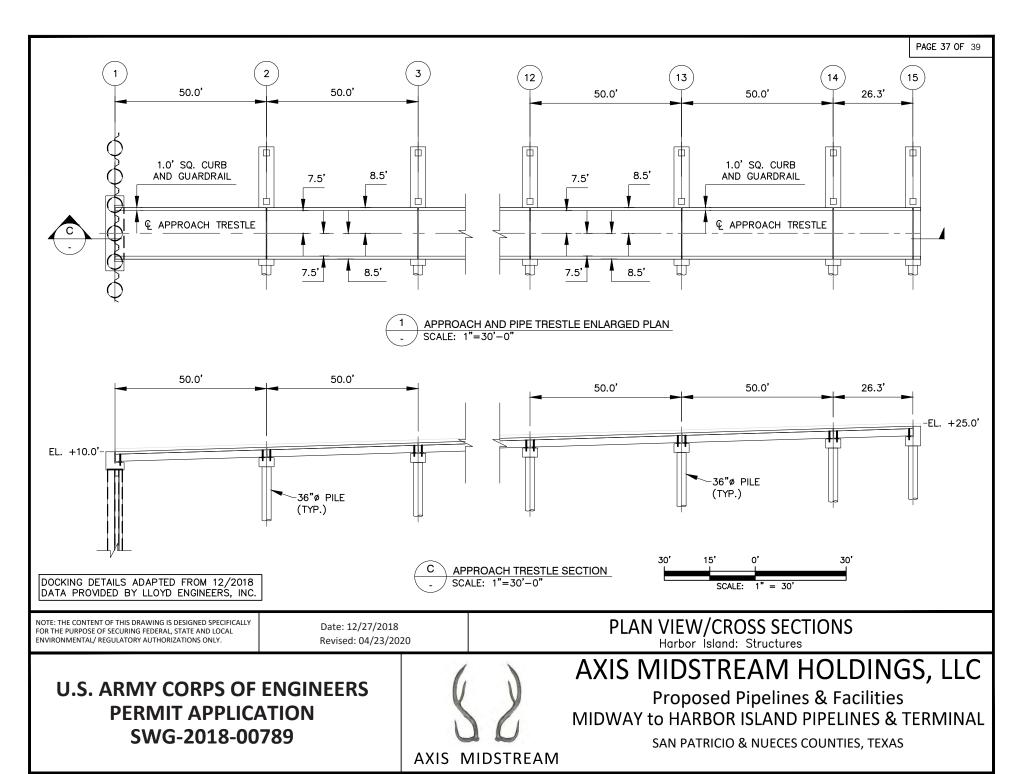


Proposed Pipelines & Facilities
MIDWAY to HARBOR ISLAND PIPELINES & TERMINAL









Proposed Temporary and Permanent Impacts to Waters of the U.S.				
Feature ID	Cowardin Classification	Temporary Impact Area (Ac)	Permanent Impact Area (Ac)	Associated Project Component
Black Mangrove #1	E2SS Wetland	0.00	0.03	Pipeline Installation (trenched) ¹
Black Mangrove #2	E2SS Wetland	0.00	0.34	Pipeline Installation (trenched) ¹
Black Mangrove #3	E2SS Wetland	0.00	0.08	Pipeline Installation (trenched) ¹
Estuarine Wetland #1	E2EM Wetland	0.00	0.23	Aransas Pass Staging Facility (filled) 2
Estuarine Wetland #2	E2EM Wetland	0.11	0.00	Pipeline Installation (trenched) ³
Estuarine Wetland #3	E2EM Wetland	0.00	0.09	Aransas Pass Staging Facility Emergency Access Road (filled) ²
Estuarine Wetland #4	E2EM Wetland	0.00	0.01	Aransas Pass Staging Facility Emergency Access Road (filled) ²
Seagrass Bed #1	E1AB Seagrass	0.00	1.45	Pipeline Installation (trench) ⁴
Seagrass Bed #2	E1AB Seagrass	0.00	0.02	Pipeline Installation (trench) 4
Seagrass Bed #3	E1AB Seagrass	0.00	0.04	Pipeline Installation (trench) 4
Seagrass Bed #4	E1AB Seagrass	0.00	0.11	Pipeline Installation (trench) ⁴
Seagrass Bed #5	E1AB Seagrass	0.00	0.32	Pipeline Installation (trench) 4
Seagrass Bed #6	E1AB Seagrass	0.00	2.31	Pipeline Installation (trench) 4
Seagrass Bed #7	E1AB Seagrass	0.00	3.59	Pipeline Installation (trench) 4
Smooth Cordgrass	E2EM Wetland	0.02	0.00	Pipeline Installation (trenched) ³
Tidal Flat	E2US Tidal Flat	10.64	0.00	Pipeline Installation (trenched) ³
Waterbody #1	Perennial Stream	0.00	0.00	Pipeline Installation (bored) ⁵
Waterbody #2	Drainage Ditch	0.08	0.00	Pipeline Installation (trenched) ³
Waterbody #3	Drainage Ditch	0.00	0.00	Pipeline Installation (bored) 5
Waterbody #4	Drainage Ditch	0.00	0.00	Pipeline Installation (bored) 5
Waterbody #5	Perennial Stream	0.24	0.00	Pipeline Installation (trenched) ³
Waterbody #6	PUB Pond	0.03	0.00	Pipeline Installation (trenched) ³
Waterbody #7	PUB Pond	0.15	0.00	Pipeline Installation (trenched) ³
Waterbody #8	Tidal Stream	0.00	0.02	Aransas Pass Staging Facility Emergency Access Road (filled) ²
Wetland #1A	PEM Wetland	5.54	0.00	Pipeline Installation (trenched) ³
Wetland #1B	PEM Wetland	2.03	0.00	Pipeline Installation (trenched) ³
Wetland #2	PEM Wetland	0.03	0.00	Pipeline Installation (trenched) ³
Wetland #3	PEM Wetland	0.05	0.00	Pipeline Installation (trenched) ³
Wetland #4	E2EM Wetland	0.10	0.00	Pipeline Installation (trenched) ³
Wetland #5	E2EM Wetland	5.77	0.00	Pipeline Installation (trenched) ³
Wetland #6	E2EM Wetland	0.00	0.92	Aransas Pass Staging Facility (filled) ²
Wetland #7	E2EM Wetland	0.00	0.07	Aransas Pass Staging Facility (filled) ²
Wetland #8	E2EM Wetland	0.00	0.20	Aransas Pass Staging Facility (filled) ²
Wetland #9	E2EM Wetland	0.00	15.80	Aransas Pass Staging Facility (filled) ²
	PEM Wetlands (4)	7.65	0.00	Table Footnotes
	E2SS Wetlands (3)	0.00	0.45	1. Impacts to this feature were considered permanent due to the required clearing of
	E2EM Wetland (11)	6.00	17.32	woody black mangrove vegetation within the construction workspace.
	PUB Pond (2)	0.18	0.00	 Impacts to this feature were considered permanent due to the required discharge of fill material to support the construction of the Aransas Pass Facility/Emergency Access Road.
	E1AB Seagrass (7)	0.00	7.84	Impacts to this feature were considered temporary as pre-construction contours and
TOTALS	E2US Tidal Flat (1)	10.64	0.00	conditions will be restored following the completion of construction activities.
	Perennial Stream (2)	0.24	0.00	4. Impacts to all seagrass located within the construction footprint were considered
	Drainage Ditch (3)	0.08	0.00	permanent due to the proposed disturbance and temporary excavation of material.
	Tidal Streets (1)	0.00	0.00	However, pre-construction contours and conditions will be restored following the

NOTES FOR TERRESTRIAL CROSS SECTIONS:

- PRIOR TO COMMENCEMENT OF EXCAVATION ACTIVITIES THE APPLICANT OR THEIR CONTRACTOR SHALL NOTIFY TEXAS811.
- SPOIL WILL BE TEMPORARILY STOCKPILED ADJACENT TO THE PIPELINE TRENCH AND USED AS BACKFILL UPON COMPLETION.

NOTES ON MARINE CROSS SECTIONS:

- PRIOR TO COMMENCEMENT OF EXCAVATION ACTIVITIES THE APPLICANT OR THEIR CONTRACTOR SHALL NOTIFY TEXAS811.
- SPOIL WILL BE TEMPORARILY STOCKPILED ADJACENT TO THE PIPELINE TRENCH AND USED AS BACKFILL UPON COMPLETION.
- PILE SUPPORTED SIGNS WILL BE DEPLOYED ADJACENT TO THE TEMPORARY SPOIL AREAS TO NOTIFY MARINERS OF THE POTENTIAL SUBMERGED HAZARD

NOTE: THE CONTENT OF THIS DRAWING IS DESIGNED SPECIFICALLY FOR THE PURPOSE OF SECURING FEDERAL, STATE AND LOCAL ENVIRONMENTAL/ REGULATORY AUTHORIZATIONS ONLY.

Date: 12/27/2018 Revised: 04/23/2020

0.02

25.63

0.00

24.78

IMPACT TABLES & NOTES

PLs & Fac: Midway T.F. to Harbor Island

U.S. ARMY CORPS OF ENGINEERS PERMIT APPLICATION SWG-2018-00789

Tidal Stream (1)

Total Impacts (34)



completion of construction activities.

pipeline installation techniques

5. Both temporary and permanent impacts to this feature were avoided using HDD/boring

AXIS MIDSTREAM HOLDINGS, LLC

Proposed Pipelines & Facilities MIDWAY to HARBOR ISLAND PROJECT

