



Potential Habitat for Satin flycatcher

# Figure 4.41

Project Area Boundary

Study Area

Turbine

Met-mast

Clearance Envelope

Stage 1

Stage 2

Survey Observation

Threatened Fauna Record (ALA/WildNet)

Potential Habitat

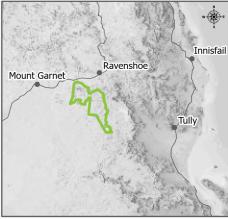
Watercourse

Lot Boundary

Easement

Date: 12/10/2022

Author: TOD Reviewed: NOD



Scale: 1:200,000@A3



#### 4.9.6 Spectacled Monarch

#### 4.9.6.1 Threat Status, Distribution, Population, Ecology and Habitat Preferences

The spectacled monarch (*Monarcha trivirgatus* syn. *Symposiarchus trivirgatus*) is listed as Migratory under the EPBC Act and Special Least Concern under the NC Act. It is listed globally as Least Concern on the IUCN Red List.

The global population size has not been quantified but the species is reported to be generally common. In Australia it is considered to be secure across its range (DoE 2015a).

The spectacled monarch is largely confined to the northeast and east coastal and near coastal regions of Australia. There are three recognised subspecies, of which *Symposiarchus t. melanorrhous* occurs from Yarraden in the north along the Queensland coast near Cairns to approximately Mackay in the south. Movements of this subspecies are not well understood although it is believed that this subspecies may migrate within this range or winter in PNG (DoE 2015a).

The species inhabits dense rainforests and moist eucalypt forests of eastern and north-eastern Australia, including waterside vegetation and mangroves (BirdLife International 2017b).

#### 4.9.6.2 Known Threats

SPRAT 2021 does not identify any threat abatement plans as being as relevant for this species.

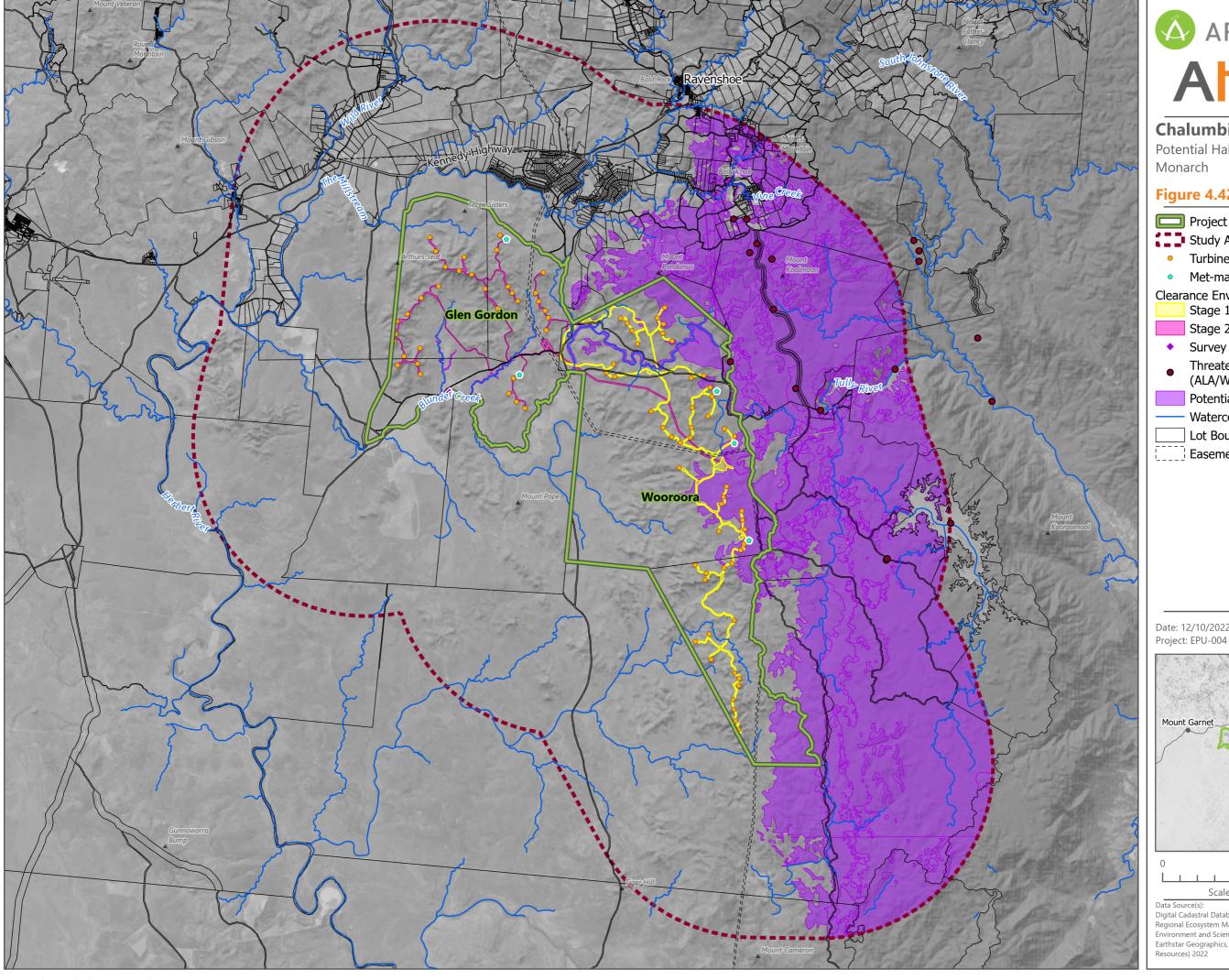
#### 4.9.6.3 Survey Effort

An initial bird census was undertaken in January 2021. Following this, five bird utilisation surveys have been undertaken at 21 sites across the Project area (June 2021, October 2021, January 2022, April 2022 and August 2022), as described in **Section 4.2.2.3**. This has resulted in a total survey effort to date of 177 person hours.

#### 4.9.6.4 Project Area Habitat Assessment

The spectacled monarch has previously been recorded within the Study area, within the WTQWHA (Figure 4-42).

One spectacled monarch was observed during the bird utilisation surveys in October 2021. This is mapped in **Figure 4-42** along with potential habitat which was mapped as rainforest and moist eucalypt forest, including riparian vegetation.



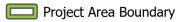


# Attexó

# **Chalumbin Wind Farm**

Potential Habitat for Spectacled

# **Figure 4.42**



Study Area

- Turbine
- Met-mast

#### Clearance Envelope

Stage 1

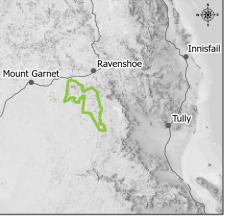
Stage 2

- Survey Observation
- Threatened Fauna Record (ALA/WildNet)
- Potential Habitat
- Watercourse
- Lot Boundary

Easement

Date: 12/10/2022

Author: TOD Reviewed: NOD



Scale: 1:200,000@A3



#### 4.10 Wet Tropics of Queensland

#### 4.10.1 World Heritage Values

#### 4.10.1.1 Overview

The Wet Tropics of Queensland World Heritage Area stretches along the northeast coast of Australia for approximately 450 km and encompasses 894,420 ha of mostly tropical rainforest. The region is considered to represent the most intact record of the ecological and evolutionary processes that shaped the flora and fauna of Australia, containing the relicts of the great Gondwanan forest that covered Australia and part of Antarctica 50 to 100 million years ago. All of Australia's unique marsupials and many other Australian animals originated in rainforest ecosystems, and their closest surviving relatives occur in the Wet Tropics. These living relicts of the Gondwanan era and their subsequent diversification provide unique insights to the process of evolution in general. They also provide important information for the interpretation of fossils of plants and animals found elsewhere in Australia, and about the evolution of Australia's sclerophyll flora and marsupial fauna in particular (IUCN 1988).

The Wet Tropics supports tropical rainforests at their latitudinal and climatic limits, and unlike most other seasonal tropical evergreen equatorial forests, is subject to a dry season and to frequent cyclonic events. Many of the distinct features of the Wet Tropics relate to its extremely high but seasonal rainfall, diverse terrain and steep environmental gradients. In addition to its complex array of species and life forms, the Wet Tropics is also recognised as an area possessing outstanding scenic features, natural beauty and magnificent sweeping landscapes.

The Wet Tropics provides the only habitat for numerous rare species of plants and animals. There are 380 plants and 102 animal species in the Wet Tropics that are considered rare or threatened. These species include 40 rare animal species, including the northern bettong, the spotted-tailed quoll, the yellow-bellied glider and the southern cassowary.

The vegetation is predominantly rainforest but also includes mixtures with sclerophyll tree species occurring as emergent and co-dominant species in the canopy. Fringing the rainforests are tall, open forest, and tall, medium and low woodland. The sharp demarcation between the rainforest and adjacent sclerophyll vegetation is a unique feature.

The Wet Tropics rainforests contain an almost complete record of the major stages in the evolution of plant life on earth. These rainforests are floristically and structurally the most diverse in Australia. They include 13 major structural types, further classified into 64 broad plant communities.

#### 4.10.1.2 Outstanding Universal Value

The Wet Tropics of Queensland was inscribed as a natural World Heritage Area in 1988. **Table 4-12** lists the relevant criteria and outstanding universal values (OUV) for which the property was inscribed. There has been a comprehensive management scheme in place for the property since 1990, jointly funded and coordinated by the Australian and Queensland Governments.



Table 4-12 Criteria and Outstanding Universal Value of the Wet Tropics of Queensland World Heritage Area

#### Criterion

#### **Outstanding Universal Value of the Wet Tropics WHA (compiled** from DASETT 1987, WTMA 2002, DES 2019c and UNESCO 2021)16

phenomena or areas of exceptional natural beauty and aesthetic importance

(vii) to contain superlative natural The Wet Tropics exhibit exceptional natural beauty, with superlative scenic features highlighted by extensive sweeping forest vistas, wild rivers, waterfalls, rugged gorges and coastal scenery. This is particularly apparent between the Daintree River and Cedar Bay, where exceptional coastal scenery combines tropical rainforest and white sandy beaches with fringing offshore coral reefs. The winding channels of the Hinchinbrook Channel contain the most extensive mangroves in the region, providing a rich visual mosaic of rainforest and mangroves, and a terrestrial continuum with the Great Barrier Reef. The region between the Bellenden Ker Range and the Atherton Uplands contains superb gorge scenery with swiftly flowing rivers. The Russel, Mulgrave and Johnstone Rivers are wild rivers and have become popular with canoeists. In this area of high rainfall and rugged topography, spectacular waterfalls abound.

history, including the record of life, in the development of landforms, or features

(viii) to be outstanding examples The Wet Tropics contains one of the most complete and diverse living representing major stages of earth's records of the major stages in the evolution of land plants, from the very first pteridophytes more than 200 million years ago to the evolution of significant ongoing geological processes seed-producing plants including the cone-bearing cycads and southern conifers (gymnosperms), followed by the flowering plants (angiosperms). significant geomorphic or physiographic As the Wet Tropics in the largest part of the entire Australasian region where rainforests have persisted continuously since Gondwanan times, its living flora, with the highest concentration of primitive, archaic and relict taxa known, is the closest modern-day counterpart for Gondwanan forests. In addition, all of Australia's unique marsupials and most of its other animals originated in rainforest ecosystems, and the Wet Tropics still contains many of the closest surviving members. This makes it one of the most important living records of the history of marsupials as well as of songbirds.

> The original and updated nominations identified the following key features under this criterion:

- a) The age of the Pteridophytes
- b) The age of the conifers and cycads
- c) The age of the angiosperms
- d) The final break-up of Gondwana: several groups regarded as likely relicts of Gondwanan fauna are represented in the nominated area. Two of Australia's three families of frogs are believed to have Gondwanan origins, including in the genera Taudactylus, Nyctimystes and Litoria. Birds with accepted Gondwanan origins include the cassowary and megapodes (mound-builders) (orange-footed scrubfowl and the Australian brush turkey).

<sup>&</sup>lt;sup>16</sup> Note "property" in this context refers to the WTQWHA not either of the Project area properties



# Criterion Outstanding Universal Value of the Wet Tropics WHA (compiled from DASETT 1987, WTMA 2002, DES 2019c and UNESCO 2021)<sup>16</sup>

- e) Biological evolution and radiation during 35 million years of isolated rafting of the Australian continental plate: after separation of the Australian landmass from Antarctica and during its isolated drift towards the equator, there was a general increase in aridity. During this time, major evolutionary radiations occurred within the flora and the marsupials. The WT region contains the highest concentration of surviving remnants of ancestral stock of sclerophyll flora and marsupial fauna that now dominate the landscape. The most primitive of the marsupials are the Dasyuroids, a carnivorous group that are preceded in in the evolutionary history of the marsupials only by the opossum family in South America. Nine species of Dasyuroid are found within the nominated area, including one restricted species, the Atherton antechinus, which is considered a relict species. It has been proposed that the earliest marsupials evolved in rainforests, with the extent rainforest-dependent species being among the most primitive in their respective groups, e.g. the green ringtail possum. The musky-rat kangaroo, which is restricted to the nominated area, is the most primitive of the living kangaroos and is unique in representing an early stage of evolution of macropods from arboreal possum-like stock.
- The origin and radiation of the songbirds: it has been suggested that the world's songbirds may have evolved from ancestors that emigrated from Australia. The Wet Tropics region contains the highest numbers of rainforest-dwelling species extant in Australia within the group of birds considered to represent the ancestral stock from which Australia's and possibly the world's songbirds evolved. Rainforest birds of the Wet Tropics hold vital clues to the origin, evolution and biogeography of songbirds within Australia and the world. This group is represented in the Wet Tropics by at least 30 species, all of which are primarily rainforest inhabitants. The Wet Tropics is the most important area for several lineages of Australo-Papuan songbirds e.g. the bowerbirds, scrubwrens, thornbills and gerygones. Of this family, 16 species inhabit closed forests, with 10 of these occurring in the Wet Tropics. Three are endemic to the uplands of the property: fernwren, Atherton scrubwren and mountain thornbill. Chowchilla is likely to be a relict species, endemic to the Wet Tropics.
- g) The mixing of the continental biota of the Australian and Asian continental plates: the collision of Australian and Asian continents about 15 million years ago after having been largely separated for at least 80 million years led to a unique mixing of



#### Criterion Outstanding Universal Value of the Wet Tropics WHA (compiled from DASETT 1987, WTMA 2002, DES 2019c and UNESCO 2021)16 flora and fauna. Among the fauna, the microphylid frogs are believed to have originated in Gondwana but to have arrived in Australia via India when landbridges became available. Of the 16 species in Australia, 12 occur in the Wet Tropics. It is thought that skinks also arrived in Australia from the time of the earliest connection between Australia and Asia. Ten rainforestdependent skinks are restricted to the property. Recent reassessment of the origins of Australia's native birds suggest that only a few groups arrived from Asia. Rodents and bats are considered to have entered since connections with the Asian plate were established. 60% of Australia's bat species are found in the Wet Tropics. h) The extreme effects of the Pleistocene glacial periods on tropical rainforest vegetation (ix) to be outstanding examples Geological history involving the separation and drifting of continents, ongoing vulcanism, mountain building and erosion has profoundly influenced the representing significant ecological and biological processes in evolutionary history of life on earth. The tropical rainforests, in particular, the evolution and development of are one of the most significant biomes harbouring the majority of the terrestrial, freshwater, coastal and marine earth's genetic diversity. Processes resulting in exceptional species ecosystems and communities of plants richness or of high endemism are of outstanding scientific interest. The and animals long-isolated ancient flora of the Australian Wet Tropics has exceptionally high levels of endemism compared with similar 'recent origin' habitats in Malaysia, New Guinea, West Africa and the Andes. The Wet Tropics provides outstanding examples of significant ongoing ecological processes and biological evolution. As a centre of endemism for the region (second only to New Caledonia in the number of endemic genera per unit area), the Wet Tropics provides fundamental insights into evolutionary patterns both in isolation from and in interaction with other rainforests. It is unique as part of an ancient continental as opposed to an island landscape. Its tall, open forests on the drier western margins of the rainforest are also significant as part of an evolutionary continuum of rainforest and sclerophyll forests. Eucalypts, that now dominate the Australian landscape, are considered to have evolved from such rainforest stock and radiated into drier environments from the margins of closed forests. The area supports an exceptionally high level of diversity of both flora and fauna, with over 3,000 vascular plant species in 224 families, of which 576 species and 44 genera are endemic, including two endemic plant families. Vertebrate diversity and endemism are also very high, with 107 mammal species including 11 endemic species and two monotypic endemic genera. In terms of avifauna, there are 368 bird species, of which 11 species are endemic. For reptiles, there are 113 species of which 24 species are endemic, including three monotypic endemic genera. The diversity of amphibians includes 51 species of which 22 are endemic.



#### Criterion

### Outstanding Universal Value of the Wet Tropics WHA (compiled from DASETT 1987, WTMA 2002, DES 2019c and UNESCO 2021)16

Many of the endemic species and genera within the Wet Tropics are narrowly restricted within the property and several local centres of endemism have been identified. All encompass altitudinal gradients within the most equably wet climatic zones allowing for mobility of refugia and survival of relict taxa during climatic fluctuations on geological time scales. The rapid and ongoing ecological, biological and geological processes occurring in the Wet Tropics have left many species restricted to upland areas and divided by altitudinal barriers into two or more disjunct allopatric populations. As allopatry is an important mechanism of speciation, these species may be regarded as potential examples of ongoing evolution. Species with disjunct populations outside the Wet Tropics have potential for allopatric speciation, including the brown antechinus, the white-footed dunnart, the spotted-tailed quoll and the brush-tailed bettong. In all of these cases the disjunction is at least 1,000 km. Several species of fauna restricted to the property also occur as two or more disjunct populations, including the frogs Taudactylus. rheophilus, Cophixalus concinnus, Litoria nannotis and L. nyakalensis; the skink Lampropholis czechurae and the Herbert River ringtail possum.

significant natural habitats for in-situ conservation of biological diversity, including those containing threatened from the point of view of science or conservation

(x) to contain the most important and The Wet Tropics holds a largely intact flora and fauna with hundreds of endemic species restricted to the property, of which many are classified as threatened. The majority of plant species have restricted distributions, and many monotypic plant genera and several species of marsupials, species of outstanding universal value frogs and reptiles have very restricted distributions either as isolated or disjunct populations, reflecting the refugial nature of the rainforests found in several locations. The diversity of the plant communities and animal habitats of the Wet Tropics is recognised as being the most floristically and structurally diverse in Australia and is also outstanding on a global scale. Among the many emblematic species occurring in the property is the flightless Australian cassowary, one of the largest birds in the world (see **Section 4.6.4**).

> In an Australian context, the Wet Tropics covers less than 0.2% of Australia, but contains 30% of the marsupial species, 60% of bat species, 25% of rodent species, 40% of bird species, 30% of frog species, 20% of reptile species, 60% of butterfly species, 65% of fern species, 21% of cycad species, 37% of conifer species, 30% of orchid species and 18% of Australia's vascular plant species. It is therefore of great scientific interest and of fundamental importance to conservation.

> The Wet Tropics has more rainforest dependent endemic vertebrates than any other area in Australia. Most of these are confined to the cooler, upland rainforests and are considered to be relicts from formerly widespread temperate environments. For example, the musky ratkangaroo is a species of considerable evolutionary significance and is restricted to the rainforests of the Wet Tropics wherein it has a very patchy distribution. Little is known of this species' biology.

> Although the Wet Tropics is predominantly wet tropical rainforest, it is fringed and, in a few places, dissected by sclerophyll forests, woodlands,



## Criterion Outstanding Universal Value of the Wet Tropics WHA (compiled from DASETT 1987, WTMA 2002, DES 2019c and UNESCO 2021)16 swamps and mangrove forests, adding to its diversity. The wet sclerophyll forest that forms a narrow band on the western edge of the rainforest is very rich in vertebrate species with at least 227 species in only 72,000 ha. This high diversity but low regional endemism is due to this habitat being an overlap zone between rainforest and dry sclerophyll forests and woodlands. There are only five species of vertebrates that are confined to the wet sclerophyll forest in the Wet Tropics and of these, only one is a regional endemic. The lemuroid ringtail possum occurs only above 550 m with the larger population in the Atherton Uplands and a smaller population on Mt Carbine Tableland, separated by the Black Mountain Corridor. Of the 13 endemic mammals, only the mahogany glider and northern bettong are not rainforest dependent. The mahogany glider was rediscovered in 1989 after having been essentially forgotten for more than a century. It has been found at only a few localities in lowland woodland between Ingham and Tully. Over 80 % of its habitat has been cleared for sugar cane, plantation pine, bananas and cattle. The northern bettong was once widely distributed in a range of tall and medium sclerophyll habitats in the uplands of the Wet Tropics but is currently known to occur at only three locations: Mt Carbine Tableland (very small, restricted and low density population), Lamb Range (including Davies

#### 4.10.1.3 Integrity

At the time of its inscription the WTQWHA was identified as being an essentially intact ecosystem with low levels of human impact, especially when compared to other tropical forest regions, with 80 % of the estimate cover originally present at the time of the first European settlement remaining. However, a substantial amount of lowland forest had been cleared for agricultural purposes. A number of human disturbances that cumulatively detracted from the overall natural integrity were scattered throughout the property and included infrastructure such as transmission lines, access roads, abandoned mine sites and more extensive areas which had been selectively logged, However, the evaluation also noted that these disturbances accounted for only a small proportion of the total area of the property. In addition, other local management issues that needed attention included invasions of exotic plants, animals and forest diseases (UNESCO 2021).

small disjunct population).

Creek, Emu Creek and Tinaroo) and Coane Range (recently discovered

Since inscription, the Australian and Queensland governments have worked cooperatively to put in place a comprehensive management regime for the property, outlined in **Section 4.10.1.4**. Logging has been prohibited since 1987, with the infrastructure associated with this activity removed and the impacted forests allowed to recover. Maintenance activities associated with the provision of community infrastructure are now regulated under a statutory management plan and guided by environmental codes of practice.

A number of threatening processes still impact the overall integrity of the property, including invasive species, fragmentation, and altered hydrological and fire regimes. In addition, a key emerging threat to the integrity of the property is climate change, as with even a small increase in temperature, large declines in the range size for almost every endemic vertebrate species confined to the property are predicted (see **Section 4.1.9**). The WTQWHA 2020



Outlook Report to the IUCN (WTMA 2020) states "...the insidious and damaging threat posed by invasive plants, animals and diseases, and the impacts of climate change present real danger to the continuing integrity of the site's biodiversity and associated endemic species". Mountain tops of the Wet Tropics are vulnerable to the impacts of climate change and it is known that many endemic forest species are already reduced in both distribution and population, primarily as a result of climate change (see **Appendix T**). These species are a highly valued component of Wet Tropics biodiversity due to their high conservation and evolutionary value.

#### 4.10.1.4 Protection and Management

The WTW Periodic Report to the World Heritage Committee (WTMA 2011) identified that there was no buffer zone around the property at the time of its inscription and that a buffer zone was not considered necessary, with the boundaries of the property being adequate to maintain the property's Outstanding Universal Value.

The management of the WTQ World Heritage Area is on three levels. A State and Commonwealth Ministerial Council coordinates policies and funding. The Wet Tropics Management Authority (WTMA) is responsible for general planning and policy development, advised by Rainforest Aboriginal Advisory, Community Consultative and Scientific Advisory Committees. The Queensland Department of Environment and Science (DES) and DoR manage the day-to-day aspects of the Wet Tropics.

In 1990 the Australian and Queensland Governments agreed to jointly fund and coordinate management of the Wet Tropics, signing an agreement that established the Wet Tropics Management Scheme. The agreement outlined the broad structural and funding arrangements for the management scheme, including the establishment of WTMA. The management scheme also establishes a scientific advisory committee to provide advice to the Authority and a community consultative committee to report to the Authority on matters relating to the management of the property from the viewpoint of representative interest groups and the community at large.

The Queensland Wet Tropics World Heritage Protection and Management Act 1993 (Wet Tropics Act) and the Commonwealth Wet Tropics of Queensland World Heritage Conservation Act 1994 together give effect to the administrative and operational aspects of the agreement and facilitate the implementation of Australia's obligations under the World Heritage convention. These Acts require WTMA to produce an annual state of the Wet Tropics World Heritage Area report for the Queensland and Commonwealth parliaments respectively.

The Wet Tropics Management Plan 1998 (WT Plan) was subsequently developed under the Wet Tropics Act. This statutory Plan provides for the regulation of potentially damaging activities within the property. The Plan includes a zoning system and a system for administration of permit applications and a penalty regime for any infringements. Under the WT Plan, WTMA is required to consider a set of principles and criteria for deciding permit applications of which the most important consideration is the likely impact of a proposed activity on the integrity of the property.

While the WT Plan applies to all lands within the Wet Tropics, the property contains a diversity of different tenures, and a corresponding range of government agencies and private land holders with responsibilities for managing these tenures, under different legislation. Since listing, the Queensland Government has transferred the majority of former forestry tenures to protected area tenure. This has resulted in the total of protected area estate being increased from 14 % at listing to over 65 %. The conversion to protected area estate ensures a more compatible conservation management regime.

The EPBC Act provides an extra protection mechanism for all World Heritage properties in Australia. Under the EPBC Act, any action that has, will have or is likely to have a significant impact on the World Heritage values of a World Heritage property must be referred to the responsible Minister for consideration. The EPBC Act applies whether the activity is inside or outside of the boundaries of a World Heritage property. Substantial penalties apply for taking such an action without approval.



As well as the regulatory protection mechanisms described above, WTMA has prepared a number of strategies to guide management of the property, including the *Wet Tropics Nature Based Tourism Strategy* (2000); the *Wet Tropics Conservation Strategy* (2004); and the *WTMA Research Strategy* 2010 – 2014.

WTMA is committed to promoting and developing partnerships with people and stakeholders with rights, responsibilities and interests associated with the Wet Tropics. The Wet Tropics Act recognises the important role that Aboriginal people can play in the management of natural and cultural heritage in the property. The Wet Tropics World Heritage Area Regional Agreement 2005 provides for the cooperative management of the property between 18 Rainforest Aboriginal tribal groups, WTMA, and the Australian and Queensland governments. This Regional Agreement has seen the formal establishment of a Rainforest Aboriginal Advisory Committee under the Wet Tropics Act and the inclusion of two Rainforest Aboriginal directors on WTMA's Board. WTMA has also established a conservation sector liaison group and a tourism industry liaison group to promote improved communication and liaison with these key stakeholders.

The WTQ World Heritage Area has been proposed as an example of best practice in relation to usual practices, innovative research, community consultative committee, active program of communication, Cassowary Awards for community achievements and community survey.

It is considered that the successful management of the WTQ World Heritage Area over the past 20 years can be attributed to several inter-related factors that represent best practice, most notably:

- Design and implementation of a comprehensive property-specific management regime that integrates and coordinates the interests of the State and Commonwealth governments and the role of various land management agencies and entities;
- Establishment of a regionally based independent management authority for the Area with statutory roles. This ensures effective regional leadership, a close connection with the regional community and continued advocacy for the Outstanding Universal Values of the area.
- Strong and continuing interest and policy support from successive Commonwealth, State and local governments;
- Establishment and implementation of a property-specific regulatory regime for the area that applies over all tenures within the area;
- A system of complementary legislation and regulation that supports conservation of the area in the wider landscape;
- Sophisticated and well-resourced systems of community engagement for the area, ensuring that regional
  communities are aware of its OUV, have a direct and influential say in its management and can contribute to its
  conservation;
- A strong focus on the rights and interests of the Indigenous peoples of the area with the objective of ensuring their participation contributes to community well-being;
- Strong partnerships with the regional tourism industry to ensure high standard of presentation of the area while ensuring tourism development is sympathetic to the effective protection and conservation of the area; and
- An extensive program of management-oriented research, building relevant knowledge about the area and generating information that has application in other protected area landscapes.

A particular feature of the management regime for the WTQ World Heritage Area is that the World Heritage status of the property remains a primary driver of management, communications and engagement. Most importantly, the World Heritage status of the WTQ and its outstanding universal values are widely recognised and supported in the Australian community. This is a result of the communications and engagement efforts of WTMA and other

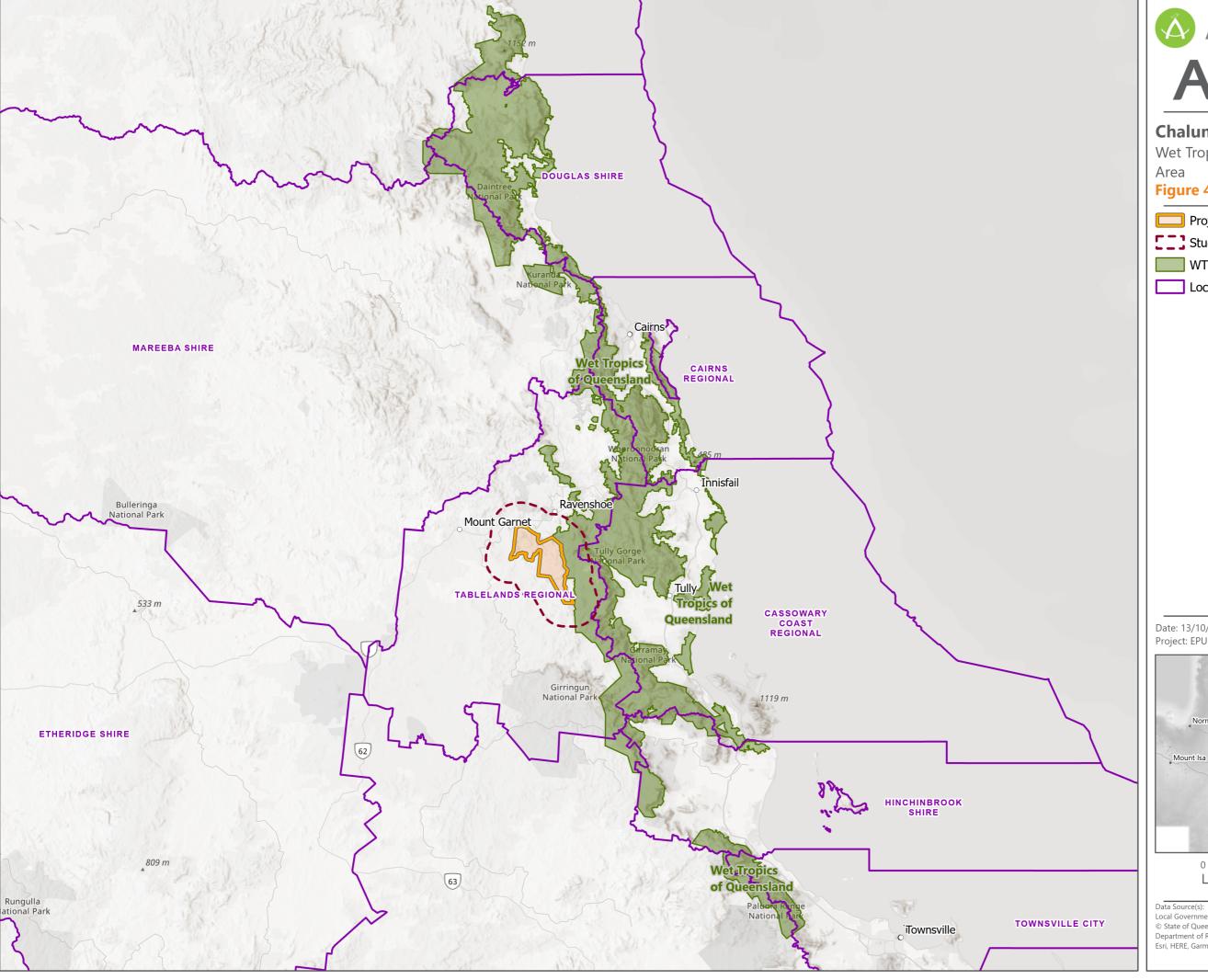



Commonwealth and Queensland Government agencies, with strong support from environmental NGOs. This strong foundation is remarkably important in implementing regulatory frameworks, attracting public investment and ensuring alignment in management of the area.

While recognising that international differences in culture, legislative system, patterns of land ownership and financing capacity must be taken into account, many of the best-practice aspects of the management regime for the WTQ World Heritage Area are transferable. Possibly the most important transferable aspect is that of putting people at the centre of the management system, and supporting and empowering their contributions (UNESCO 2021).

#### 4.10.1.5 Species Associated with the Values of the WTQ in Proximity to the Project Area

The Project area is located adjacent to, but outside, the WTQWHA as illustrated in **Figure 4-43** and there is limited rainforest habitat within the Project area. The Project area contains habitat for species that use habitat within the WTQWHA and are therefore considered values of the WTQWHA, above and beyond those described in the sections above. **Appendix T** provides an overview of species that have been identified as values of the WTQWHA through extensive literature review, and describes the recorded or likely presence of these species or their habitat within the Project area. In addition, the final PER Guidelines required the specific assessment of a number of species that are particular values of the property, along with wet sclerophyll forest. This is provided below.







0 10 20 30 40 Km Scale: 1:1,500,000@A3

Local Government Area - Department of Resources (2022) © State of Queensland (Department of Resources) 2022, Department of Resources, Dept.of Environment and Science, Esri, HERE, Garmin, FAO, NOAA, USGS, Esri, CGIAR



### **Green-eyed Tree Frog**

Also known as the tapping green-eyed frog (*Litoria serrata*), the green-eyed tree frog is listed as Vulnerable under the NC Act. It is a medium to large treefrog, originally described from Malanda but believed to be widespread across the Wet Tropics. It occupies rainforest and adjacent wet sclerophyll forest, and is usually found near creeks or seepages.

There are previous records of the species within the WTQWHA where it overlaps with the broader Study area, with the most recent one dating from 2013 (ALA). Tapping green-eyed frogs were observed near creeks during spotlighting surveys in March 2021 at two locations within the Wooroora property, towards the boundary with the WTQWHA. Creeks within rainforest and wet sclerophyll forest were mapped as potential habitat for the tapping green-eyed frog, see **Figure 4-44**.

#### **Herbert River Ringtail Possum**

The Herbert River ringtail possum (*Pseudochirulus herbertensis*) is an upland specialist with highly restricted ranges and minimum elevational limits ranging from 300-600 m (Winter et al. 1984). The species prefers tall high-diversity forest (rainforest and mature mixed-regrowth) at elevations of above 350 m and is found between Mount Lee, west of Ingham and Kuranda, west of Cairns, Queensland. Occasionally the species is found in open forests of *Eucalyptus grandis* on the western edge of rainforests however, it is unlikely that self-sustaining populations exist in eucalypt forest (Burnett and Winter 2016a). They are almost exclusively arboreal, rarely descending to the ground (Winter et al. 1984). The species is nocturnal; emerging from dens shortly after sunset and return 50-100 minutes before daybreak. Diet is folivorous and feeds mainly on leaves of *Alphitonia petrei* and secondary food sources of *Elaeocarpus ruminates*, *Polyscias murrayi*, *Syzgium cormiflorum*, *S. alliiligneum*, *Acmena resam*, *Eucalyptus acmenoides*, *E. torelliana* and *Melodinus bacellianus* (McKay 1987).

There are numerous previous records of Herbert River ringtail possum within the WTQWHA where it overlaps with the broader Study area, with the most recent one dating from 2018 (ALA). It has not been previously recorded within the Project area and was not observed during field surveys. Potential habitat within the Project area has been mapped as rainforest and wet sclerophyll forest, as indicated in **Figure 4-45**.

#### **Macleay's Fig Parrot**

Macleay's fig parrot (*Cyclopsitta diophthalma macleayana*) is the Wet Tropics subspecies of the double-eyed fig parrot. It is a rainforest species which is common in the Wet Tropics, distributed between Cooktown and Eungella. It is not a higher altitude specialist and is currently not subjected to known threats.

There are previous records of Macleay's fig parrot within the WTQWHA where it overlaps with the broader Study area, with the most recent one dating from 2020 (ALA). It has not been previously recorded within the Project area and was not observed during field surveys. There is limited potential habitat for Macleay's fig parrot within the Project area, which has been mapped as rainforest and wet sclerophyll forest, as indicated in **Figure 4-45.** 

#### **Lumholtz's Tree Kangaroo**

Lumholtz's tree kangaroo (*Dendrolagus lumholtzi*) is listed as Near Threatened under the NC Act. It occurs mostly at high altitudes along the western edge of the Atherton Tablelands. It is mostly restricted to rainforest habitats but also extends along riparian vegetation through primarily open forest habitats and, less abundantly, wet sclerophyll forests. It is mainly nocturnal and predominantly arboreal. The species shows strong site fidelity, with individuals remaining within their home range even when this is threatened by clearing or disturbance; as such, it has been known to occupy forest fragments of less than 20 ha. Populations in such fragments may have limited long-term viability (Woinarski & Burbridge 2016b).

There are numerous previous records of Lumholtz's tree kangaroo within the WTQWHA where it overlaps with the broader Study area, with the most recent one dating from 2014 (ALA). It has not been previously recorded within the



Project area. One adult and one juvenile were recorded on camera within a small patch of rainforest vegetation within the Project area, close to the boundary with the WTQWHA as indicated in **Figure 4-46**. Potential habitat for the Lumholtz tree-kangaroo was mapped as rainforest habitats, riparian vegetation through primarily open forest habitats and wet sclerophyll forests as shown in **Figure 4-46**.

#### **Rufous Owl**

Rufous owl (*Ninox rufa queenslandica*) is a tropical rainforest specialist and highly confined to high rainfall areas (Keast 1961). It occurs from New Guinea, the Aroe Islands to northern Australia west of the Gulf of Carpentaria and the east coast of Queensland. It has an extent of occurrence of 4,250,000 km² (Keast 1961). The rufous owl nests in live or dead trees, with nests up to 30 m high. It roosts in dense rainforest vegetation as well as river-edge gallery forest, monsoon scrubs, swamps and mangroves up to elevations between 680-1200 m; and hunts through adjacent eucalypt woodland up to 1 km from the rainforest. Rainforests margins thought to constitute ideal habitat by providing both concealed roosts in dense rainforest and foraging opportunities in the adjacent woodlands and swamps (Schodde and Mason 1980; Estbergs & Braithwaite 1985; Hollands 1991; Nielsen 1995).

There are previous records of rufous owl within the WTQWHA where it overlaps with the broader Study area, with the most recent one dating from 1998 (ALA). It has not been previously recorded within the Project area and was not observed during field surveys. Potential habitat has been mapped as rainforest and eucalypt forest up to 1 km from rainforest, as well as riparian vegetation associated with Blunder Creek (see **Figure 4-47**).

#### **Tube-nosed Insectivorous Bat**

Tube-nosed insectivorous bat (*Murina florium*) has been recorded from a range of tropical moist forest types, including rainforest, and from dry and wet sclerophyll woodland. It roosts as solitary animals or in small groups, amongst dead leaves and other foliage, in caves or in disused buildings.

There are five previous records of the species within the WTQWHA where it overlaps with the broader Study area, with the most recent one dating from 1998 (ALA). It has not been previously recorded within the Project area. One call file from the Anabat deployment in January 2021 potentially corresponds with this species; however, the species is difficult to accurately identify based on call alone. There is limited suitable habitat for the tube-nosed insectivorous bat within the Project area and these areas were targeted with harp traps in June 2021. The species was not recorded. As such, the presence of this species within the Project area is considered unlikely. Potential habitat has been mapped as rainforest, wet sclerophyll and forests with *Eucalyptus grandis* dominant, see **Figure 4-48**.

#### **Wet Sclerophyll Forests**

Wet sclerophyll forests are characterised by very tall eucalypt trees (and their close relatives) which form the upper canopy layer. These trees typically range in height from 10 m to over 30 m and canopy cover can vary from 50 % to 80 %. The trunks of these trees tend to be straighter than those of other eucalypts, and their leafy parts are often concentrated in the top third of the tree. The understorey of wet sclerophyll forest can contain shrubs and small trees (often with rainforest species) or may be grassy with scattered shrubs (Peeters and Butler 2014, DES 2014).

Within the Wet Tropics region, wet sclerophyll forests are dominated by rose gum (*Eucalyptus grandis*), red stringybark (*E. resinifera*), white stringybark (*E. acmenoides*), pink bloodwood (*E. intermedia*), brush box (*Lophostemon confertus*) and turpentine (*Syncarpia glomulifera*). Variation in species composition and concentration within these forests relates to soil type, rainfall and fire frequency. There is striking contrast in the structure between the adjoining rainforest and wet sclerophyll forests of north Queensland. The tall open forests on the drier western margins of the rainforest are significant as part of an evolutionary continuum of rainforest and sclerophyll forests (DASETT 1987).

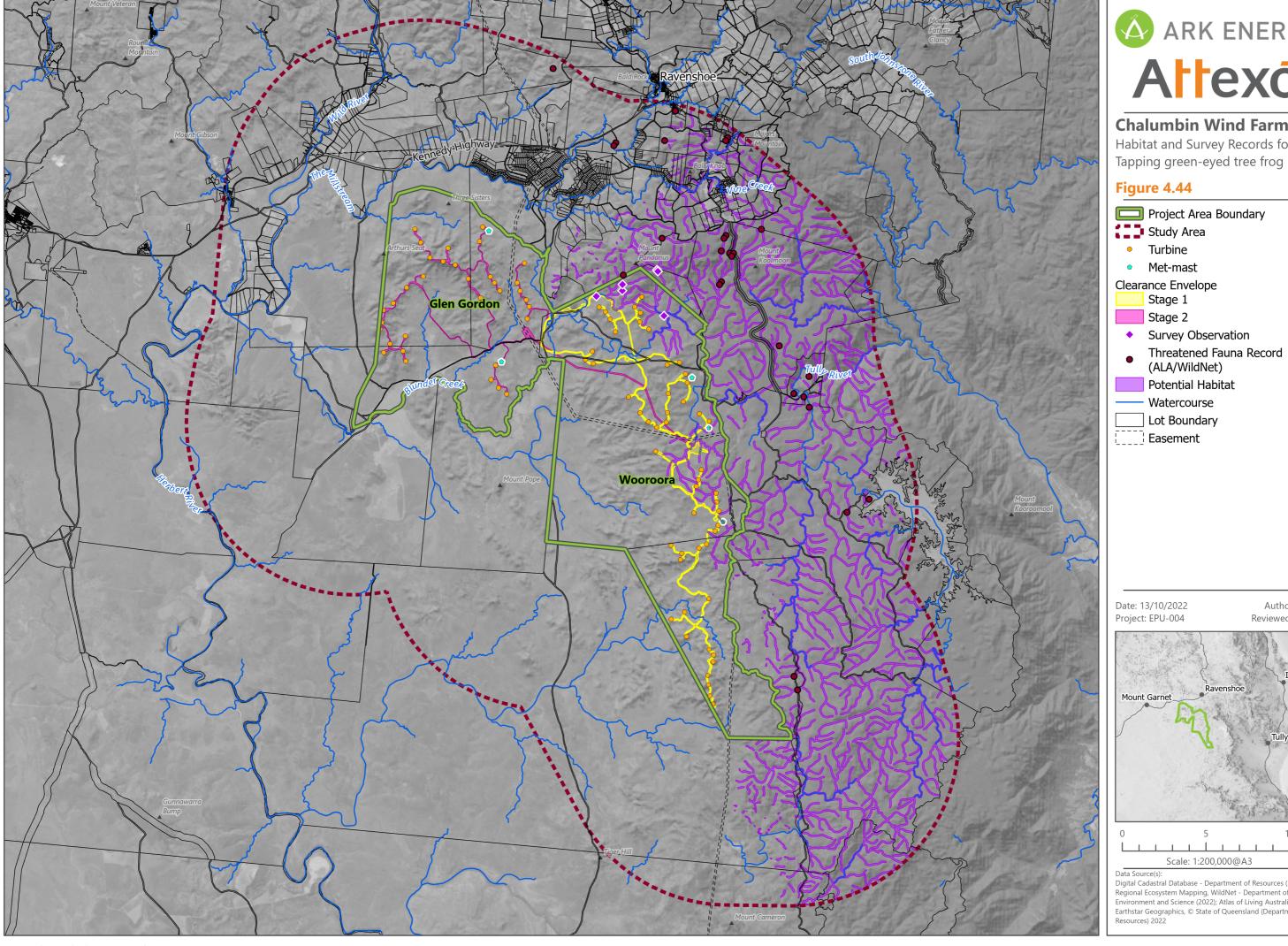
Wet sclerophyll forests located within the boundary of the WTQWHA form part of the values of the WTQWHA under Criterion ix where "tall, open forests on the drier western margins of the rainforest are also significant as part of an evolutionary continuum of rainforest and sclerophyll forests" and Criterion x where "Although the Wet Tropics is

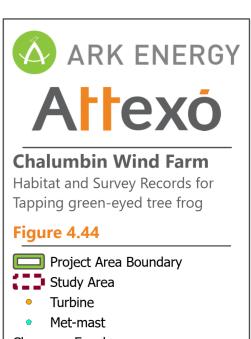


predominantly wet tropical rainforest, it is fringed and, in a few places, dissected by sclerophyll forests, woodlands, swamps and mangrove forests, adding to its diversity".

Wet sclerophyll forest is not a listed threatened community under the EPBC Act and is not endangered under the VM Act; rather the corresponding Regional Ecosystems are either Of Concern (REs 7.8.15, 7.8.16, 7.12.52, 12.2.4, 12.3.2 and 12.8.8) or Least Concern (REs 7.12.21, 7.12.22, 7.12.27, 12.8.9 and 12.11.2).

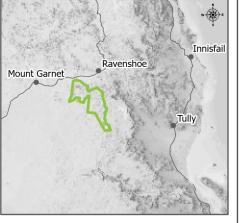
The distribution of wet sclerophyll forests within and adjacent to the Project area is shown in **Figure 4-49**, with rainforest communities also shown for reference. Some of these communities exist as isolated patches surrounded by dry sclerophyll forest, representing a natural transition through the ecotone from east to west. Approximately half of the wet sclerophyll forests within the Project area are fragmented from other wet sclerophyll forests within the WTQWHA by existing electricity transmission infrastructure and associated access roads, with evidence of edge effects (such as weed incursion) noted during field surveys. There are approximately 13,600 ha of wet sclerophyll forests mapped by the Queensland DoR within the broader Study area (comprising a 10 km buffer around the Project area). Vegetation surveys have ground-truthed approximately 3,582 ha of wet sclerophyll forests within the Project area, of which 1,853 ha are contiguous with similar vegetation communities within the WTQWHA and 1,728 ha are fragmented by existing areas of disturbance.





Date: 13/10/2022 Project: EPU-004

Author: TOD Reviewed: NOD



Scale: 1:200,000@A3



# Attexó

# **Chalumbin Wind Farm**

Potential Habitat for Herbert River Ringtail Possum and Macleay's Fig

Parrot Figure 4.45

Project Area Boundary

Study Area

Turbine

Met-mast

Clearance Envelope

Stage 1

Stage 2

Threatened Fauna Record (ALA/

Herbert River ringtail possum

Macleay's fig-parrot

Potential Habitat

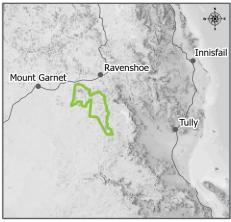
Watercourse

Lot Boundary

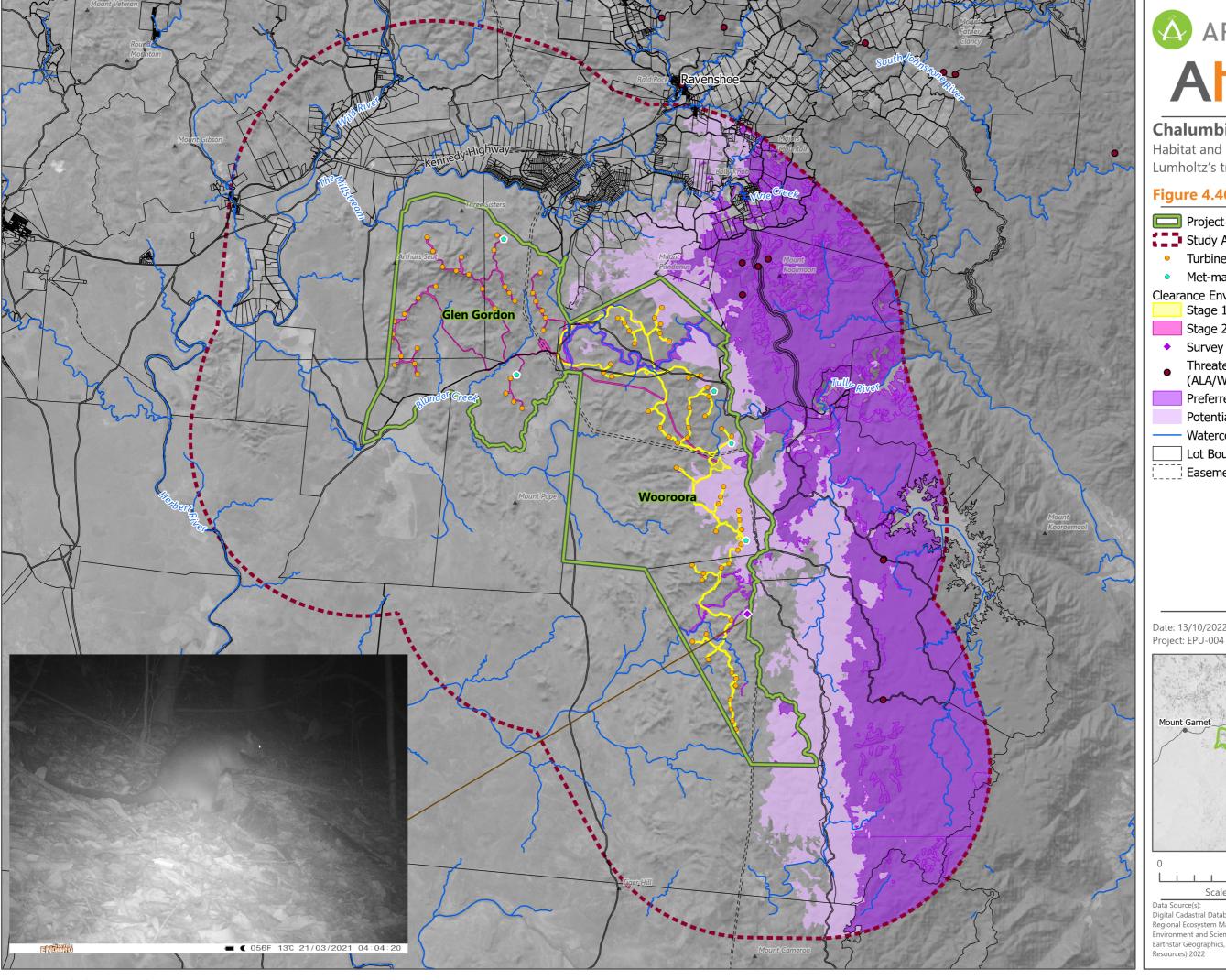
] Easement

Date: 13/10/2022 Project: EPU-004

Author: TOD Reviewed: NOD



Scale: 1:200,000@A3





Habitat and Survey Records for Lumholtz's tree kangaroo

# Figure 4.46

Project Area Boundary

Study Area

Turbine

Met-mast

Clearance Envelope

Stage 1

Stage 2

Survey Observation

Threatened Fauna Record (ALA/WildNet)

Preferred Habitat

Potential Habitat

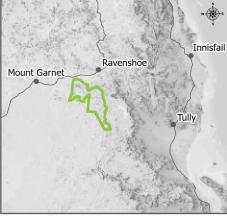
Watercourse

Lot Boundary

Easement

Date: 13/10/2022

Author: TOD Reviewed: NOD



Scale: 1:200,000@A3