

- 7.49 acres
- 550' frontage on Williamson Road (paved and county maintained)
- Additional frontage on Providence Church Road
- Great topography uphill from road with multiple homesites to choose from
- Wooded with a variety of mature trees
- No flood plain, streams or wetlands
- Haralson County water available
- Passing soil/septic test completed

### Offered at \$78,000

Owner / agent disclosure: Listing agent owns the subject property.



## **Property Overview**

#### Location:

Williamson Road, Tallapoosa, GA 30176 Located in unincorporated Haralson county Haralson County parcel # 0020 0050C

Site Acreage: 7.49 acres

#### **Utilities:**

- Haralson County water is available at the site (see enclosed water availability letter)
- Electricity is available at the site
- No sewer; the site will require a septic system. See enclosed passing soil test

#### Zoning:

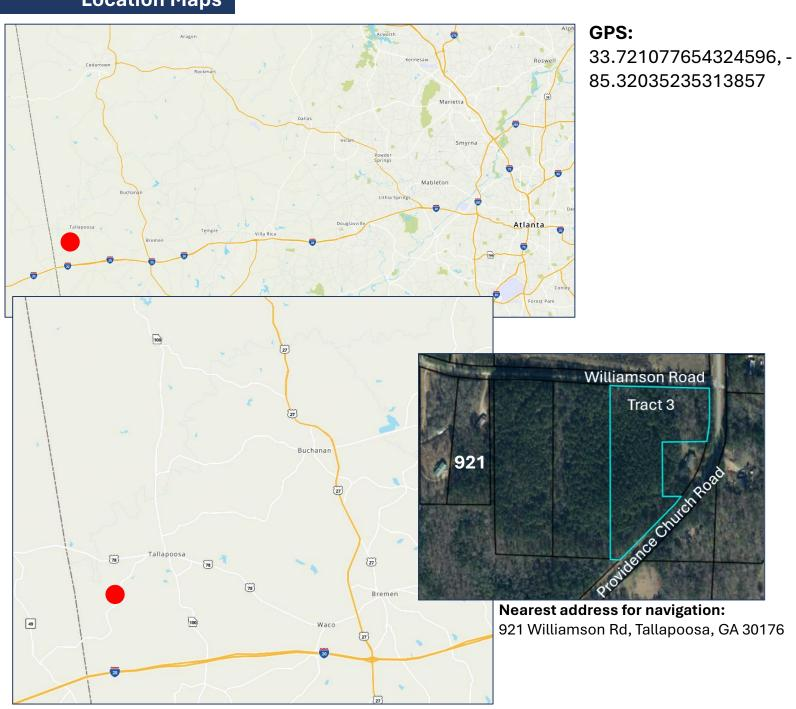
The site is zoned A1 (agricultural) in unincorporated Haralson County. The subject property meets the A1 new home construction requirements of a minimum of 5 acres with a minimum of 300' of road frontage.

#### Site Conditions:

- Vacant
- Wooded
- No flood plain, streams or wetlands (see enclosed maps)
- Rolling topography see enclosed contour map

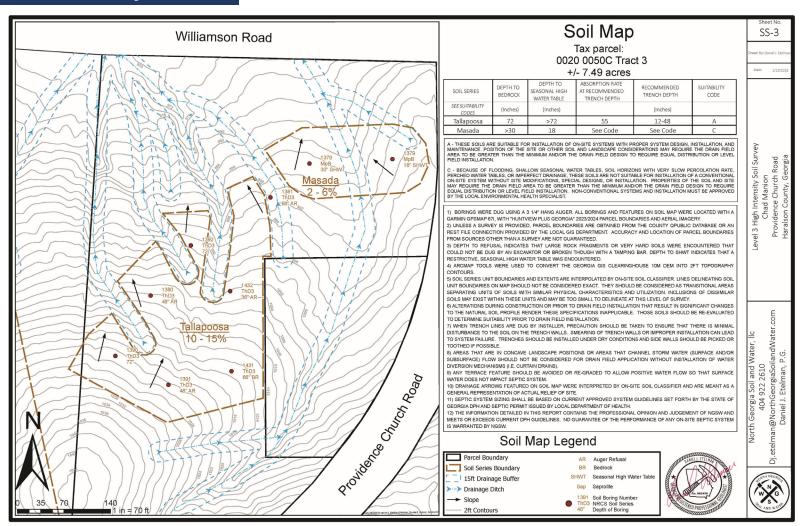


## **Location Maps**





#### Soil Survey - Tract 3



Note: The subject property contains no flood plain according to the FEMA flood map obtained from Haralson County qPublic, and contains no state waterways (streams) and no wetlands according to the map obtained from the Fish & Wildlife Service National Wetlands Inventory map, both enclosed.

The areas in the soil map above marked as "drainage ditch" and "15' drainage buffer" are simply natural ditches in the terrain that should not be used for the septic system. Seller was told by Haralson County that these ditches could be graded and/or removed during site grading. \*Buyer to confirm this with Haralson County\*

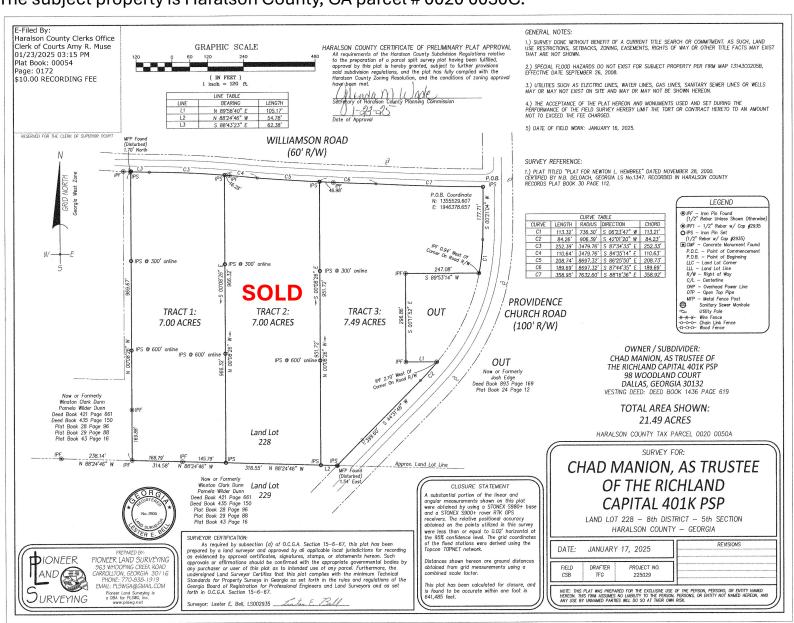




## Legal Description

All that tract or parcel of land lying and being in Land Lot 228, 8<sup>th</sup> District, 5<sup>th</sup> Section, Haralson County, Georgia, being **Tract 3** of Plat Book 54 Page 172, Haralson County records. Said tract contains 7.49 acres.

The subject property is Haralson County, GA parcel # 0020 0050C.





## **Contour Map**





#### **Water Availability Letter**

#### HARALSON COUNTY WATER AUTHORITY

4277 GA Highway 120 P.O. Box 429 Buchanan, Georgia 30113 (770) 646-6633

December 11, 2024

**RE: Frontier Capital** 

Providence Church Road and Williamson Road Parcel # 0020 0050A Lots 1-4

To Whom It May Concern:

This letter serves as notification that potable water is available for the 4 lots on Providence Church Road and Williamson Road, located on property parcel # 0020 0050A in Tallapoosa, GA 30176.

<u>NOTE</u>: The issuance of a water availability letter does not guarantee water plant or infrastructure capacity. Capacity is never guaranteed, but may be allocated at the sole discretion of the Authority. Under no circumstances is an availability letter valid for more than one year.

Respectfully,

Chad Smith

Manager

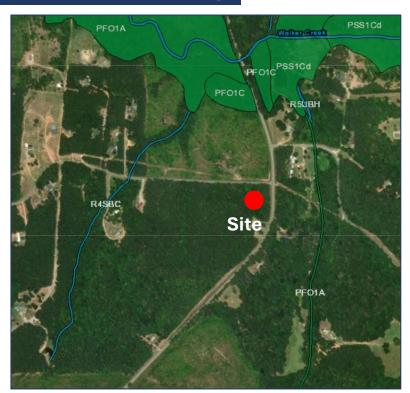
Haralson County Water Authority



## Flood Map



## **Wetlands Map**



Frontier Capital, LLC Chad Manion, President / Licensed Broker (770) 778-5904 | cmanion@frontier-ga.com | www.frontier-ga.com



#### Site Plan

