

<b>CAK</b> RF	Project Status Summary of Outreach Task Overview of Transportation Issues
Town of Riverhead Comprehensive Plan Update Compendium of 2020-2021 Public Outreach to Identify Issues and Opportunities	Project Schedule/Next Steps

# Project Status-Central Advisory Committee (CAC) Meetings To Date

	AVENUE, RIVERHE , FAX (631) 727-9101	AD, NEW YORK 119	01-2596
Jefferson V. Marphree, AICT Heather Troja Town Building and Planning Administrator Ext. 283 Ext. 283	neuer Planuer	Greg Bergman Planner Ext. 264	Carissa Collins Assocnite Administrate ZUA, Planning loard Ext, 240
	mprehensive Plan Up		
Central Ad	visory Ad-Hoc Co (March 9, 2022)	mmittee	
Town Supervisor			-
Yvette Aguiar, Supervisor aguiar@townofriverheadny.gov			
(631) 727-3200, ext. 655			
200 Howell Avenue Riverhead: NY 11901			
Rivernead, NY 11901			
Devon Higgins, Deputy Supervisor			
Higgins@townofriverheadov.gov			
(631) 727-3200, ext. 252 200 Howell Avenue			
Riverhead, NY 11901			
Town Board Liaisons			
Tim Hubbard, Councilman			
Hubbard@townofriverheadny.com			
(631) 727-3200, ext. 223 200 Howell Avenue			
Riverhead, NY 11901			
Robert Kern, Councilman			
Kern@htownofriverheadoy.gov			
(631) 727-3200, ext. 224			
200 Howell Avenue Riverhead, NY 11901			
internetia, internetia			
Planning Department	al collected and been		
Jefferson V. Murphree, AICP Building murphree@townofriverheadov.gov	& Planning Administr	ator	
(631) 727-3200, ext. 239			
201 Howell Avenue			
Riverhead, NY 11901			

- #1 Team Introduction and Project Goals (January 11, 2021)
- #2 Summary of Interviews, Economic Work Plan, Draft of Public Survey (February 25, 2021)
- #3 Summary of Comments from Community Meetings, Review of Affordable Housing Memorandum/Discussion (October 18, 2021)
- #4 Public Outreach Results/Traffic Issues (March 28, 2022)

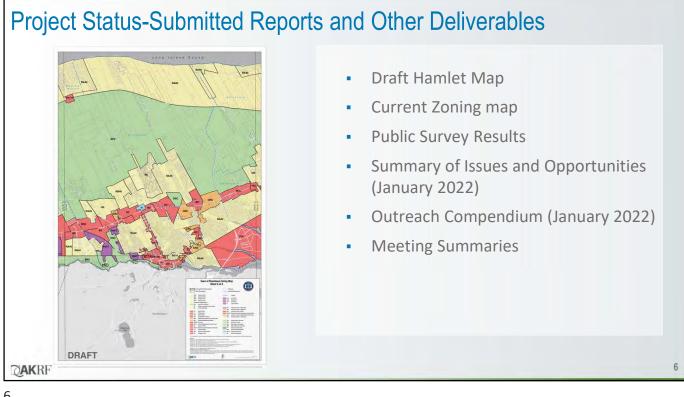
### Project Status-Completed Outreach (Defining Issues)



Completed Outreach Meetings Hamlet Meetings (4) Topic Meetings (5)

- Environment
- Economic Development
- Housing and Community Services
- Transportation and Infrastructure
- Agriculture and Farmland Preservation

ØAKRF



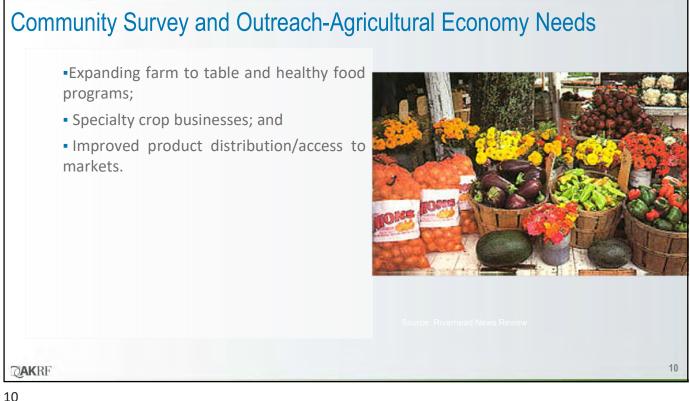
Kickoff Meetings with Town & Town & PlanningTown AppointsMeet with Analyzed SurveyMeet with Advisory Committee; Topic-oriented Prepare DraftPrepare Present Draft CPU to the	
Boards: Community Comprehensive -	Project Completi

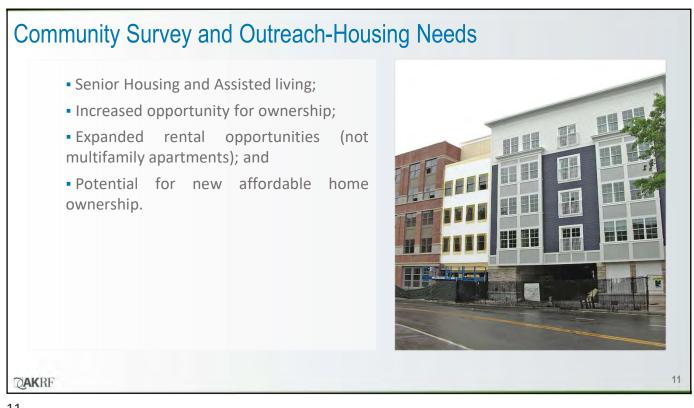
### **Overview of Outreach Program**



- Interviews with Town and County officials and other stakeholders;
- Four hamlet and five technical subject public meetings (September/December 2021);
- Public Survey;
- Social Pinpoint Interactive Map; and
- Written/emailed comments and Comment Forms.

# Results of Community Survey and Outreach-Key issues •Farmland and open space preservation (70 percent); Reuse of vacant retail space on Route 58 (56 percent); Reduced traffic congestion (54 percent); Downtown revitalization (50 percent); 631-722-58 and Natural resources and environmental protection (50 percent). OAKRF






11

#### Public Survey-Route 58 Reuse Opportunities and Needs

- Entertainment (53 percent);
- Fee-based indoor/outdoor recreational facilities (42 percent);
- Professional offices (36 percent);
- Medical/health care (31 percent); and
- Personal care services (e.g., salon, dry cleaning, fitness center) (27 percent)
- Hotels and Micro apartments (least favored).

#### **Community Survey and Outreach-Townwide Needs**

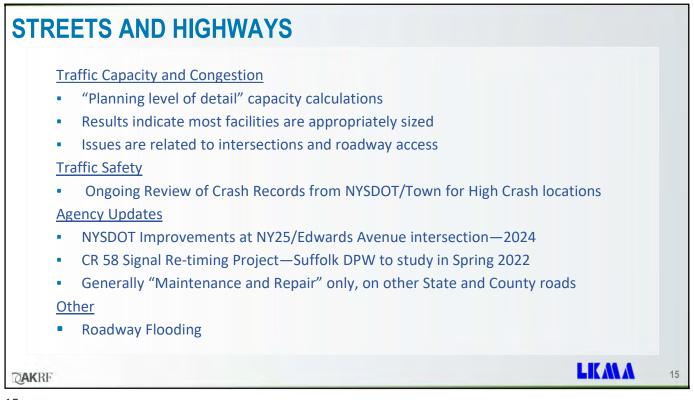
- Safety and security, crime prevention, and police protection;
- Playgrounds, parks, and recreational programs;
- Emergency and fire services;
- Increased access to job training and vocational resources; and
- Traffic management and safety.



13

ØAKRF





STREETS AND HIGHWAYS	
Preliminary Opportunities / Draft Recommendations     Develop Townwide Access Management policy	
Conduct Corridor Study for Sound Avenue and Other Identified Scenic/Historic Roadways	
<ul> <li>Encourage transportation "mode shift" through policy ("Complete Streets," Site Plan requirements, e.g. sidewalk, bike racks, improved pedestrian connections)</li> </ul>	
<ul> <li>Safety and Capacity Improvements at Critical Intersections (e.g. additional turning lanes, changes to traffic control):</li> </ul>	
<ul> <li>NY 25 at CR 105</li> <li>Sound Avenue at Edwards Avenue intersection</li> <li>NY 25A at Wading River-Manorville Road</li> <li>NY 25 at Peconic Avenue/Roanoke Avenue intersections</li> <li>Others—To Be Determined</li> </ul>	
QAKRF	16

