Agricultural Districts



Natalie Browning


Marion Co. Conservation District

KACDE President



Meghanne McClanahan
Bracken Co. Conservation District
KACDE Area 5 Representative

Agricultural District and Conservation Act



- KRS 262.850, passed by the 1982 General Assembly
 - "...to conserve, protect, and encourage development and improvement of agricultural lands for the production of food and other agricultural products... as a valuable natural resource which is fragile and finite."
- Administered by the Soil and Water Conservation Commission

Program Overview WHO?

- Landowners voluntarily enroll their land for a 5 year period to ensure the land is and will continue to be used for agricultural purposes.
- ▶ Landowner(s) must have at least 250 contiguous acres.
- ▶ Each parcel must be at least 10 acres (11 if farmstead).



Program Overview HOW?



- Conservation Districts need a petition for establishment.
 - Petition signed by all parties
 - Maps from PVA
 - ► Land covers multiple counties?
 - ▶ County where a majority of the land is, is where establishment will be
 - Petition gets sent to local government for a 30 day comment period
 - Needs district board approval
 - Petition goes to the SWCC for final approval

Revised 6/04 Petition to Establish Agricultural District Page 1 of 3

PETITION

TO ESTABLISH AN AGRICULTURAL DISTRICT

Pursuant to Kentucky Revised Statute 262.850, the undersigned landowner(s) of agricultural				
land, petition the	County Conservation District Board of			
Supervisors in, Ke	ntucky to establish an Agricultural District			
composed of the parcel(s) of land hereinafter described.				
Attached to this Petition is a map(s) produced on an aerial photograph, 7.5-minute quadrangle,				
soil survey or other medium approved by the Kentuc	ely Division of Conservation, at approximately			

Attached to this Petition is a map(s) produced on an aerial photograph, 7.5-minute quadrangle, soil survey, or other medium approved by the Kentucky Division of Conservation, at approximately 1:24,000 scale, showing the boundaries of the proposed Agricultural District. The map also shows the boundaries of the properties within the district owned by the undersigned applicants, and the boundaries of the property owned by the landowners adjacent to the proposed Agricultural District. Boundaries of the proposed Agricultural District, boundaries of properties owned by the applicants, and boundaries of adjacent property owners are clearly marked and easily distinguishable from each other.


PETITIONING LANDOWNERS

Name (Print)	Signature	Mailing Address	Acres Owned
1.			
2.			
3.			
4.			
This Photo		CC BY-NC	

Revised 6/04 Petition to Establish Agricultural District Page 3 of 3

ADJACENT PROPERTY OWNERS - NAMES AND ADDRESSES

Name	Address
1.	
_	
2.	
2	
3.	
4.	
-	



Opposition

- ▶ If a local government has comments or concerns with the ag district, those will be sent along with the petition to the soil and water commission. Additional documentation that may be needed for SWCC
 - Acreage with conservation or AWQ-Plan
 - Prime farmland acreage
 - Land's soil capability class breakdown
 - Other documentation



SWCC's Recommendations

- Certify as submitted
- Certify with modifications
- Deny



District will disperse SWCC's Official Documentation to land owners and local government entities

Recertification

- > 3 months before expiration
 - ▶ PVA for current landowner/maps
 - ► Mail survey to landowner
 - ► Notify local governments
- Same steps for
 - Adding acreage
 - Maintaining acreage
 - Withdrawing acreage (once a Ag District is certified, if land reduces to less than the original 250 acres, it will NOT be de-certified.



AGRICULTURAL DISTRICT PETITION TRACKING FORM

To be Completed by Conservation District: 1. Petition filed in the _____ County Conservation District. 2. Date Petition filed in District Office: 3. Petition File No: 4. Number of Acres in Petition: Number of Landowners: _____ 6. Date Notification Mailed to Fiscal Court: 7. Date Notification Mailed to Regional Planning & Zoning Board: 8. Comments Received by any Local Agency: YES NO (If yes, attach comments.) Conservation District Board's Recommendation & Comments to Commission: Date Board Meeting Held: ___ Recommend approval of petition as submitted. ____ Recommend approval with modifications. ____ Recommend denying petition. (Please attach written justification.) Comments: District Chairman's Signature Date



BRACKEN COUNTY CONSERVATION DISTRICT 218 FRANKFORT STREET P.O. BOX 35

BROOKSVILLE, KY 41004 BCCONSERVATION@WINDSTREAM.NET 606.735.3256

July 22, 2020

Dear	,			
	Agricultural District Records show that you own		is due to be recertifi ne Agricultural Distr	ied. ict.
The following	questionnaire needs to be filled o	out in order for the Agri	icultural District to b	e recertified.
1. Do you wis	sh to keep your farm in the Agric	ultural District?	ves	no
2. Have you s	old any land that was contained i	n the Ag District?	ves	no
		If yes, how n	nany acres?	
3. Have you p	ourchased any land that can be in	cluded in the Ag Distri	ct? <u>yes</u>	no
		If yes, how r	nany acres?	
4. Do you hav	ve any land you want to remove f	rom the Ag District?	<u>ves</u>	_no
		If yes, how i	nany acres?	
5. Is your fam	n still being used mainly for agri	cultural purposes?	ves	no
in compliar	completed an agriculture water quace with the Kentucky Agricultur	e Water Quality Act?	<u>ves</u>	no
	e information is true and correct			
Date:	Landowner Signature:		Acres to be Rece	rtified:
Our rec	you have a	current plan on file wi n expired plan on file v have a plan on file wit	vith our office.	
	ave a current (within the past TH office for instructions.	REE years) Ag Water	Quality Plan on file	with our office,
Please con	mplete and send/drop this ques	tionnaire to/at Bracke 8/14/2020.	en County Conserv	ation District by
If you have	e any questions call (606) 735-32		PO Box 35 Brook	sville. KY 41004

Examples local government notification landowner letter/reminder







Dear Landowner,

It is time to begin preparation for renewing the Agricultural District you are included in. In order for your land to be considered for renewal in the agricultural district, please complete and return the attached form to the Bracken County Conservation District by July 22, 2019. Otherwise it will be assumed that you no longer hold an interest in maintaining a partnership in the agricultural district.

Failure to respond to this survey by the date above could result in your acreage being withdrawn from the agricultural district. If you have any questions, please don't hesitate to contact the office at the number listed above.

We are currently in the process of re-certifying Bracken County's agricultural district #012-01 and 012-05. The Bracken County Conservation District Board plans to recommend to the Kentucky Soil and Water Conservation Commission that these agricultural districts be recertified for an additional 5-year period.

I have enclosed a map of the properties in this district, showing the owners of the individual tracts, along with tract sizes. No changes are being made to the number of acres involved, or the number of member landowners. The only change is that the property that was previously owned by Donohoo Properties, Ltd. is now owned by Jill Donohoo.

KRS 262.850 requires that we notify local government of this pending recertification, and allow thirty (30) days for comments to be received for review by the Conservation District's Board prior to making a final recommendation to the Commission. Please submit any comments to us by Friday, August 17, 2018. If there are no comments, I would appreciate you letting me know as soon as possible.

If you require any additional information, please let me know. Thank you.

Dear Landowner,

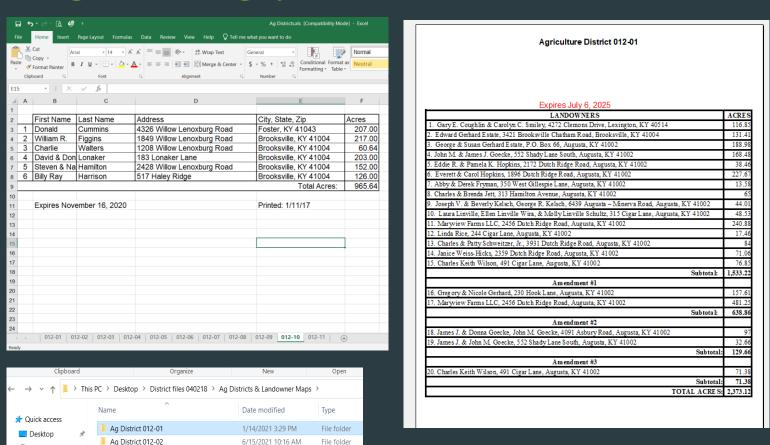
Per the previous correspondence on June 16, 2021, regarding your membership to the Agricultural District 012-02, in order for your land to be considered for renewal in the agricultural district, please complete and return the attached form to the Bracken County Conservation District by July 15, 2021. Otherwise it will be assumed that you no longer hold an interest in maintaining a partnership in the agricultural district.

Failure to respond to this survey by the date above will result in your acreage being withdrawn from the agricultural district and loss of all benefits thereof. If you have any questions, please don't hesitate to contact the office at the number listed above.

"How does it benefit me?"

- Agricultural Districts
 - ► Cannot be annexed
 - ► Cannot be condemned without mitigation
 - ► Taxed at the agricultural rate
 - ► Eligible for deferred assessment costs when water lines are extended
 - Receives additional points when applying for State Cost Share and PACE Program (Purchase of Agricultural Conservation Easements)

Organizing your documentation



Downloads

Documents

Hargett 20-012-211

KACD - KACDE - SE

Pictures

OneDrive

Ag District 012-03

Ag District 012-04

Ag District 012-06

Ag District 012-05

Ag District 012-07

Ag District 012-08

Ag District 012-10

Ag District 012-11

Ag District 012-09

1/14/2021 3:29 PM

File folder

File folder

File folder

File folder File folder

File folder

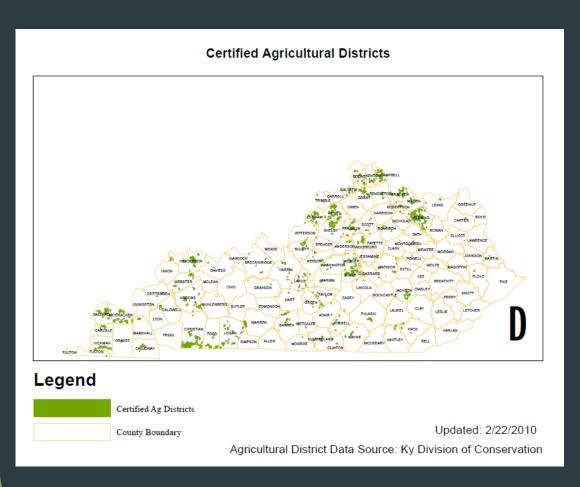
File folder

File folder

File folder

Folders within each Ag District for recertification/amendment by year with landowner correspondence/tracking sheet

Division of Conservation Contact



- Mark Davis
- Sent via conservation@ky.gov
- ▶ 538 Certified Ag District's across the state
- ▶ 465,715 acres
- ▶ 81 counties

Resource for Ag District Forms & Information

