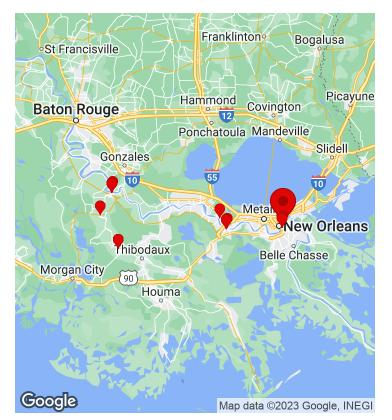
Louisiana Data Collection - Final

Investigation of data points along the Atchalafalya River, Bayou Boeuf, Bayou Lafourche, Bayou Teche and Mississippi River.

June 5, 2022

7/9/2023, 5:04:09 PM UTC



CREATED

④ 6/5/2022, 4:59:32 PM UTC
④ by Monique Rydel

UPDATED

- ⑦ 7/9/2023, 5:04:09 PM UTC
- Sy Monique Rydel

LOCATION

◎ 29.955684, -90.050302





General Report Information

Date	June 5, 2022
River/Body of Water	Mississippi River, Bayou Lafourche
Personnel	Seth Jones, Monique Rydel
Start Time	11:59
End Time	21:39
Travel Method	Land

Weather Information

Air Temperature (f)	
Wind Speed (mph)	
Tides or Currents, if applicable.	

Site Locations (23 Items)

Site Locations - 1. Mississippi River - MISS, 3.2

Way Point Prefix	Mississippi River - MISS
Way Point Number	3.2
Time	11:59
Way Point Description	Porcelain Sign. Crossing. Wire anchoring for cable visible on shoreline.
Is there buried or visible cable at location?	Yes
Are there visible signs indicating a cable crossing?	Yes
Identify what the sign says.	Crossing.
Is the cable(s) Terrestrial, Submarine or Both?	Both
Is lead visible?	No
How many cables are visible?	Evidence of scrapping.

Specific Cable Information (1 Item)

Specific Cable Information - 1.1

Cable #	1
Visible Length (ft)	Scraps



Type of Cable (Power, Telecom, Fiber Optic, Other)	Telecom
Was there a sample collected?	No

Specific Sample Information









Site Locations - 2. Mississippi River - MISS, 3.3

Way Point Prefix	Mississippi River - MISS
Way Point Number	3.3
Time	12:07
Way Point Description	Manhole. Bell Systems x1, plus what appears to be a large vault that would have a splice box inside.
Is there buried or visible cable at location?	N/A
Are there visible signs indicating a cable crossing?	N/A





Site Locations - 3. Mississippi River - MISS, 1.4

Way Point Prefix	Mississippi River - MISS
Way Point Number	1.4
Time	12:22
Way Point Description	Cable comes out of ground. Possible underground vault nearby.
Is there buried or visible cable at location?	Yes



Are there visible signs indicating a cable crossing?	No
Is the cable(s) Terrestrial, Submarine or Both?	Both
Is lead visible?	No
How many cables are visible?	1, Newer cable. Late 60's era.

Specific Cable Information (1 Item)

Specific Cable Information - 1. 1, Late 60's era.

Cable #	1, Late 60's era.
Visible Length (ft)	3
Type of Cable (Power, Telecom, Fiber Optic, Other)	Telecom
Was there a sample collected?	Yes
How many samples collected?	1

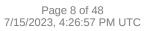
Specific Sample Information (1 Item)

Specific Sample Information - 1. Cable

Type of Sample (Water, Sediment, Cable, Other)	Cable
If more than one cable, what Cable was Sample collected from?	1
Location of Collected Sample	On Cable
Time of Collection	12:38
Sample ID	MISS 1.4 Cable









Louisiana Data Collection - Final



Site Locations - 4. Mississippi River - MISS, 1.5

Way Point Prefix	Mississippi River - MISS
Way Point Number	1.5
Time	12:28
Way Point Description	Sign posts. Come back to this location when the water is lower.
Is there buried or visible cable at location?	N/A
Are there visible signs indicating a cable crossing?	Yes
Identify what the sign says.	Warning Underground cable. Bell repair service.
Site Photos	

Page 9 of 48 7/15/2023, 4:26:57 PM UTC





Site Locations - 5. Mississippi River - MISS, 4.1

Way Point Prefix	Mississippi River - MISS
Way Point Number	4.1
Time	12:35
Way Point Description	Leaded power cable.
Is there buried or visible cable at location?	Yes



Are there visible signs indicating a cable crossing?	No
Is the cable(s) Terrestrial, Submarine or Both?	Both
Is lead visible?	Yes
How many cables are visible?	1

Specific Cable Information (1 Item)

Specific Cable Information - 1. 1

Cable #	1
Visible Length (ft)	10"
Type of Cable (Power, Telecom, Fiber Optic, Other)	Power
Was there a sample collected?	No

Specific Sample Information





Site Locations - 6. Mississippi River - MISS, 2.2

Way Point Prefix	Mississippi River - MISS
Way Point Number	2.2
Time	13:06
Way Point Description	Sign posts.
Is there buried or visible cable at location?	Νο
Are there visible signs indicating a cable crossing?	Yes
Identify what the sign says.	Warning. Underground cable. Bell repairs systems.





Louisiana Data Collection - Final



Site Locations - 7. Mississippi River - MISS, 2.3

Way Point Prefix	Mississippi River - MISS
Way Point Number	2.3
Time	13:18
Way Point Description	Manhole. Bell Systems x1. Buried cable at this location.
Is there buried or visible cable at location?	Yes
Are there visible signs indicating a cable crossing?	No
Is the cable(s) Terrestrial, Submarine or Both?	Buried cable at this location.
Is lead visible?	No
How many cables are visible?	Buried cable at this location.

Specific Cable Information (0 Items)



Site Photos



Site Locations - 8. Mississippi River - MISS, 5.1

Way Point Prefix	Mississippi River - MISS
Way Point Number	5.1
Time	13:47
Way Point Description	Water Intake
Is there buried or visible cable at location?	Yes
Are there visible signs indicating a cable crossing?	N/A
Is the cable(s) Terrestrial, Submarine or Both?	N/A, Water Intake
Is lead visible?	N/A
How many cables are visible?	Water Intake

Specific Cable Information (1 Item)

Specific Cable Information - 1. Water Intake

Cable #	Water Intake
Visible Length (ft)	N/A
Type of Cable (Power, Telecom, Fiber Optic, Other)	N/A
Was there a sample collected?	Yes
How many samples collected?	2

Specific Sample Information (1 Item)



Specific Sample Information - 1. Water

Type of Sample (Water, Sediment, Cable, Other)	Water
If more than one cable, what Cable was Sample collected from?	Water Intake
Location of Collected Sample	Water Intake
Time of Collection	13:51
Sample ID	MISS 5.1 #1 and #2. Duplicate collected.



Louisiana Data Collection - Final



Site Locations - 9. Mississippi River - MISS, 6.1

Way Point Prefix	Mississippi River - MISS
Way Point Number	6.1
Time	13:55
Way Point Description	Water Intake
Is there buried or visible cable at location?	Yes
Are there visible signs indicating a cable crossing?	N/A
Is the cable(s) Terrestrial, Submarine or Both?	N/A
Is lead visible?	N/A
How many cables are visible?	Water Intake

Specific Cable Information (1 Item)

Specific Cable Information - 1. Water Intake

Cable #	Water Intake
Visible Length (ft)	N/A
Type of Cable (Power, Telecom, Fiber Optic, Other)	N/A
Was there a sample collected?	Yes
How many samples collected?	1

Specific Sample Information (1 Item)



Specific Sample Information - 1. Water

Type of Sample (Water, Sediment, Cable, Other)	Water
If more than one cable, what Cable was Sample collected from?	Water Intake
Location of Collected Sample	Water Intake
Time of Collection	14:00
Sample ID	MISS 6.1 #1 and #2. Duplicate collected.









Site Locations - 10. Mississippi River - MISS, 7.1

Way Point Prefix	Mississippi River - MISS
Way Point Number	7.1
Time	15:52
Way Point Description	Water Intake
Is there buried or visible cable at location?	Yes
Are there visible signs indicating a cable crossing?	N/A
Is the cable(s) Terrestrial, Submarine or Both?	N/A
Is lead visible?	N/A
How many cables are visible?	Water Intake

Specific Cable Information (1 Item)

Specific Cable Information - 1. Water Intake

Cable #	Water Intake
Visible Length (ft)	N/A
Type of Cable (Power, Telecom, Fiber Optic, Other)	Water Intake
Was there a sample collected?	Yes
How many samples collected?	1

Specific Sample Information (1 Item)



Specific Sample Information - 1. Water

Type of Sample (Water, Sediment, Cable, Other)	Water
If more than one cable, what Cable was Sample collected from?	Water Intake
Location of Collected Sample	Water Intake
Time of Collection	15:53
Sample ID	MISS 7.1 #1 and #2. Duplicate collected.

Site Photos



Site Locations - 11. Mississippi River - MISS, 8.1

Way Point Prefix	Mississippi River - MISS
Way Point Number	8.1
Time	15:56



Way Point Description	Power Cable.
Is there buried or visible cable at location?	Yes
Are there visible signs indicating a cable crossing?	N/A
Is the cable(s) Terrestrial, Submarine or Both?	Submarine
Is lead visible?	No
How many cables are visible?	1

Specific Cable Information (1 Item)

Specific Cable Information - 1. 1

Cable #	1
Visible Length (ft)	30
Type of Cable (Power, Telecom, Fiber Optic, Other)	Power
Was there a sample collected?	No

Specific Sample Information





Site Locations - 12. Mississippi River - MISS, 9.1

Way Point Prefix	Mississippi River - MISS
Way Point Number	9.1
Time	16:17
Way Point Description	Cables sticking up from ground.
Is there buried or visible cable at location?	Yes



Are there visible signs indicating a cable crossing?	No
Is the cable(s) Terrestrial, Submarine or Both?	Both
Is lead visible?	No
How many cables are visible?	1

Specific Cable Information (1 Item)

Specific Cable Information - 1. 1

Cable #	1
Visible Length (ft)	3
Type of Cable (Power, Telecom, Fiber Optic, Other)	Telecom, Fiber Optic, New
Was there a sample collected?	No

Specific Sample Information









Site Locations - 13. Mississippi River - MISS, 10.1

Way Point Prefix	Mississippi River - MISS
Way Point Number	10.1
Time	16:36
Way Point Description	No visible indications of old cable. No signs. Heavily overgrown.
Is there buried or visible cable at location?	No
Are there visible signs indicating a cable crossing?	No







Site Locations - 14. Mississippi River - MISS, 11.1

Way Point Prefix	Mississippi River - MISS
Way Point Number	11.1
Time	16:45
Way Point Description	Velero/Shell Refinery. No access. They seem to be installing new fiber optic in this area.
Is there buried or visible cable at location?	N/A
Are there visible signs indicating a cable crossing?	N/A

Site Photos



Site Locations - 15. Mississippi River - MISS, 12.1

Way Point Prefix	Mississippi River - MISS
Way Point Number	12.1



Time	18:57
Way Point Description	Old telephone pole with large lead splice box.
Is there buried or visible cable at location?	Yes
Are there visible signs indicating a cable crossing?	No
Is the cable(s) Terrestrial, Submarine or Both?	Both
Is lead visible?	Yes
How many cables are visible?	3

Specific Cable Information (3 Items)

Specific Cable Information - 1.1

Cable #	1
Visible Length (ft)	3
Type of Cable (Power, Telecom, Fiber Optic, Other)	Telecom
Was there a sample collected?	Yes
How many samples collected?	2

Specific Sample Information (2 Items)

Specific Sample Information - 1. Sediment

Type of Sample (Water, Sediment, Cable, Other)	Sediment
If more than one cable, what Cable was Sample collected from?	1
Location of Collected Sample	On Cable
Time of Collection	19:01
Sample ID	MISS 12.1 Sediment

Specific Sample Information - 2. Lead

Type of Sample (Water, Sediment, Cable, Other)	Lead
If more than one cable, what Cable was Sample collected from?	1
Location of Collected Sample	On Cable
Time of Collection	19:01



Sample ID

MISS 12.1 Lead

Specific Cable Information - 2.2

Cable #	2
Visible Length (ft)	3
Type of Cable (Power, Telecom, Fiber Optic, Other)	Telecom, Leaded cable going into splice box. 10" diameter, 3' tall with 1/4" thick lead splice box. There is still air pressure in the lines and new tubing hooked up.
Was there a sample collected?	No

Specific Sample Information


Specific Cable Information - 3. 3	
Cable #	3
Visible Length (ft)	3
Type of Cable (Power, Telecom, Fiber Optic, Other)	Telecom, 1970s plastic sheathed, non leaded.
Was there a sample collected?	No

Specific Sample Information











Louisiana Data Collection - Final



Site Locations - 16. Mississippi River - MISS, 12.2

Way Point Prefix	Mississippi River - MISS
Way Point Number	12.2
Time	19:19
Way Point Description	Shoreline. No visible cable.
Is there buried or visible cable at location?	No
Are there visible signs indicating a cable crossing?	No

Site Photos



Site Locations - 17. Mississippi River - MISS, 13.1

Way Point Prefix	Mississippi River - MISS
Way Point Number	13.1



Time	19:23
Way Point Description	Water Intake
Is there buried or visible cable at location?	Yes
Are there visible signs indicating a cable crossing?	N/A
Is the cable(s) Terrestrial, Submarine or Both?	Submarine, Water Intake
Is lead visible?	N/A
How many cables are visible?	Water Intake

Specific Cable Information (1 Item)

Specific Cable Information - 1. Water Intake

Cable #	Water Intake
Visible Length (ft)	N/A
Type of Cable (Power, Telecom, Fiber Optic, Other)	Water Intake
Was there a sample collected?	Yes
How many samples collected?	2

Specific Sample Information (1 Item)

Specific Sample Information - 1. Water

Type of Sample (Water, Sediment, Cable, Other)	Water
If more than one cable, what Cable was Sample collected from?	N/A
Location of Collected Sample	Water Intake
Time of Collection	19:25
Sample ID	MISS 13.1 #1 and #2. Duplicate collected.





Site Locations - 18. Mississippi River - MISS, 14.1

Way Point Prefix	Mississippi River - MISS
Way Point Number	14.1
Time	19:29
Way Point Description	Old telephone pole.
Is there buried or visible cable at location?	N/A
Are there visible signs indicating a cable crossing?	Yes
Identify what the sign says.	Pipeline crossing.





Site Locations - 19. Mississippi River - MISS, 12.3

Way Point Prefix	Mississippi River - MISS
Way Point Number	12.3
Time	19:31
Way Point Description	Old telephone pole with splice box and cable.
Is there buried or visible cable at location?	Yes
Are there visible signs indicating a cable crossing?	No
Is the cable(s) Terrestrial, Submarine or Both?	Both
Is lead visible?	Yes
How many cables are visible?	5

Specific Cable Information (1 Item)

Specific Cable Information - 1. 1, 2, 3, 4, 5

Cable #	1, 2, 3, 4, 5
Visible Length (ft)	4
Type of Cable (Power, Telecom, Fiber Optic, Other)	Telecom, Splice Box
Was there a sample collected?	Yes
How many samples collected?	2

Specific Sample Information (2 Items)



Specific Sample Information - 1. Sediment

Type of Sample (Water, Sediment, Cable, Other)	Sediment
If more than one cable, what Cable was Sample collected from?	1, 2, 3, 4, and 5
Location of Collected Sample	On Cable
Time of Collection	19:38
Sample ID	MISS 12.3 Sediment


Specific Sample Information - 2. Lead

Type of Sample (Water, Sediment, Cable, Other)	Lead
If more than one cable, what Cable was Sample collected from?	1, 2, 3, 4, and 5
Location of Collected Sample	From splice box.
Time of Collection	19:39
Sample ID	MISS 12.3 Lead









Site Locations - 20. Mississippi River - MISS, 12.4

Way Point Prefix	Mississippi River - MISS
Way Point Number	12.4
Time	19:44



Way Point Description	Old telephone pole. Visible cable.
Is there buried or visible cable at location?	Yes
Are there visible signs indicating a cable crossing?	No
Is the cable(s) Terrestrial, Submarine or Both?	Both
Is lead visible?	Yes
How many cables are visible?	1

Specific Cable Information (1 Item)

Specific Cable Information - 1. 1

Cable #	1
Visible Length (ft)	6"
Type of Cable (Power, Telecom, Fiber Optic, Other)	Telecom, 1970's. Plastic sheathing. 3 samples collected. (SLO). Application crashed and did not save data for MISS 12.4 Cable.
Was there a sample collected?	Yes
How many samples collected?	3

Specific Sample Information (2 Items)

Specific Sample Information - 1. Lead

Type of Sample (Water, Sediment, Cable, Other)	Lead
If more than one cable, what Cable was Sample collected from?	1
Location of Collected Sample	On Cable
Time of Collection	19:46
Sample ID	MISS 12.4 Lead

Specific Sample Information - 2. Sediment

Type of Sample (Water, Sediment, Cable, Other)	Sediment
If more than one cable, what Cable was Sample collected from?	1
Location of Collected Sample	On Cable
Time of Collection	21:22






Sample ID

MISS 12.4 Sediment

Site Photos









Site Locations - 21. Bayou Laforche - BL, 1.1

Way Point Prefix	Bayou Laforche - BL
Way Point Number	1.1
Time	20:24
Way Point Description	Negative site at permitted GPS location. Heavy vegetation. Further investigation needed to identify 1930s bridge location.
Is there buried or visible cable at location?	No
Are there visible signs indicating a cable crossing?	No

Site Photos



Site Locations - 22. Bayou Laforche - BL, 2.1

Way Point Prefix	Bayou Laforche - BL	Bayou Laforche - BL		
Way Point Number	2.1			
	Page 42 of 48	Fulcrum		



Time	20:48
Way Point Description	Old telephone pole.
Is there buried or visible cable at location?	Yes
Are there visible signs indicating a cable crossing?	Yes
Identify what the sign says.	Markers for Bell Underground Cables.
Is the cable(s) Terrestrial, Submarine or Both?	Submarine
Is lead visible?	Yes
How many cables are visible?	1

Specific Cable Information (1 Item)

Specific Cable Information - 1. 1

Cable #	1
Visible Length (ft)	2
Type of Cable (Power, Telecom, Fiber Optic, Other)	Telecom, Lead
Was there a sample collected?	Yes
How many samples collected?	1

Specific Sample Information (1 Item)

Specific Sample Information - 1. Water

Type of Sample (Water, Sediment, Cable, Other)	, Water		
If more than one cable, what Cable was Sample collected from?	1		
Location of Collected Sample	Midwater above cable location		
Time of Collection	21:17		
Sample ID	BL 2.1 #1 and #2. Duplicate collected		

Site Photos







Louisiana Data Collection - Final



Site Locations - 23. Bayou Laforche - BL, 2.2

Way Point Prefix	Bayou Laforche - BL
Way Point Number	2.2
Time	20:54
Way Point Description	Old telephone pole. Bell underground cable markers.
Is there buried or visible cable at location?	Yes
Are there visible signs indicating a cable crossing?	Yes
Identify what the sign says.	Bell Underground cable markers
Is the cable(s) Terrestrial, Submarine or Both?	Both
Is lead visible?	N/A
How many cables are visible?	N/A

Specific Cable Information (1 Item)

Specific Cable Information - 1. N/A

Cable #	N/A
Visible Length (ft)	N/A
Type of Cable (Power, Telecom, Fi Optic, Other)	ber Telecom
Was there a sample collected?	Yes
How many samples collected?	

Specific Sample Information (1 Item)



Specific Sample Information - 1. Water

Type of Sample (Water, Sediment, Cable, Other)	Water
If more than one cable, what Cable was Sample collected from?	N/A
Location of Collected Sample	Cable conduit full of water.
Time of Collection	21:02
Sample ID	BL 2.2 #1 and #2. Duplicate collected.

Site Photos









