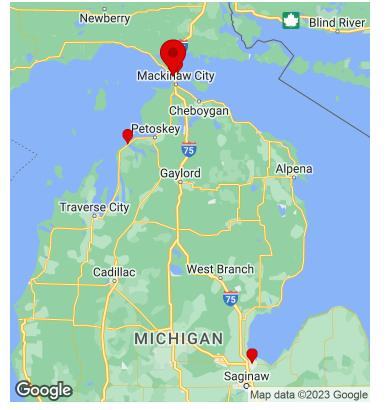
Michigan Data Collection - Final

Investigation of data points along Lake Huron (Saginaw River), Back River, Lake Michigan, Straits of Mackinac, Detroit River, and St. Clair River.

July 26, 2022

7/9/2023, 4:30:52 PM UTC



CREATED

7/26/2022, 11:53:59 AM UTC
by Monique Rydel

UPDATED

- ④ 7/9/2023, 4:30:52 PM UTC
- Solution State (Section 2) by Monique Rydel

LOCATION

◎ 45.840459, -84.757126





General Report Information

| Date | July 26, 2022 |
|---------------------|--|
| River/Body of Water | Lake Michigan, Straits of Mackinac, Lake Huron (Saginaw Bay) |
| Personnel | Seth Jones, Monique Rydel, Susan Pulliam |
| Start Time | 07:54 |
| Travel Method | Land, Boat |

Weather Information

| Air Temperature (c) | 16.2 |
|---------------------|------|
| Wind Speed (mph) | 3.8 |

Site Locations (14 Items)

Site Locations - 1. Straits of Mackinac - SM, 6

Weather

| Air Temperature (c) | 16.2 |
|--|--------------------------|
| Weather Condition | Sunny |
| Wind Speed (mph) | 3.8 |
| Humidity (%) | 100 |
| Precipitation (mm) | 0 |
| Way Point Prefix | Straits of Mackinac - SM |
| Way Point Number | 6 |
| Time at Way Point | 07:54 |
| Way Point Description | Telephone pole |
| Are there visible signs indicating a cable crossing? | No |
| Is there buried or visible cable at location? | No |





Site Locations - 2. Straits of Mackinac - SM, 6.1

| Air Temperature (c) | 16.2 |
|---|---|
| Weather Condition | Sunny |
| Wind Speed (mph) | 3.8 |
| Humidity (%) | 100 |
| Precipitation (mm) | 0 |
| Way Point Prefix | Straits of Mackinac - SM |
| Way Point Number | 6.1 |
| Time at Way Point | 08:00 |
| Way Point Description | 2 Cut Posts. Possible site for sign. Many, seemingly random ATT Fiber Optic posts around the site. Many old telephone posts, cut with Private Property and No Camping Signs. All observations from this site were made from public access roads. This site warrants furthe investigation. |
| Are there visible signs indicating a cable crossing? | No |
| Is there buried or visible cable at location? | No |









Site Locations - 3. Straits of Mackinac - SM, 7

Weather

| Air Temperature (c) | 16.5 |
|--|---|
| Weather Condition | Sunny |
| Wind Speed (mph) | 5.6 |
| Humidity (%) | 99 |
| Precipitation (mm) | 0 |
| Way Point Prefix | Straits of Mackinac - SM |
| Way Point Number | 7 |
| Time at Way Point | 08:15 |
| Way Point Description | Point where cables come to land for power and cable. Crossing from mainland to Mackinad Island. |
| Are there visible signs indicating a cable crossing? | No |
| Is there buried or visible cable at location? | No |



Site Locations - 4. Lake Michigan - LM, 1

Weather

| Air Temperature (c) | 20.6 |
|--|--|
| Weather Condition | Partly cloudy |
| Wind Speed (mph) | 2.2 |
| Humidity (%) | 74 |
| Precipitation (mm) | 0 |
| Way Point Prefix | Lake Michigan - LM |
| Way Point Number | 1 |
| Time at Way Point | 10:29 |
| Way Point Description | Manhole, Bell System, Round Lake Channel |
| Are there visible signs indicating a cable crossing? | No |
| Is there buried or visible cable at location? | Νο |

Site Photos



Site Locations - 5. Lake Michigan - LM, 2

| Weather | | |
|---------------------|---------------|--|
| Air Temperature (c) | 22.7 | |
| Weather Condition | Partly cloudy | |
| Wind Speed (mph) | 5.6 | |





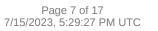
| Humidity (%) | 58 |
|--|--|
| Precipitation (mm) | 0 |
| Way Point Prefix | Lake Michigan - LM |
| Way Point Number | 2 |
| Time at Way Point | 10:58 |
| Way Point Description | Manhole, Bell System, Round Lake Channel |
| Are there visible signs indicating a cable crossing? | No |
| Is there buried or visible cable at location? | No |

Site Photos



Site Locations - 6. Lake Huron (Saginaw River) - LH, 1

| Air Temperature (c) | 24.6 |
|--|--|
| Weather Condition | Partly cloudy |
| Wind Speed (mph) | 2.2 |
| Humidity (%) | 42 |
| Precipitation (mm) | 0 |
| Way Point Prefix | Lake Huron (Saginaw River) - LH |
| Way Point Number | 1 |
| Time at Way Point | 15:58 |
| Way Point Description | Manhole, Bell System x1, AT&T x1, AT&T Vault |
| Are there visible signs indicating a cable crossing? | No |





Is there buried or visible cable at location?

Site Photos



Site Locations - 7. Lake Huron (Saginaw River) - LH, 1.1

No

Weather

| Air Temperature (c) | 24.6 |
|--|---------------------------------|
| Weather Condition | Partly cloudy |
| Wind Speed (mph) | 2.2 |
| Humidity (%) | 42 |
| Precipitation (mm) | 0 |
| Way Point Prefix | Lake Huron (Saginaw River) - LH |
| Way Point Number | 1.1 |
| Time at Way Point | 15:59 |
| Way Point Description | Manhole, Bell Systems |
| Are there visible signs indicating a cable crossing? | No |
| Is there buried or visible cable at location? | No |





Site Locations - 8. Lake Huron (Saginaw River) - LH, 1.2

Weather

| Air Temperature (c) | 24.6 |
|--|---|
| Weather Condition | Partly cloudy |
| Wind Speed (mph) | 2.2 |
| Humidity (%) | 42 |
| Precipitation (mm) | 0 |
| Way Point Prefix | Lake Huron (Saginaw River) - LH |
| Way Point Number | 1.2 |
| Time at Way Point | 16:01 |
| Way Point Description | Manhole, Bell System x3, Saginaw River. Buried Cables at this location. |
| Are there visible signs indicating a cable crossing? | No |
| Is there buried or visible cable at location? | Yes |
| How many cables are visible? | Buried Cables at this location. |
| Is lead visible? | No |

Specific Cable Information (0 Items)





Site Locations - 9. Lake Huron (Saginaw River) - LH, 2

| Air Temperature (c) | 24.6 |
|--|---------------------------------|
| Weather Condition | Partly cloudy |
| Wind Speed (mph) | 2.2 |
| Humidity (%) | 42 |
| Precipitation (mm) | 0 |
| Way Point Prefix | Lake Huron (Saginaw River) - LH |
| Way Point Number | 2 |
| Time at Way Point | 16:28 |
| Way Point Description | Manhole, Bell System x1 |
| Are there visible signs indicating a cable crossing? | No |



Is there buried or visible cable at location?



Site Locations - 10. Lake Huron (Saginaw River) - LH, 2.1

No

Weather

| Air Temperature (c) | 24.6 |
|--|---|
| Weather Condition | Partly cloudy |
| Wind Speed (mph) | 3.8 |
| Humidity (%) | 48 |
| Precipitation (mm) | 0 |
| Way Point Prefix | Lake Huron (Saginaw River) - LH |
| Way Point Number | 2.1 |
| Time at Way Point | 16:30 |
| Way Point Description | Manhole, Bell System x1. Buried Cable at this location. |
| Are there visible signs indicating a cable crossing? | No |
| Is there buried or visible cable at location? | Yes |
| How many cables are visible? | Buried Cable at this location. |
| Is lead visible? | No |

Specific Cable Information





Site Locations - 11. Lake Huron (Saginaw River) - LH, 2.2

Weather

| Air Temperature (c) | 24.6 |
|--|---|
| Weather Condition | Partly cloudy |
| Wind Speed (mph) | 3.8 |
| Humidity (%) | 48 |
| Precipitation (mm) | 0 |
| Way Point Prefix | Lake Huron (Saginaw River) - LH |
| Way Point Number | 2.2 |
| Time at Way Point | 16:31 |
| Way Point Description | Conduit route. Old air, lead test line. |
| Are there visible signs indicating a cable crossing? | No |
| Is there buried or visible cable at location? | No |








Site Locations - 12. Lake Huron (Saginaw River) - LH, 2.3

Weather

| Air Temperature (c) | 24.6 |
|--|--|
| Weather Condition | Partly cloudy |
| Wind Speed (mph) | 2.2 |
| Humidity (%) | 42 |
| Precipitation (mm) | 0 |
| Way Point Prefix | Lake Huron (Saginaw River) - LH |
| Way Point Number | 2.3 |
| Time at Way Point | 17:13 |
| Way Point Description | The end of this building air/lead test line. ATT tag at box. |
| Are there visible signs indicating a cable crossing? | No |
| Is there buried or visible cable at location? | No |







Site Locations - 13. Lake Huron (Saginaw River) - LH, 1.3

Weather

| Air Temperature (c) | 24.5 |
|--|---------------------------------|
| Weather Condition | Partly cloudy |
| Wind Speed (mph) | 2.2 |
| Humidity (%) | 39 |
| Precipitation (mm) | 0 |
| Way Point Prefix | Lake Huron (Saginaw River) - LH |
| Way Point Number | 1.3 |
| Time at Way Point | 17:18 |
| Way Point Description | Manhole, Bell System x1 |
| Are there visible signs indicating a cable crossing? | No |
| Is there buried or visible cable at location? | No |

Site Photos



Site Locations - 14. Lake Huron (Saginaw River) - LH, 1.4

| Air Temperature (c) | 26 |
|---------------------|---------------|
| Weather Condition | Partly cloudy |
| Wind Speed (mph) | 2.2 |
| Humidity (%) | 39 |



| 0 |
|---------------------------------|
| Lake Huron (Saginaw River) - LH |
| 1.4 |
| 18:19 |
| Manhole, Bell System x3 |
| No |
| Yes |
| Buried Cable at this location. |
| No |
| |

Specific Cable Information (0 Items)

