RIO GRANDE DIVERSION INFRASTRUCTURE INVENTORY

Structure Name: DEL NORTE TOWN D				
Reported By: Daniel Boyes				
Date : May 7, 2019				
Headgate Location:	Latitude 37.68075	Longitude -106.37208333	3	
Headgate Type: Manually operated 2' wide steel slide gate				
Headgate A □ Condition: B □ C □ D □ F ⊠		ind A □ dition: B □ C ⊠ D □ F □	River Miles from New Mexico State Line (Point of Diversion): 103.09 mi	Structure Yes ⊠ Submerged: No □
Repair(s) or Improvement(s) Completed Since 2006: None Structure Description: This structure shares a diversion with the Dyer Ditch. After passing the Dyer headgate, the channel merges with Pinos Creek and passes two overflow channels before reaching the Del Norte Town Ditch headgate (see aerial image in report card). During high flows, this ditch can also receive water from Pinos Creek. Water not diverted by the Dyer Ditch remains in the overflow channel, which merges with Pinos Creek. Both the diversion dam and headgate are aging and function poorly. At low flows, the ditch is unable to divert its full decree.				
Repair(s) or Improvement(s) Currently Needed: The Technical Advisory Team (TAT) recommends replacing the existing diversion and headgate and removing an old headgate, which is located just downstream of the main headgate. These improvements would enhance the overall function of this ditch. See Dyer Ditch for a description of the emergency overflow channel near this structure.				
bank just downstr bank and flow alo of the Rio Grande	eam of the culvert ng the high flow ch	that will allow rivnannel. The high This is an emerg	27. There is a depressed a ver flows of greater than 50 flow channel flows back to ency overflow measure to	000 cfs to overtop the other than the other townstream
Notes:				

Estimated Range of Cost: Medium

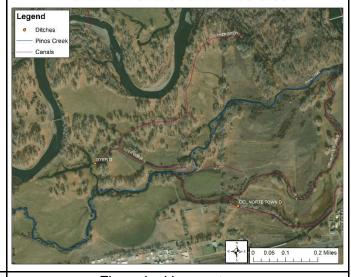




Point of diversion, headgate on Rio Grande



Aerial view of ditch and Pinos Creek



Old headgate



Flume looking upstream

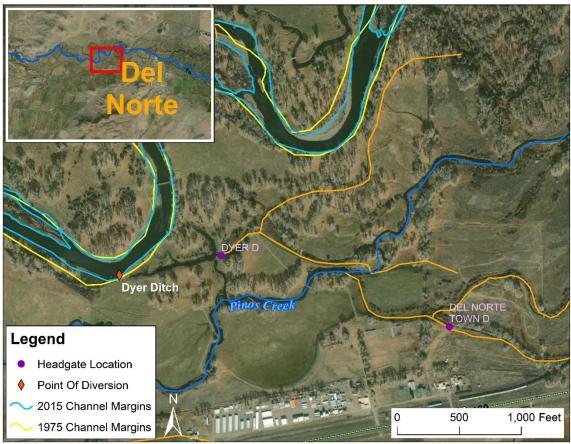


RIO GRANDE DIVERSION INFRASTRUCTURE INVENTORY

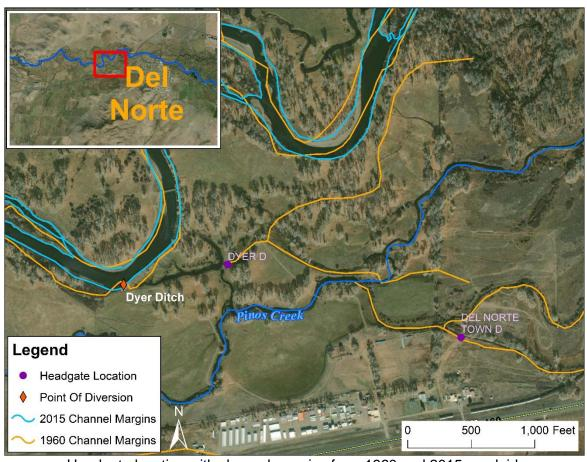
DEL NORTE TOWN DITCH

PHOTO LOG

Rio Grande Stream Management Plan



Map of Del Norte Town Ditch relative to Dyer Ditch and Pinos Creek. 1975 and 2015 channel margins are also shown.



Headgate location with channel margins from 1960 and 2015 overlaid.