

SCOTT HANLON

Commercial Realtor 404.558.0596 shanlonppg@gmail.com

POWELL PROPERTY GROUP, INC

343 Dahlonega Street, Suite A Cumming, GA 30040 commercial400.com

2435 FRIENDSHIP CIRCLE

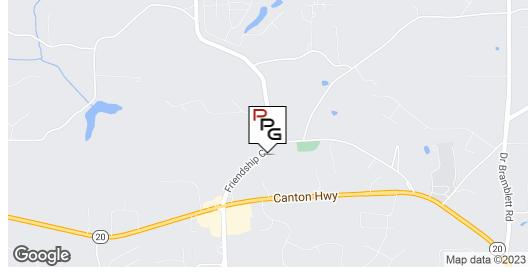
Land: CUMMING, GA 30028



CUMMING, GA 30028







OFFERING SUMMARY

Sale Price:	\$3,509,450 18.97 Acres	
Lot Size:		
Price / Acre:	\$185,000	

PROPERTY OVERVIEW

Prime acreage in bustling Cumming, Georgia. Right northwest of Downtown Cumming, perfect for a residential development on sewer. Multiple access points and frontage along Canton Hwy/Hwy 20.

LOCATION OVERVIEW

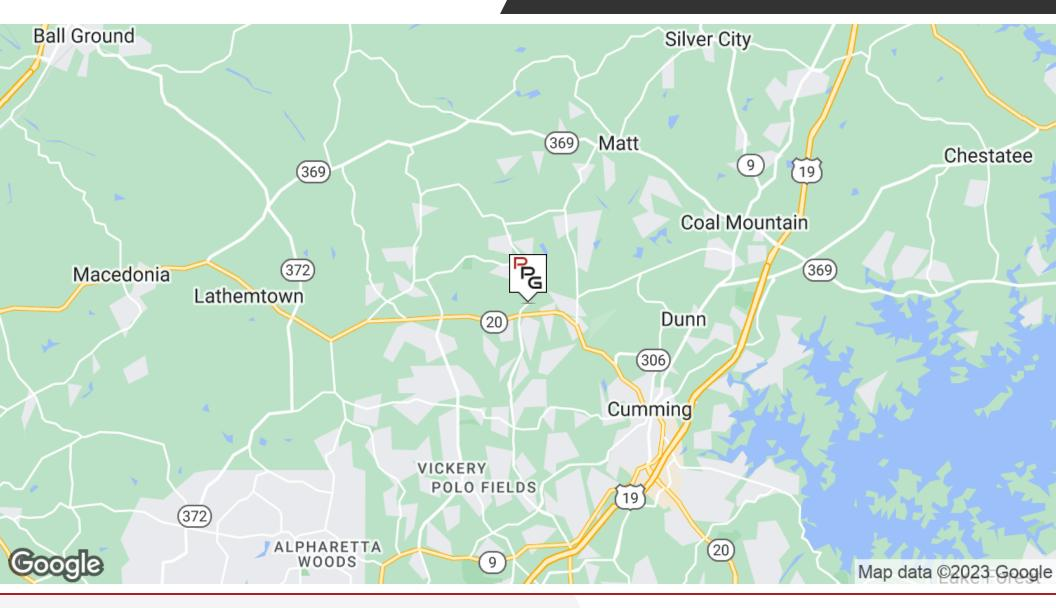
Northwest of Downtown Cumming off of Highway 20, Canton Highway. Turn at the intersection of Bethelview Road, going north on to Friendship Circle.

PROPERTY HIGHLIGHTS

- Frontage on GA 20, Friendship Circle and Hurt Bridge Road.
- North Lot- 3.3 +/- acres
- Middle Lot- .85 +/- acres
- South Lot- 14.82 +/- acres

CUMMING, GA 30028





SCOTT HANLON

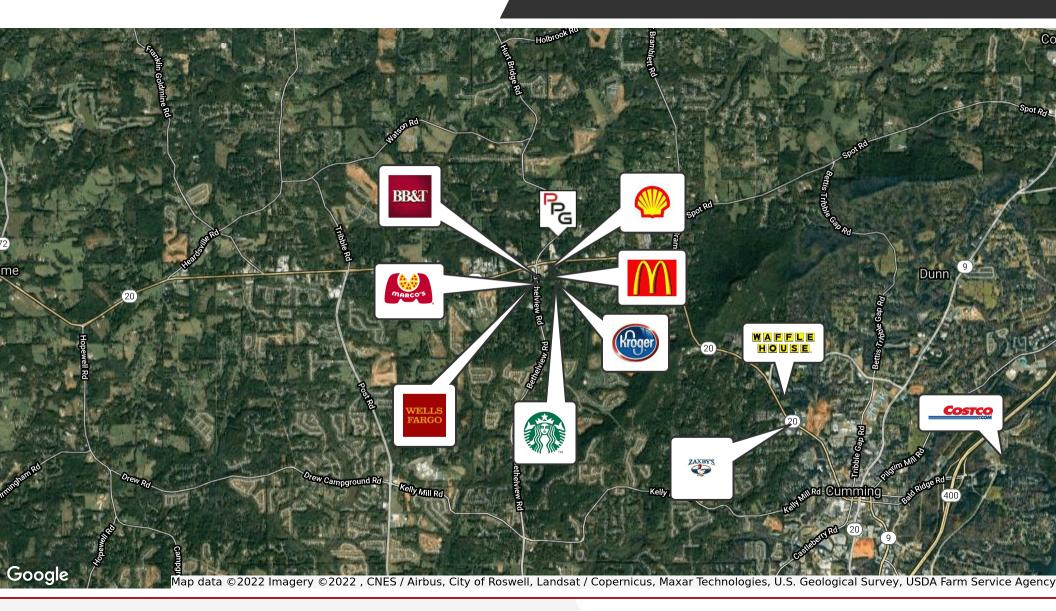
Commercial Realtor 404.558.0596 shanlonppg@gmail.com

POWELL PROPERTY GROUP, INC

343 Dahlonega Street, Suite A, Cumming, GA 30040 404.558.0596 commercial400.com

CUMMING, GA 30028





Commercial Realtor 404.558.0596 shanlonppg@gmail.com

POWELL PROPERTY GROUP, INC

CUMMING, GA 30028



POPULATION	1 MILE	5 MILES	10 MILES
Total Population	2,036	55,405	172,128
Average Age	34.3	35.5	36.5
Average Age (Male)	35.3	34.8	36.0
Average Age (Female)	33.7	36.4	37.0
HOUSEHOLDS & INCOME	1 MILE	5 MILES	10 MILES
Total Households	668	18,859	58,525
# of Persons per HH	668 3.0	18,859	58,525 2.9
		•	•
# of Persons per HH	3.0	2.9	2.9

^{*} Demographic data derived from 2020 ACS - US Census

