

MARICOPA SOLAR AND STORAGE PROJECT

Major Comprehensive Plan Amendment No. CPA2020002

VIRTUAL PUBLIC MEETING

Thursday, September 10, 2020



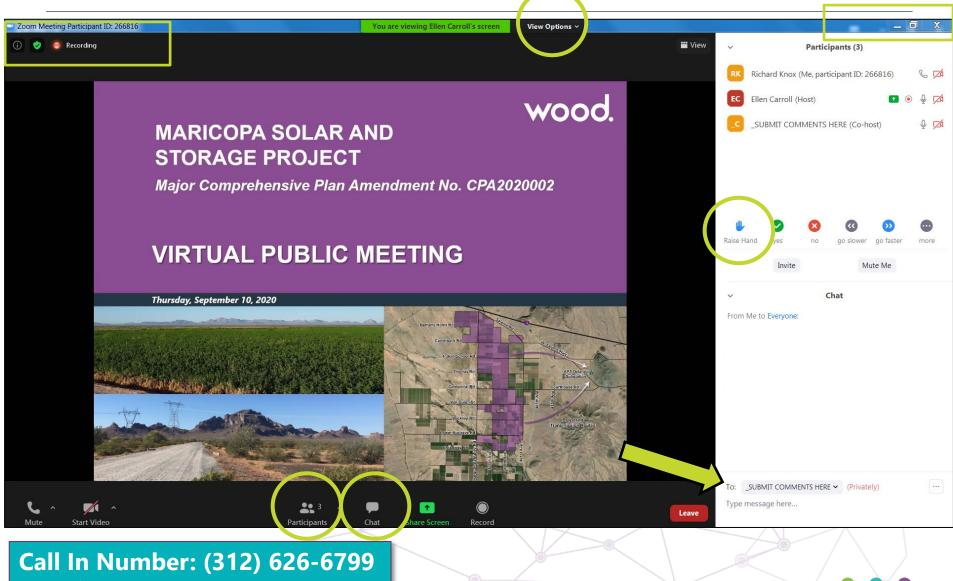
Welcome

- Call in number if you're unable to use a computer microphone or audio:
 - -Phone No: (312) 626-6799
 - -Meeting ID: 946 3621 9661
- Please keep your microphones on mute while presenter is speaking.
- Please note: This meeting will be recorded.

20

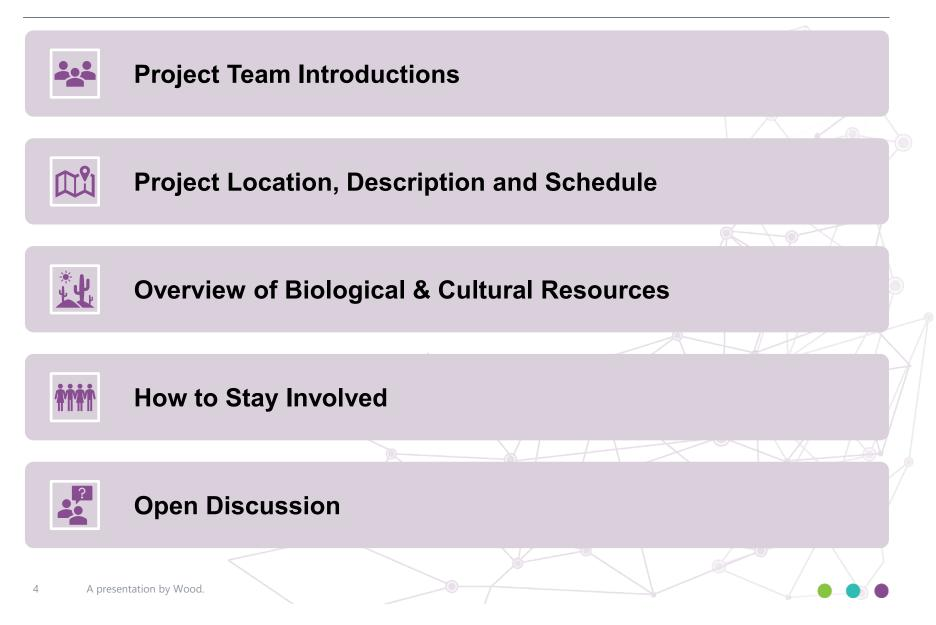
- How we're handling questions:
 - -Type questions in the chat! They are private and go directly to the hosts. We'll read them during the Open Discussion session at the end of the presentation.
 - –Don't want to use the chat? Save your question for the Open Discussion, raise your hand and we'll call on you!

Familiarize yourself with Zoom



Meeting ID: 946 3621 9661





PROJECT TEAM INTRODUCTIONS



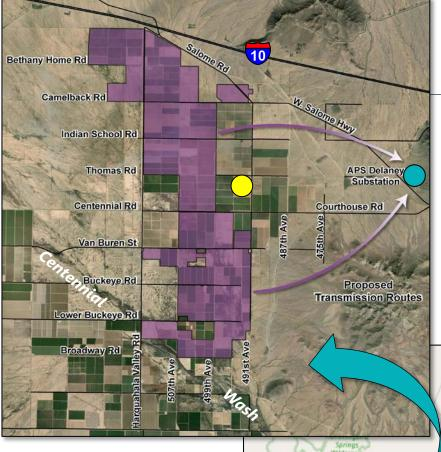
Project Team Introductions

Ellwood Land Holdings, LLC. Team (Developer and Applicant)

Wood Team (Applicant's Consultant of Record)

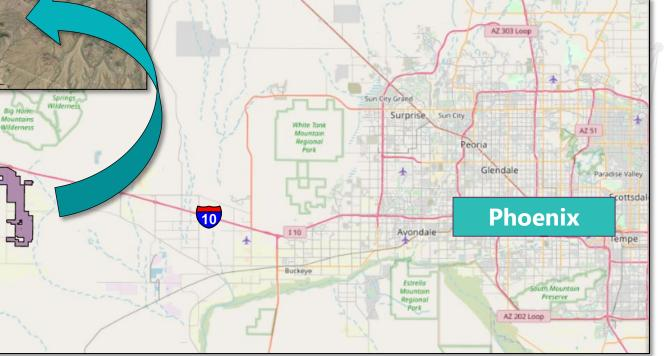
PROJECT LOCATION, DESCRIPTION AND SCHEDULE





Project Location

- Approximately 60 miles west of downtown Phoenix, Arizona
- Unincorporated Maricopa County on private land
- Bounded by Interstate 10 on the north and Centennial Wash on the south



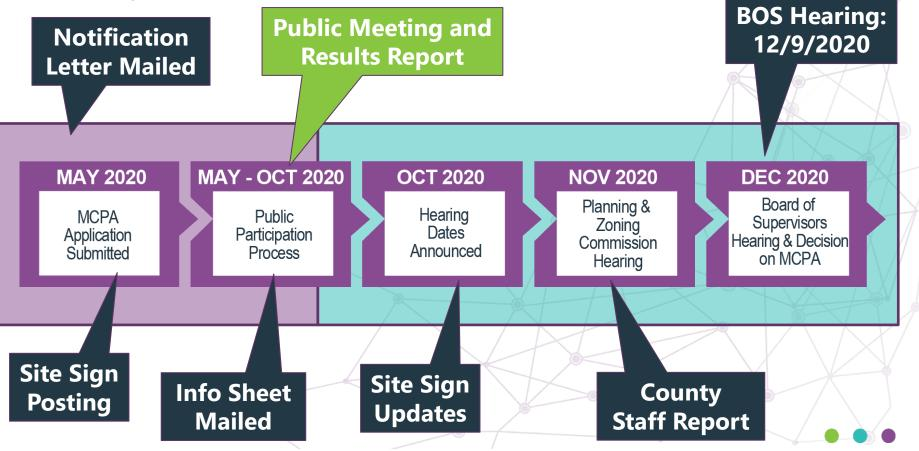
Project Description

- On approximately 11,500 acres of predominately agricultural land
- Phased approach with construction beginning in 2023-2024 and ending by 2027
- Up to 2,000-megawatt photovoltaic solar array utilizing single-axis tracking that includes battery storage
- Up to 10 miles of transmission line to interconnect with the APS Delaney Substation to the east OR interconnecting at the Harquahala Power Plant (adjacent to the solar array)



Regulatory Approvals and Schedule

 Major Comprehensive Plan Amendment (*Current effort*), Zone Overlay with Specific Plan of Development (*Future effort*), and Certificate of Environmental Compatibility (*Future effort*)



OVERVIEW OF BIOLOGICAL AND CULTURAL RESOURCES



Biological Resources

- Overview of ecological setting
- Federally listed species
- Species of concern
- Agency coordination
- Surface water and wetlands
- Mitigation measures / Best Management Practices







Cultural Resources

- Tribal heritage sites
- Historical Euro-American settlement
- Agency coordination
- Class II Sample Survey
- Mitigation measures / Best Management Practices





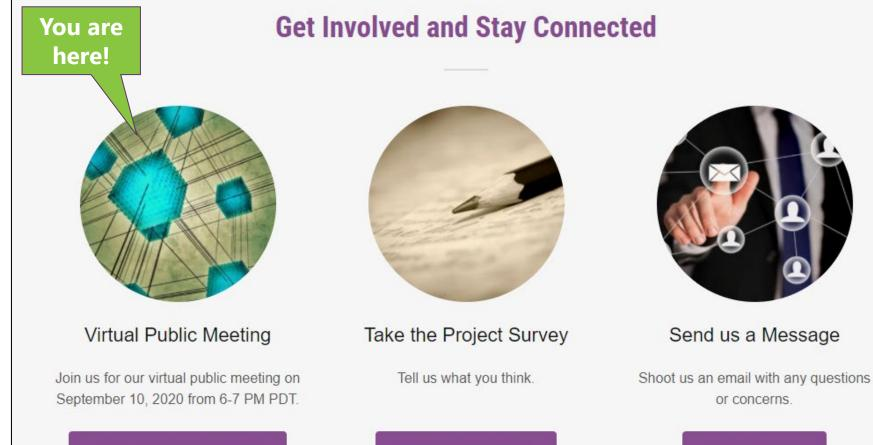
HOW TO STAY INVOLVED



How to Stay Involved

CONTACT US

- Ask a question in the chat!
- Visit our website: www.maricopasolarandstorageproject.com



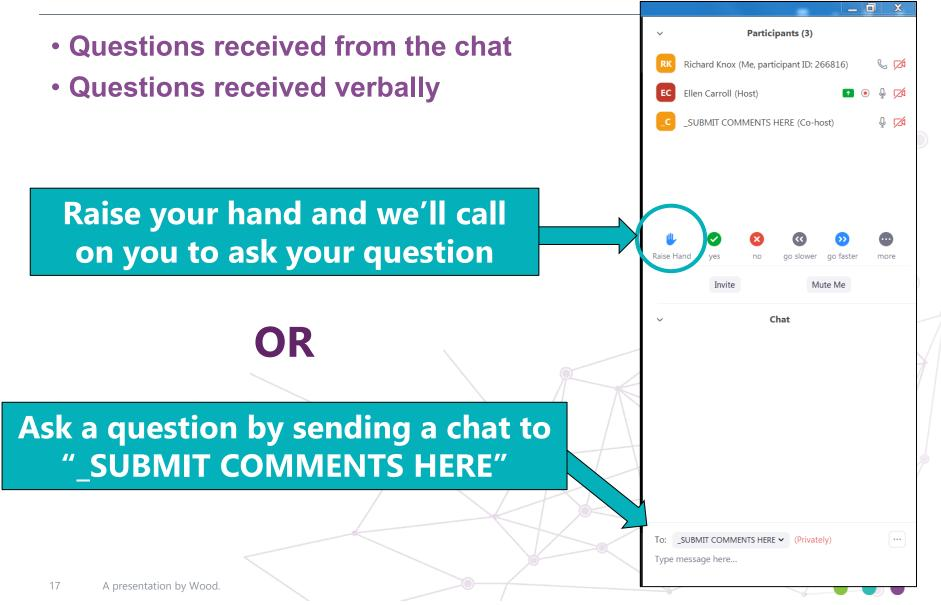
MEETING INFORMATION

PROJECT SURVEY

OPEN DISCUSSION







THANK YOU!

Come visit us at: www.maricopasolarandstorageproject.com or email us at MSSP@woodplc.com

