

Slocan Forest Products Ltd.

Red Rock
Visual Impact Assessment
CP194 Blocks 8 and 17
May 3, 2000





Photo 1. Spur Valley, 800m north of Viewpoint 26/5/97



Photo 2. From Cauliflower Tree 26/5/97




Photo 3. From Brisco Charlais Farm 26/5/97



Photo 4. From Brisco Charlais Farm 26/5/97

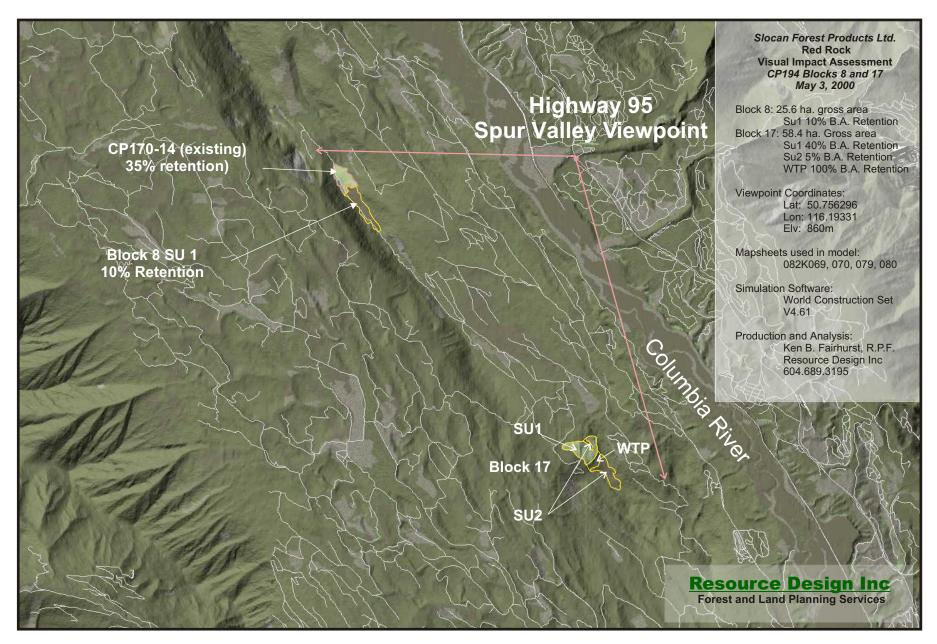


Image 1. Key map generated from computer model (60 degree field of view, 20 km. altitude).

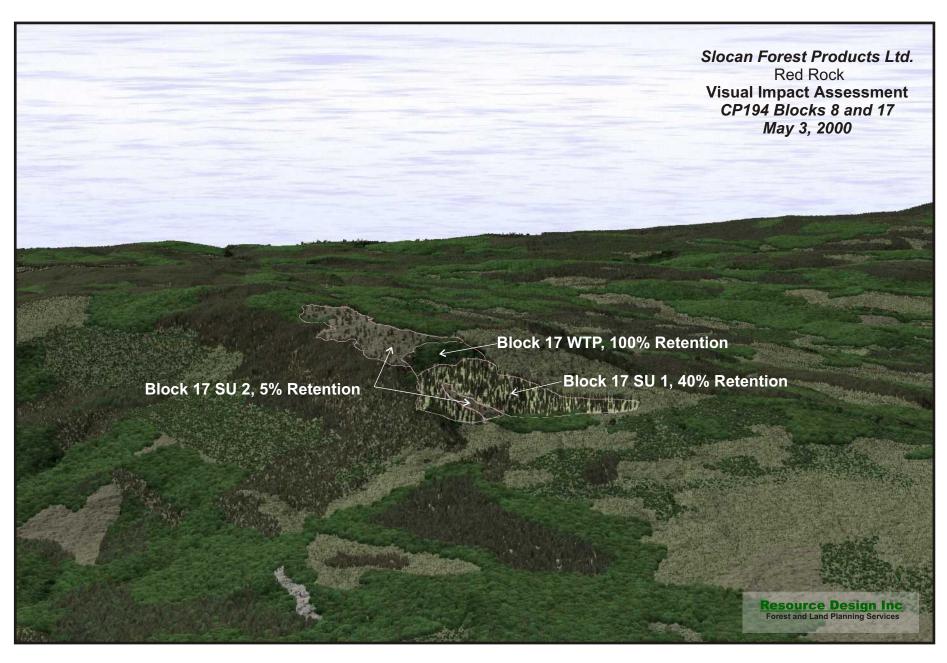


Image 5. Aerial Oblique View to CP 194 Block 17, from 2.86 km altitude above Viewpoint. 25 degree FOV, 180 degree azimuth, 8.25 km. distance.

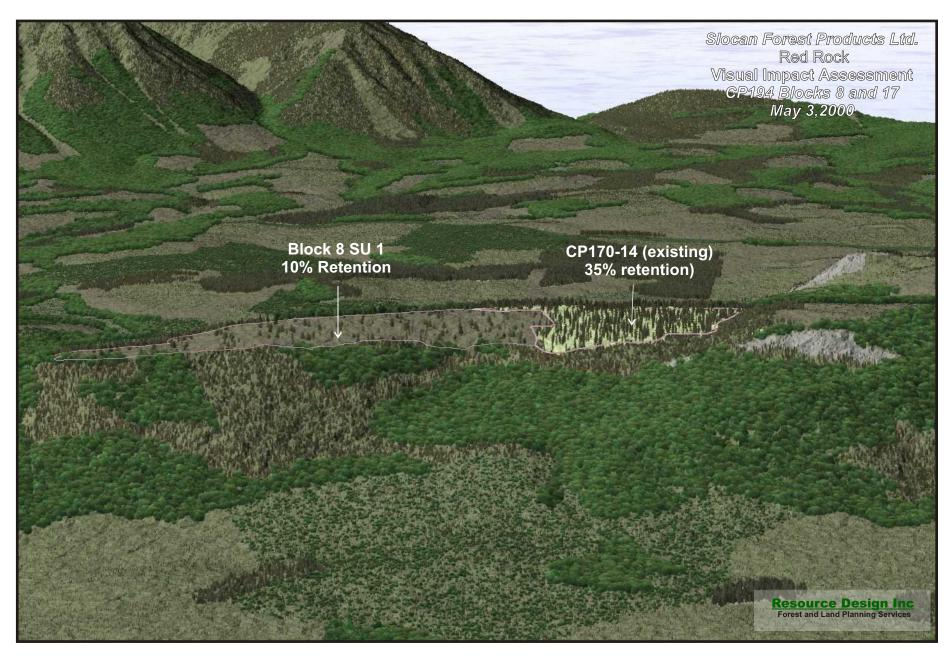


Image 6. Aerial Oblique View to CP 194 Block 8, from 2.86 km altitude above Viewpoint. 25 degree FOV, 270 degree azimuth, 5.66 km. distance.




Image 2a. Image from Viewpoint (135 degree field of view).

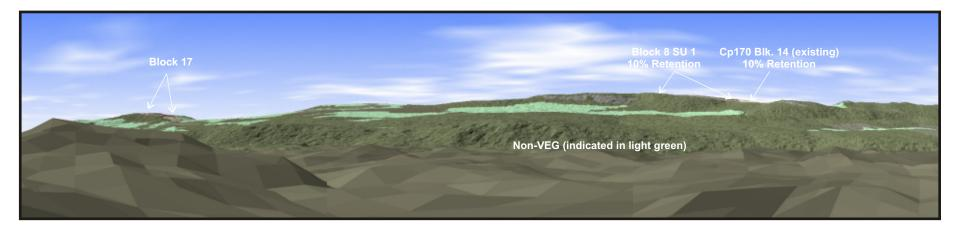


Image 2b. Image from Viewpoint (135 degree field of view), bare land rendering.

Red Rock
Visual Impact Assessment
CP194 Blocks 8 and 17
May 3, 2000

Resource Design Inc
Forest and Land Planning Services




Image 3. View to CP 194 Block 17, from Viewpoint (45 degree FOV, 180 degree azimuth, 8.24 km. distance).

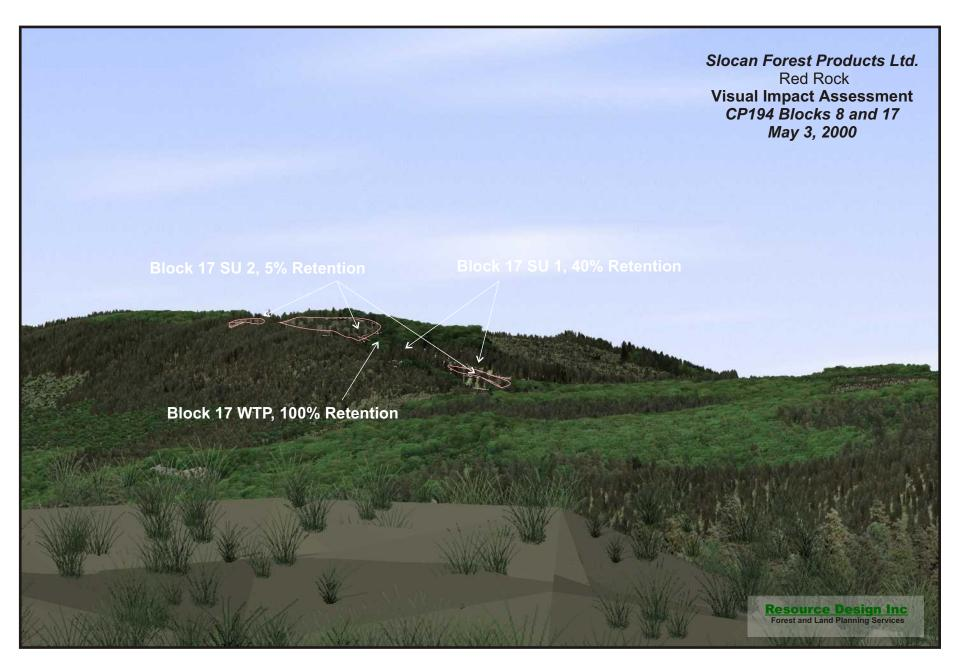


Image 5B. Closeup View to CP 194 Block 17, from Viewpoint. 25 degree FOV, 180 degree azimuth, 8.24 km. distance.

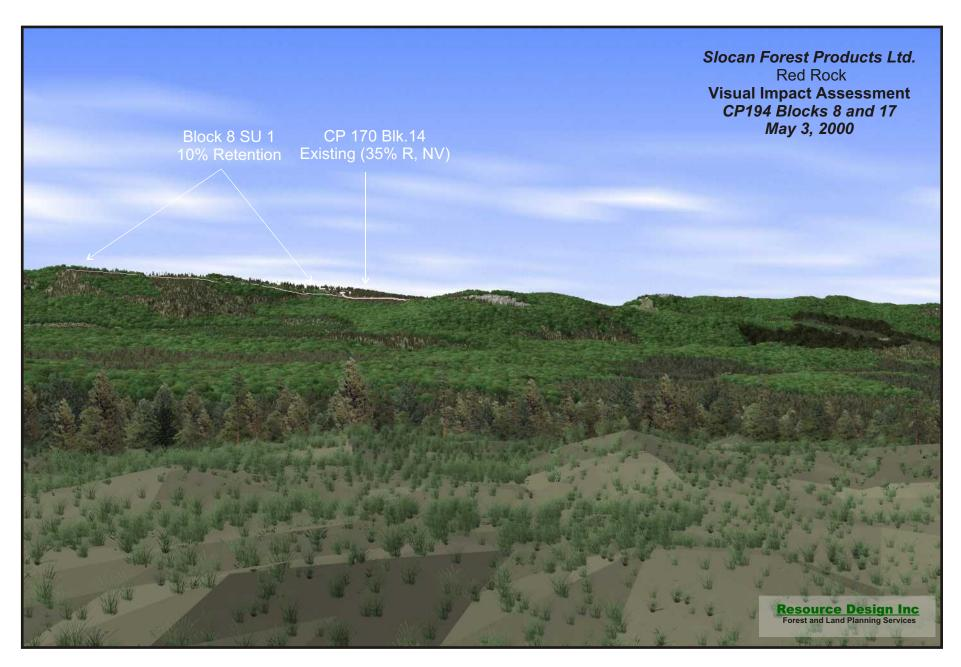


Image 4. View to CP 194 Block 8, from Viewpoint (45 degree FOV, 270 degree azimuth, 5.53 km. distance).



Image 6b. Close-up View to CP 194 Block 8, from Viewpoint.25 degree FOV, 270 degree azimuth, 5.33 km. distance.




Image 2a. Image from Viewpoint (135 degree field of view).

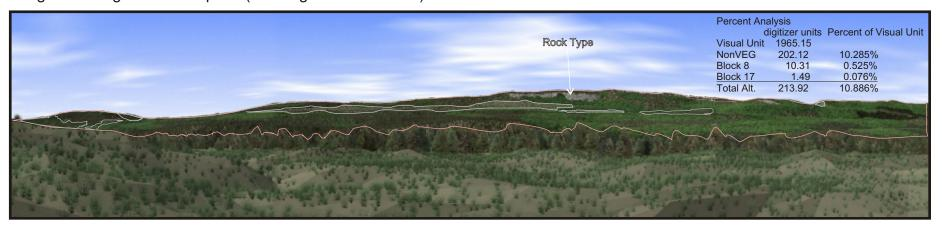


Image 2b. Image from Viewpoint (135 degree field of view).

———— Visual Unit NonVeg

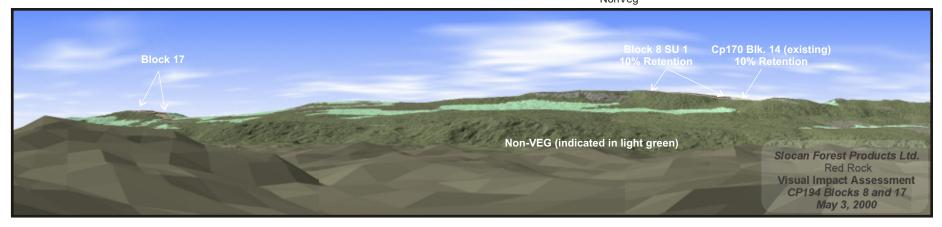


Image 2c. Image from Viewpoint (135 degree field of view), bare land rendering.