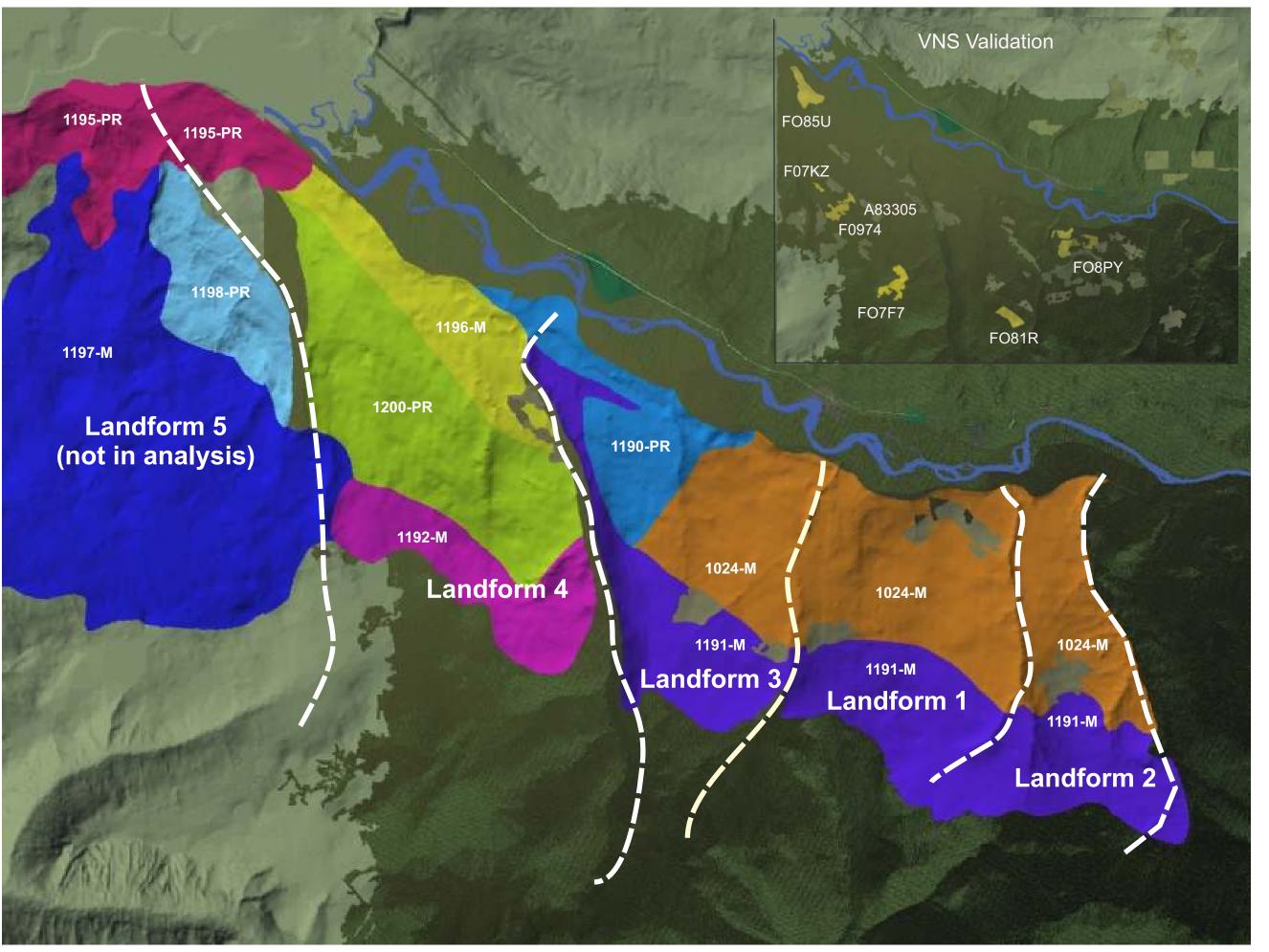




00.3767

BCTS Foghorn 2017 Visual Assessment prepared by RDI Resource Design Inc November 4, 2017
FO81S_blk_Mar_15_2016
FO81J_BLOCK_BOUNDARY
F0974
B_n_A83305-1
F07KZ-17
F081R-17
F085U-17
FO8PY-17
New_F07F7_Oct_17_2017
FO81K_BLOCK_BOUNDARY
Contours_Clip
FO81S_RD_Mar_15_2016
Viewpoints
FO81G_WTRAS
A92773_KDC_reserves_Jan_7-2015
FO81J_WTRA
FO81S_WTRA
FO81K_WTRA
A92773_wtra
F07EM_H2014
F07EL-H2014
Landform_Lines
A92773_blk_boundaries_Jan7-2015
Woodlot_new_blk_for_Ken
2008-2015completeclip
Ften2008-2015completed
FO8L9 Block shape
MapGrid
——— Highway5
Harvested_blks_08-09
CFP-2012-A18688
N-Thompson
$\Delta_{\mathbf{N}}$
00.370575 1.5 2.25 3 Kilometers



VNS Simulation of Landforms and Visual Sensitivity Units

Contents

1	Кеу Мар
2	VNS Key Map
3	Contents
4	Summary
5	Sandbox VNS Simulations and Photos
6	Sandbox Perspective Percent Alteration with Recommendations
7	Sandbox VSUs and Visual Forces
8	McCorvie Photo and VNS Simulations
9	McCorvie Percent Alteration with Recommendations
10	McCorvie VSU-LOF
11	Birch VNS Simulations and Photos
12	Birch Percent Alteration with Recommendations
13	Miller VNS Simulations, Photos, and VSU-LOF
14	Miller Percent Alteration with Recommendations
15	Raft VNS Simulations, Photos, and VSU-LOF
16	Raft Percent Alteration with Recommendations
17	Additional Raft Photo

RDI Resource Design Inc 3 November 4, 2017

		Foghorn Cutblocks - 2017 Visibility				
	Landform 1 Modification	Landform 3 Partial Retention	Landform 4 Partial Retention			
Viewpoint	FO8PY	FO81R	FO7F7	A83305-1 FO974	FO7KZ	FO85U
Sandbox	V	V	V	V	NVS	NVS
McCorvie	V	V	V	V	NVS	٧?
Birch	V	V - sliver	NVS	V	V - sliver	٧?
Miller	V	V	NVS	V	V - sliver	V
Raft	V	NVS	NVS	V	V	V
Mapsheet	82M051 82M063			82M061		
Viewpoint Importance - Major - Highway 5 near Clearwater						
-	ses for each vi PY and FO85U.	-	-			-

All viewpoint simulations with Visual Nature Studio. All viewpoint cameras except Miller set to 40° field of view, 48 mm lens. Miller camera was set to 60° field of view, 30mm lens. Individual images stitched together to form panoramas in VNS.

Prepared by:

Ka B. Jan hund


Ken B. Fairhurst, PhD, RPF RDI Resource Design Inc November 4, 2017

Summary of Findings

RDI Resource Design Inc 4 November 4, 2017



Sandbox Viewpoint Photo by T. Luedke, May 2015



Sandbox Viewpoint VNS Simulation by RDI 171104

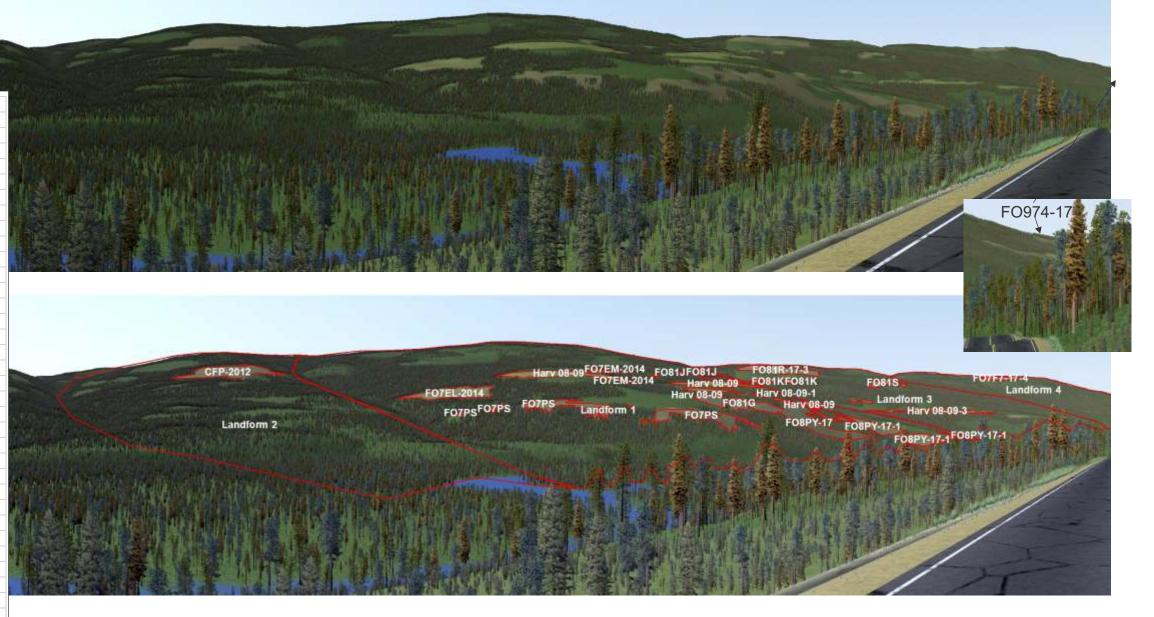
Sandbox Viewpoint Photo and VNS Simulations (see next page for Cutblock Numbers)

FO974 off page FO974-1

7167 Pixel VNS

Landform 2 - M

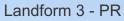
Area2	% Alt	
346698.72		
7436.91	2.15%	
505777 29		
	1 20%	
10543.21	2.08%	
4093.49	0.81%	
3405.41	0.67%	
203.50	0.04%	
358.49	0.07%	
6294.86	1.24%	
56152.31	11.10%	
619.75	0.12%	
55532.56	10.98%	(meets M)
112733.47		
72.31	0.06%	
152.65	0.14%	
5.18	0.00%	
210.75	0.19%	
371.41	0.33%	
288.17	0.26%	
1114.19	0.99%	
	1.88%	
8790.17		(exceeds PR by 0.8
47122.04		
	4.050/	
		(meets PR)
	505777.29 6520.69 205.96 159.96 41.87 50.12 7044.35 6390.05 58.95 417.08 36.14 8.35 102.40 16.62 2835.28 1166.83 189.49 712.78 5296.44 10543.21 4093.49 3405.41 203.50 358.49 6294.86 56152.31 619.75 55532.56 112733.47 72.31 152.65 5.18 210.75 371.41 288.17 1114.19 372.98 2118.20 4084.31 8790.17	505777.29 6520.69 1.29% 205.96 0.04% 159.96 0.03% 41.87 0.01% 50.12 0.01% 7044.35 1.39% 6390.05 1.26% 58.95 0.01% 417.08 0.08% 36.14 0.01% 102.40 0.02% 16.62 0.00% 2835.28 0.56% 1166.83 0.23% 189.49 0.04% 712.78 0.14% 5296.44 1.05% 10543.21 2.08% 4093.49 0.81% 3405.41 0.67% 203.50 0.04% 5152.31 11.10% 619.75 0.12% 55532.56 10.98% 371.41 0.33% 288.17 0.26% 1114.19 0.99% 372.98 0.33% 210.75 0.19% 372.98 0.33% <tr< td=""></tr<>



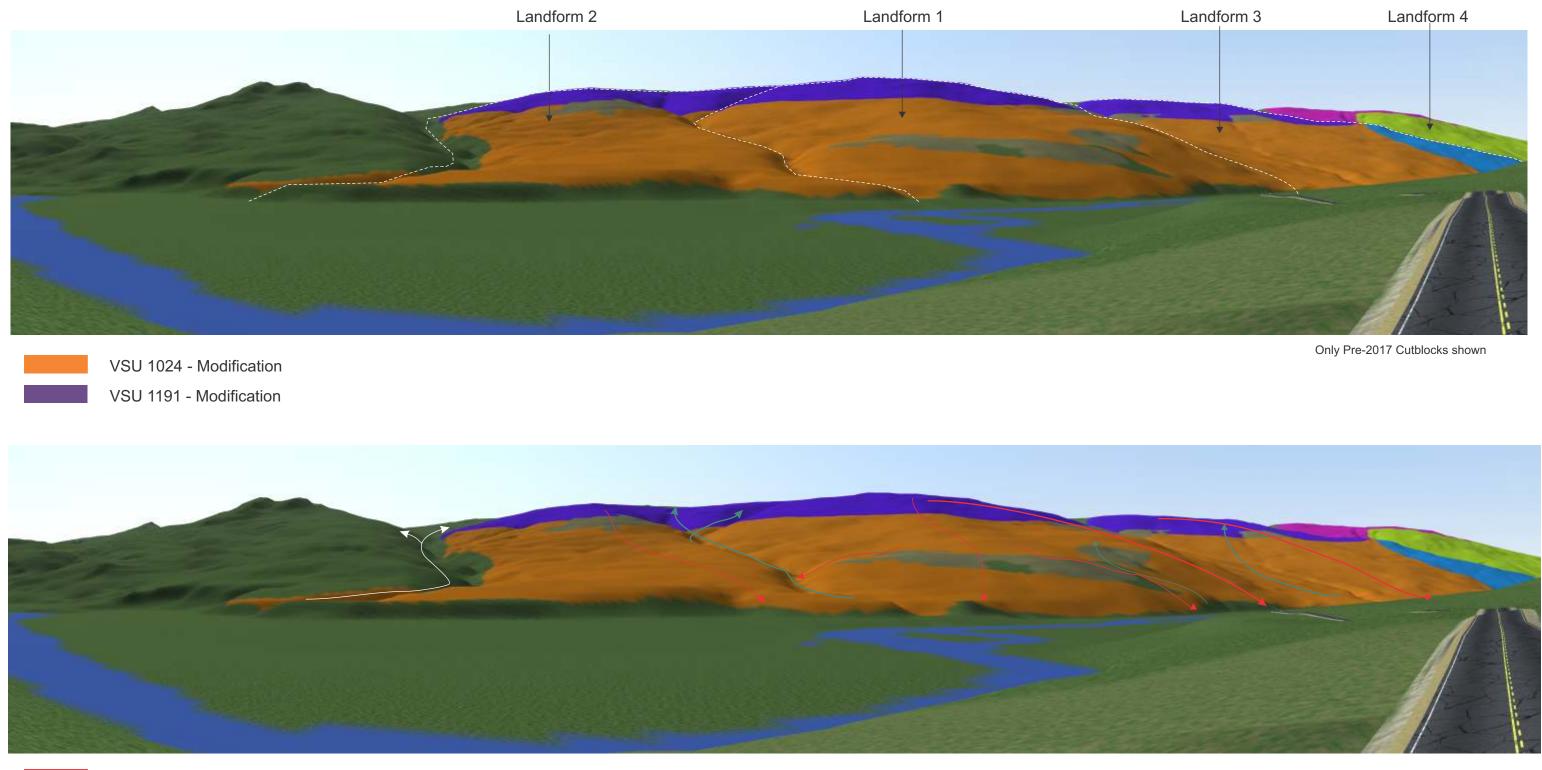
Landform 1 shows 11% alteration, within the VQO limit of 7%-18%, meeting the Modification VQO for the landform. The existing older alteration tagged Harv08-9 in Landform 1 may have reached Visually Effective Green-up (VEG). On-site inspection is required to determine status.

If VEG has been achieved, potentially 2% alteration could be reduced from the total, bringing Percent Alteration down. The verbal definition of the Modification Category of Altered Forest is:

very easy to see and (a) large in scale and natural in its appearance, or (b) small to medium in scale but with some angular characteristics. The alteration is somewhat large, given its position and concentration, although it benefits from a "natural" fit amongst the younger forest. The hillside has high Visual Absorption Capability given the variety of forest cover classes. The development appears to be a final pass. See results and recommendations for the McCorvie viewpoint. FO7KZ and FO85U are NVS.




Landform 4 - PR





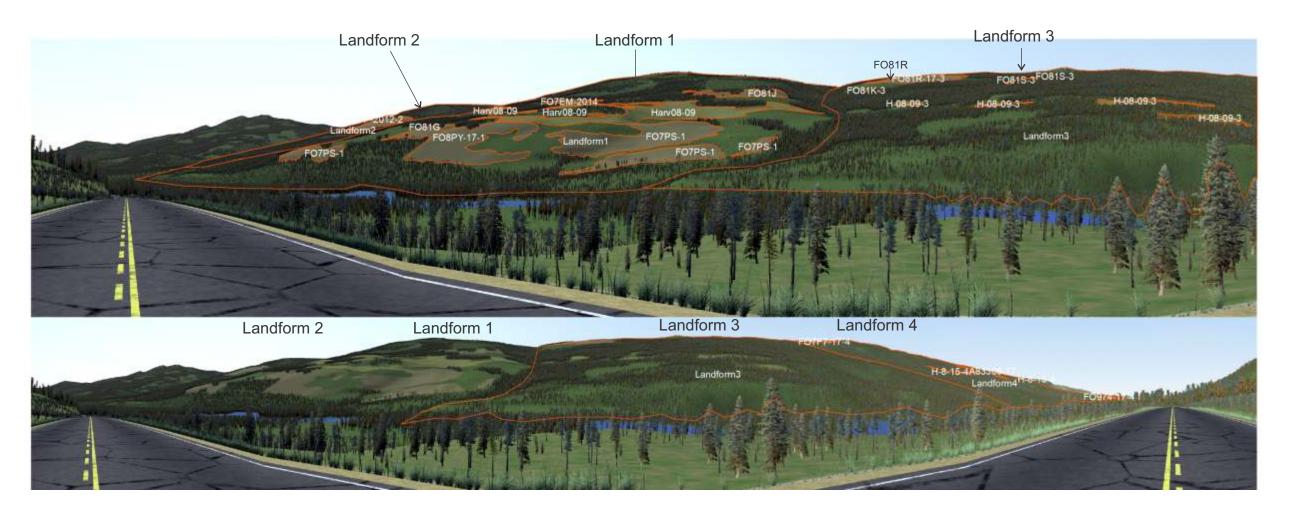
Sandbox Viewpoint Visual Sensitivity Units, Landforms, and Lines of Force



see next page for analysis McCorvie Viewpoint Photo and VNS Simulations 2017


RDI Resource Design Inc November 4, 2017

Percent Alter	ation McCorvie Viewp	oint
Item	Area2	% Alt
Landform2	39755.62	
CFP-2012-2	4892.81	12.31%
Landform1	720959.10	
FO7PS-1	7984.11	1.11%
FO81G	6043.22	0.84%
FO8PY-17-1	44202.96	6.13%
FO7PS-1	47954.46	6.65%
FO7PS-1	24256.13	3.36%
FO7PS-1	4019.51	0.56%
F07EM-2014	1947.13	0.27%
Harv08-09	1840.01	0.26%
Harv08-09	435.23	0.06%
Harv08-09	904.66	0.13%
Harv08-09	42799.70	5.94%
FO81J	5954.92	0.83%
Sum / % Alt	188342.05	26.12%
Landform3 - PR	840247.66	
FO81R-17-3	6172.30	0.73%
F081K-3	51.17	0.01%
F081K-3	26.08	0.00%
F081S-3	409.94	0.05%
F081S-3	27.36	0.00%
H-08-09-3	1172.26	0.14%
H-08-09-3	1114.99	0.13%
H-08-09-3	2847.64	0.34%
H-08-09-3	4195.22	0.50%
Sum / % Alt	16016.96	1.91%
Full width of L3	1170412.00	1.37%
Landform4-PR	78124.36	
F07F7-17	569.69	0.73%
A83305-17	504.98	0.65%
Harv-8-15	608.76	0.78%
F0974-17	215.69	0.28%
Harv-8-15	66.24	0.08%
Harv-8-15	247.69	0.32%
Sum / % Alt	2213.05	2.83%



Landform 1 shows 26% alteration, exceeding the VQO limit of 18% by 8.12%, failing to meet the VQO for the landform. Existing older alteration tagged Harv08-9 in Landform 1 may have reached Visually Effective Green-up (VEG). On-site inspection is required to determine status.

If VEG has been achieved, potentially 6.4% alteration could be reduced from the total, bringing Percent Alteration down to 19.6% or 1.6% above the maximum required to meet the Modification VQO. The verbal definition of the Modification Category of Altered Forest is: very easy to see and (a) large in scale and natural in its appearance, or (b) small to medium in scale but with some angular characteristics. The alteration is large, and tending to very large, given its position and concentration, although it benefits from a "natural" fit amongst the younger forest. The hillside has high Visual Absorption Capability given the variety of forest cover classes. The development appears to be a final pass. RDI recommends that BCTS seek additional leave patches to reduce the scale, even if recent alteration marked Harv 08-09 is VEG. FO7KZ is NVS.








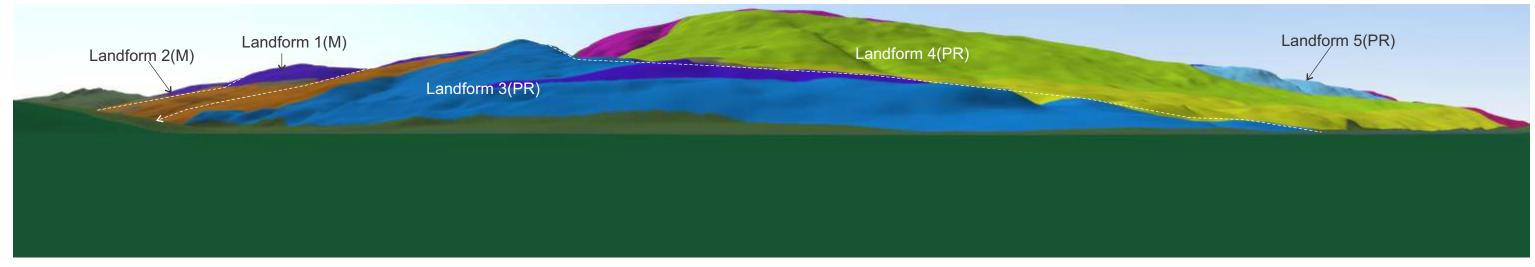
No Percent Alteration prepared for Landform 3 due small size of Fo8L9.



McCorvie Viewpoint VNS Simulations with Landforms, Visual Sensitivity Units and Visual Force Analysis








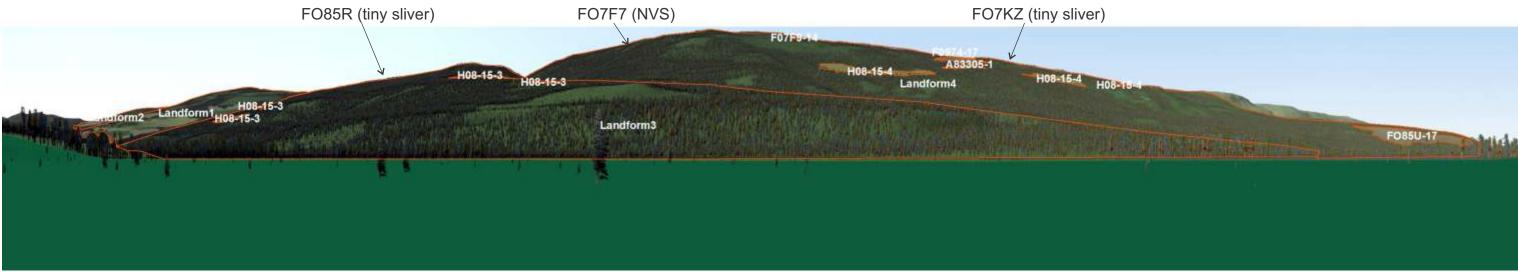
Fo8L9 only in L4. See McCorvie and Sandbox for L1 blocks.

See Sandbox and McCorvie for Percent Alteration of Landform 1

Birch Viewpoint Photo, VNS Simulations with Visual Sensitivity Units and Visual Force Analysis

9327 pixel width





Percent Alteration - Birch Viewpoint			
ltem	Area2	% Alt.	
Landform3 - PR	516784.98		
H08-15-3	493.32	0.10%	
H08-15-3	698.08	0.14%	
H08-15-3	261.71	0.05%	
H08-15-3	83.07	0.02%	
Sum / %Alt	1536.18	0.30%	
Landform4 - PR	319644.23		
F085U-17	7755.39	2.43%	
A83305-1-17	1096.77	0.34%	
F0974-17	974.34	0.30%	
F07F9-14	71.59	0.02%	
H08-15-4	3373.08	1.06%	
H08-15-4	1593.45	0.50%	
H08-15-4	194.31	0.06%	
H08-15-4	1593.45	0.50%	
H08-15-4	194.31	0.06%	
Sum / %Alt	16846.69	5.27%	
Additional*	no cutblock calculation		
Landform1	32723.20		
Landform2	3527.59		
* see prior View			


Landform 3 easily meets PR.

Landform 4 meets PR by Percent Alteration. Some or all of the regenerating openings harvested since 2008 and marked H08-15 may now be exhibiting Visually Effective Green-up (VEG). If so, total alteration could be reduced by up to 1.6%. FO85U sits on the far right of the landform and is medium in scale in itself, relative to the scale of the end piece of the landform, however, the block exhibits conformity with the shape of the end of the landform and appears natural. The 2015 photo on the preceding page indicates the cutblock will likely be screened, though other views may expose the block. As a precaution, in-block retention should be sought.

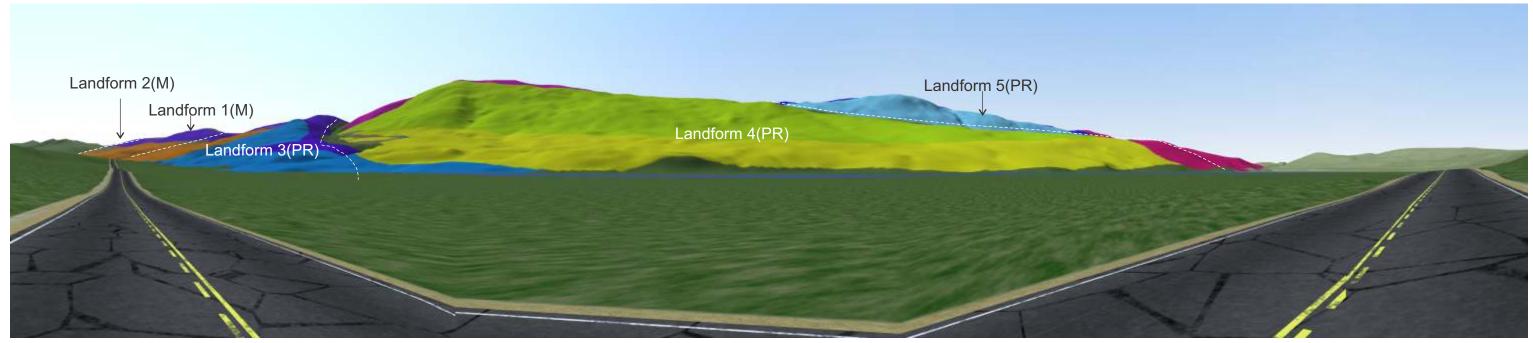
See also Miller and Raft viewpoints for Landform 4 and Sandbox and McCorvie viewpoints for Percent Alteration in Landform 1.

The Partial Retention category of altered forest is 1) easy to see, 2) small to medium in scale, and 3) natural and not rectilinear or geometric in shape.

Birch Viewpoint Percent Alteration 2017 and Recommendations








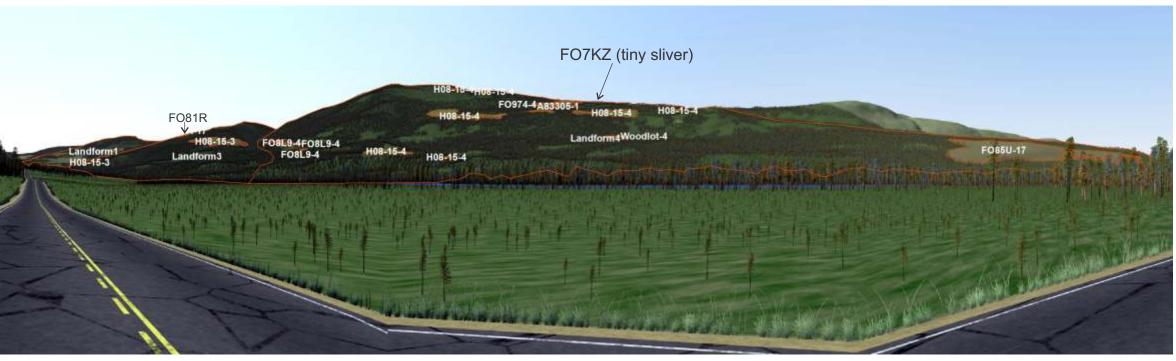
Fo8L9 only in L4. See McCorvie and Sandbox for L1 and L3 blocks.

No Percent Alteration prepared for Landform 4 due small size of Fo8L9.

Miller Viewpoint Photo, VNS Simulations with Visual Sensitivity Units and Photography



Miller Viewpoint Percent Alteration			
ltem	Area2	% Alt	
Landform4 - PR	424823.52		
A83305-1	1380.04	0.32%	
FO974-4	647.99	0.15%	
F085U-17	19782.68	4.66%	
FO8L9-4	433.68	0.10%	
FO8L9-4	156.95	0.04%	
FO8L9-4	101.19	0.02%	
H08-15-4	277.22	0.07%	
H08-15-4	2442.04	0.57%	
Woodlot-4	216.94	0.05%	
H08-15-4	127.79	0.03%	
H08-15-4	116.49	0.03%	
H08-15-4	2871.94	0.68%	
H08-15-4	883.42	0.21%	
H08-15-4	99.69	0.02%	
SUM / % Alt	29538.06	6.95%	
Landform3 - PR	62466.13		
H08-15-3	116.35	0.19%	
F081R-17	79.95	0.13%	
H08-15-3	2210.89	3.54%	
Sum / % Alt	2407.18	<mark>3.85%</mark>	
Landform1* - M	13713.51		
*see previous viewpoints			

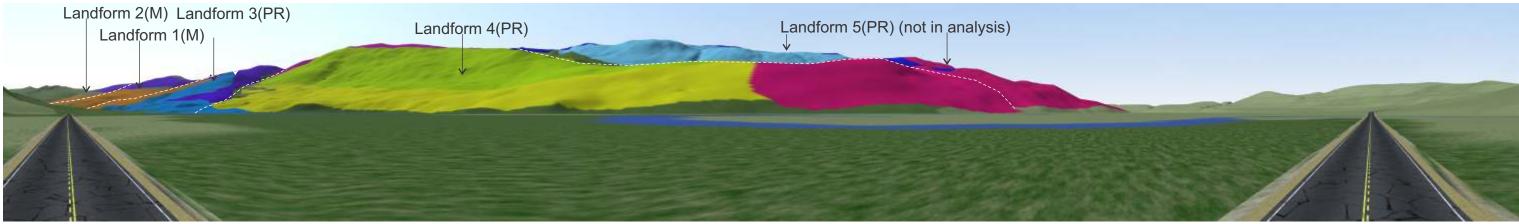


Landform 3 easily meets PR.

Landform 4 meets the extreme upper end of PR by Percent Alteration. Some or all of the regenerating openings harvested since 2008 and marked H08-15 may now be exhibiting Visually Effective Green-up (VEG). If so, total alteration could be reduced by up to 1%. FO85U sits on the far right of the landform and is medium in scale in itself, relative to the scale of the end piece of the landform, however, the block exhibits conformity with the shape of the end of the landform and appears natural. The 2015 photo on the preceding page indicates the cutblock will likely be partly screened, though other views may expose the block. As a precaution, in-block retention should be sought. FO8KZ might be seen as a narrow sliver to the right of FO974/A83305-1. FO7F7 is NVS.

See also Birch and Raft viewpoints for Landform 4. FO8PY in Landform 1 is 8.5 km distant from Miller. See Sandbox and McCorvie viewpoints for Percent Alteration in Landform 1.







See McCorvie and Sandbox for L1 and L3 blocks.

See Percent Alteration prepared for Landform 4 on next page.

Raft Viewpoint Photo, VNS Simulations with Visual Sensitivity Units and Visual Force Analysis

10015





FO8L9-4	293.80	0.08%	
FO8L9-4	12.25	0.00%	
FO8L9-4	24.72	0.01%	
Harv 08-15-4	1143.37	0.29%	
Harv 08-15-4	1711.74	0.44%	
Harv 08-15-4	243.35	0.06%	
Harv 08-15-4	47.17	0.01%	
Harv 08-15-4	181.68	0.05%	
Sum / % Alt	45113.34	11.58%	
Landform 3 - PR	31058.48		
FO81S	89.72	0.29%	
Harv 08-15-3	123.92	0.40%	
Harv 08-15-3	1990.42	6.41%	
Sum / % Alt	2204.06	7.10%	
See McCorvie and Sandbox for % Alt Landform 1			

Landform 4 (11.58%) exceeds the upper end of PR (7%) by Percent Alteration by 5% if clearly visible in its entirety. Full photo coverage not available, but the 2015 photo on the previous page indicates some screening towards the right side of the landform where FO85U would be located. Regenerating openings harvested since 2008 and marked H08-15 may now be exhibiting Visually Effective Green-up (VEG). If so, total alteration could be reduced by up to 1%. FO85U sits on the far right of the landform and is large in scale in itself, relative to the scale of the end piece of the landform. The block exhibits conformity with the shape of the end of the landform and might appear natural. The 2015 photos on the preceding page and on the next page indicate that the cutblock will likely be partly screened, though other views may expose the block. As a precaution, significant inblock retention should be sought. See also Birch and Miller viewpoints for Landform 4. FO7F7 and FO85R are NVS.

Landform 3 is at top end of PR, but no new cutblocks proposed. FO8PY in Landform 1 is 11 km distant from Raft Viewpoint. See Sandbox and McCorvie viewpoints for Percent Alteration in Landform 1.

The Partial Retention category of altered forest is 1) easy to see, 2) small to medium in scale, and 3) natural and not rectilinear or geometric in shape.

Raft Viewpoint Percent Alteration 2017 and Recommendations



Raft Additional Photo