

## TRAFFIC CONTROL PLAN

E. County Line Rd from Inverness

**LOCATION:** to the SB I-25(off ramp)

**CITY:** Centennial

DATE:

FOR: Martin Marietta

BY: Metro Traffic Solutions

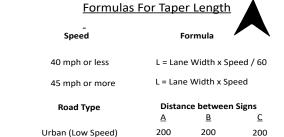
Ph:720.607.4210

**DRAWN** 

BY: Natalia Paprocki

All Traffic Control Devices to Conform to CDOT M & S Standards and M.U.T.C.D. Subject is not drawn to scale

MHT#5- Left Two Lanes Closed Part 1 Page 2 of 4 (Night Work)





Urban (Low Speed)

Urban (High Speed)

Rural

Expressway / Freeway

## **LEGEND**

350

500

1000 www.invarion.com<sup>2600</sup>

500

VP's w/ lights



Workzone

350

500



Arrow Board



Road Work Ahead



Left Two Turn Lane Closed Ahead



Left Two Lanes Closed Ahead



UTC



300(varies) x Vertical Panels w/ lights

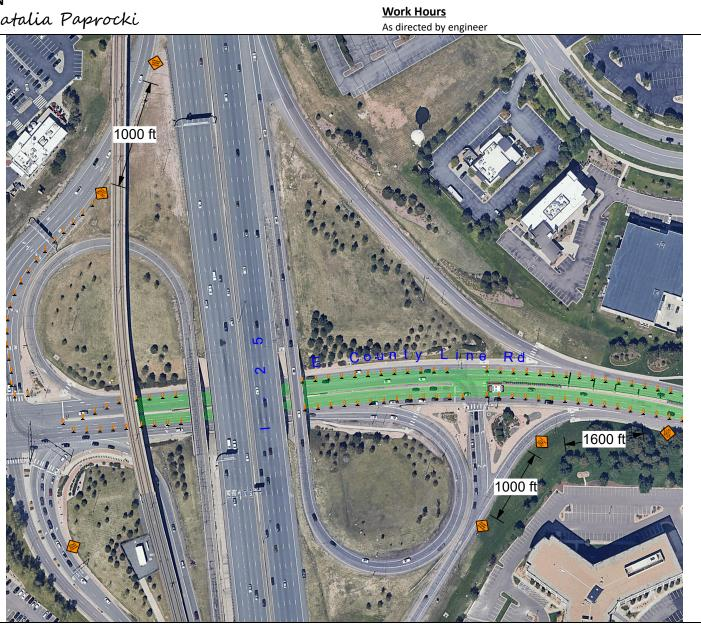
3 x Road Work Ahead 2 x Left Two Turn Lane

Closed Ahead

1 x Left Two Lane Closed Ahead

1 x UTC

NOTES\*\* If adding flaggers, place flagger ahead signs near the flaggers





# TRAFFIC CONTROL PLAN

E. County Line Rd from Inverness

LOCATION: to the SB I-25(off ramp)

**CITY:** Centennial

DATE:

FOR: Martin Marietta BY: Metro Traffic Solutions Ph:720.607.4210

BY: Natalia Paprocki

All Traffic Control Devices to Conform to CDOT M & S Standards and M.U.T.C.D. Subject is not drawn to scale

# MHT#5- Left Two Lanes Closed Part 1 Page 3 of 4 (Night Work)

#### **Work Hours**

As directed by engineer

### Formulas For Taper Length

Speed

Road Type

Urban (Low Speed)

Urban (High Speed)

Rural

Expressway / Freeway

40 mph or less L = Lane Width x Speed / 60

L = Lane Width x Speed 45 mph or more

Distance between Signs 200 200 350 350 350 500 500 500 1000 1600 2600

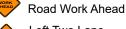
www.invarion.com

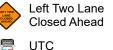
# **LEGEND**

VP's w/ lights

Workzone

Arrow Board





Transition Right

Begin Double Fine Zone

End Double Fine Zone

Right Turn Lane Closed Ahead

**Detour Right** 

Detour Left

**Detour Ahead** 

300(varies) x Vertical Panels w/

**MANIFEST** 

- 3 x Road Work Ahead
- 1 x Arrow Board
- 1 x Left Two Lane Closed Ahead
- 1 x Transition Right
- 1 x Begin Double Fine Zone 1 x End Double Fine Zone
- 2 x Left Turn Lane Closed Ahead 1 x Right Turn Lane Closed Ahead
- 2 x Detour Right
- 2 x Detour Left
- 1 x UTC
- 2 x Detour Ahead

NOTES\*\* If adding flaggers, place flagger ahead signs near the flaggers



# **TRAFFIC CONTROL PLAN**

E. County Line Rd from Inverness

**LOCATION:** to the SB I-25(off ramp)

**CITY:** Centennial

DATE:

FOR: Martin Marietta

**BY:** Metro Traffic Solutions

Ph:720.607.4210

**DRAWN** 


BY: Natalia Paprocki

All Traffic Control Devices to Conform to CDOT M & S Standards and M.U.T.C.D. Subject is not drawn to scale

MHT#5- Left Two Lanes Closed
Part 1
Page 4 of 4
(Night Work)

#### **Work Hours**

As directed by engineer



www.invarion.com

#### LEGEND



**Detour Straight** 



Detour Left



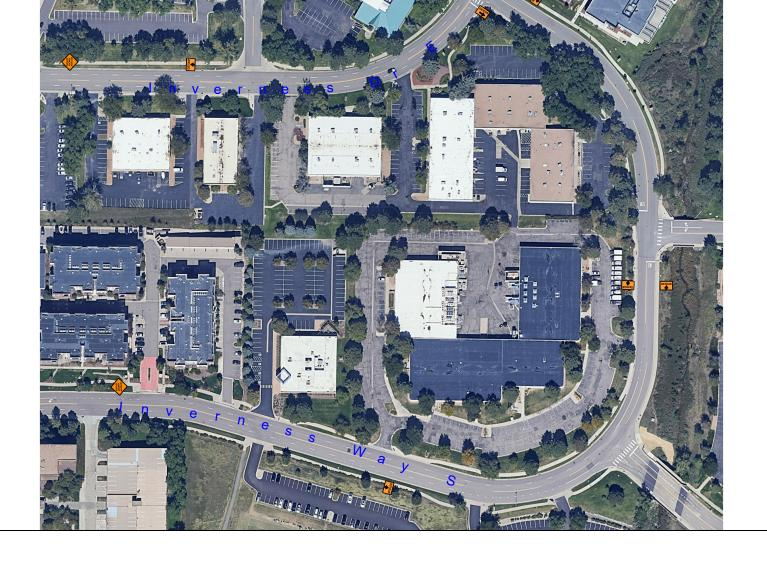
Detour Right



Road Work Ahead



- 2 x Road Work Ahead
- 4 x Detour Straight
- 1 x Detour Left
- 1 x Detour Right



NOTES\*\* If adding flaggers, place flagger ahead signs near the flaggers