THE NAVAJO NATION

JONATHAN NEZ | PRESIDENT MYRON LIZER | VICE PRESIDENT



Mr. Garret Silversmith, Director Navajo Division of Transportation Post Office Box 4620 Window Rock, Arizona 86515

April 7, 2022

Dear Mr. Silversmith,

Pursuant to RDCJN-17-20 and 25 CFR 169.4 (b) (3) (iii) Tribal Authorization Access can be authorized to a wholly owned and operated Navajo Nation entity without the Bureau of Indian Affairs approval. This Resources and Development Committee Resolution also authorizes the Director of the Navajo Land Department (NLD) Division of Natural Resources to give approval of these Right-of-Ways.

The Right-of-Way and Temporary Construction Easement consisting of 46,609.38 feet and/or $203.071\pm$ acres, across Navajo Nation Trust Lands otherwise known as N35(8)1,2&4 Road Improvement Project located in Sweetwater, Arizona is **approved**. Consideration has been waived because the project serves a public purpose and will benefit Navajo residents therefore, you are authorized to construct, operate and maintain the mentioned Right-of-Way.

Thank you for your application to the Navajo Land Department / General Land Development Department. If you have any questions or inquiries, please contact the Navajo Land Department at (928) 871-6447.

Sincerely,

THE NAVAJO NATION

W. Mike Halona, *Department Manager III* Navajo Land Department

EXHIBIT "B"

NAVAJO NATION TRIBAL AUTHORIZATION ACCESS (TAA) TERMS AND CONDITIONS <u>NAVAJO NATION DIVISION OF TRANSPORTATION</u> <u>N35(8)1,2&4 Road Improvement Project, Sweetwater AZ</u>

- 1. The term of the TAA shall be in <u>TWENTY</u> (<u>20</u>) years, beginning on the date the TAA is authorized by the Navajo Nation.
- Consideration for the TAA is assessed at \$ 6,910,200.00 and shall be paid to the Controller of the Navajo Nation, in lawful money of the United States, and a copy of the receipt for such payment provided to the Navajo Nation Minerals Department, or its successor, within <u>TEN</u> (<u>10</u>) days of approval of consent by the Navajo Nation.

If consideration has been waived, the Navajo Nation contributes the amount listed above to the project because the project serves a public purpose and will benefit Navajo residents.

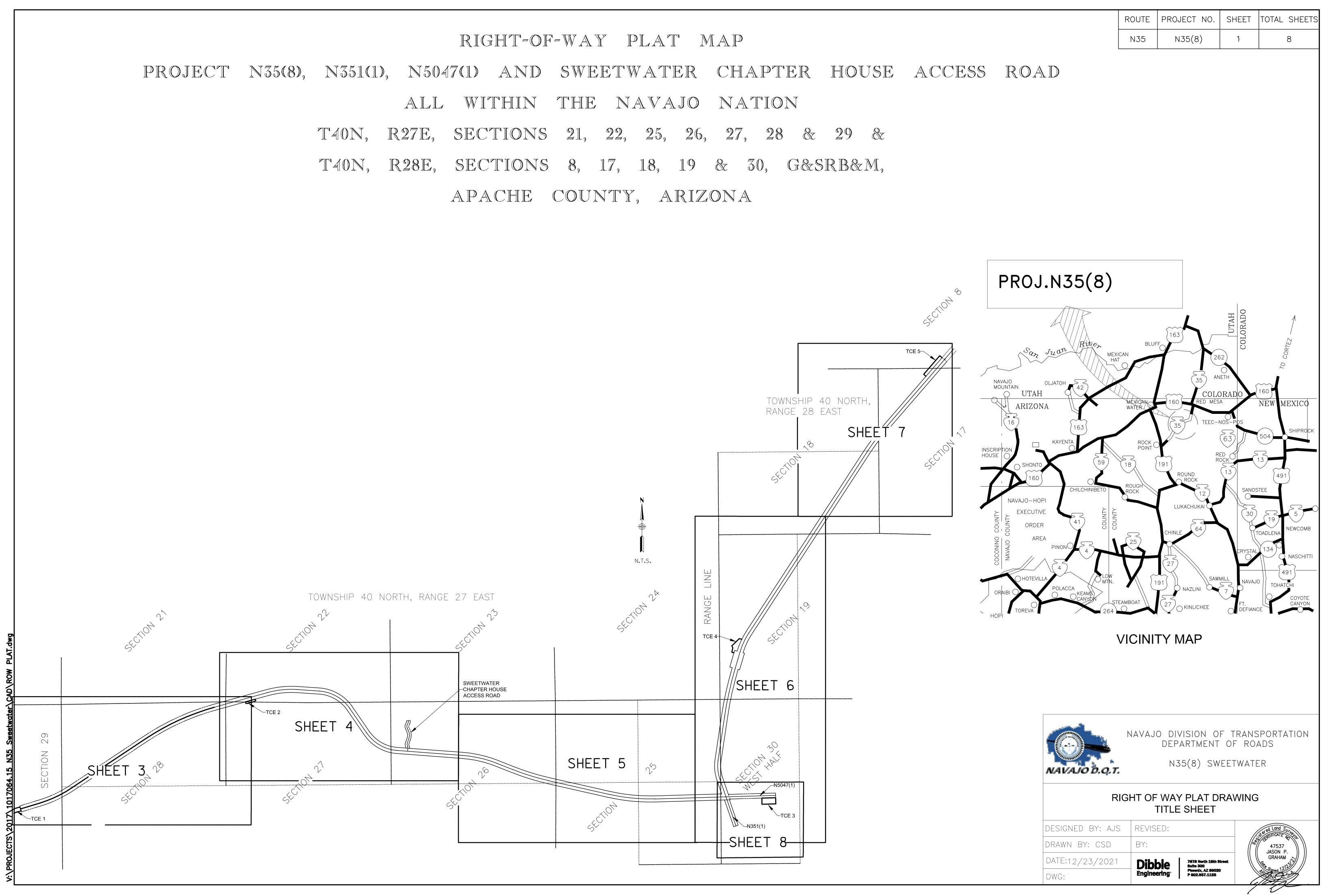
- 3. The Assignee may develop, use and occupy the TAA for the purpose(s) of <u>construction</u>, <u>operation</u>, <u>maintenance of Navajo Route 35(8) in Tolikan Chapter</u>. The Assignee may not develop, use or occupy the TAA for any other purpose, nor allow others to use or occupy the TAA for any other purpose, without the prior written approval of the Navajo Nation. The approval of the Navajo Nation may be granted, granted upon conditions or withheld in the sole discretion of the Navajo Nation. The Assignee may not develop, use or occupy the TAA for any unlawful purpose.
- 4. In all activities conducted by the Assignee within the Navajo Nation, the Assignee shall abide by all laws and regulations of the Navajo Nation and of the United States, now in force and effect or as hereafter may come into force and effect, including but not limited to the following:
 - a. Title 25, Code of Federal Regulations, Part 169.4 (b); subject to the terms of this TAA.
 - b. All applicable federal and Navajo Nation antiquities laws and regulations, with the following additional condition: In the event of a discovery, all operations in the immediate vicinity of the discovery must cease and the Navajo Nation Heritage and Historic Preservation Department must be notified immediately. As used herein, "discovery" means any previously unidentified or incorrectly identified cultural resources, including but not limited to archeological deposits, human remains, or location reportedly associated with Native American religious/traditional beliefs or practices;
 - c. The Navajo Preference in Employment Act, 15 N.N.C. §§ 601 et. seq., and the Navajo Nation Business Opportunity Act, 5 N.N.C. §§ 201 et. seq.; and
 - d. The Navajo Nation Water Code, 22 N.N.C. § 1101 <u>et seq.</u> Assignee shall apply for and submit all applicable permits and information to the Navajo Nation Water Resources Department, or its successor.
- 5. The Assignee shall ensure that the air quality of the Navajo Nation is not jeopardized due to violation of applicable laws and regulations by its operations pursuant to the TAA.


- 6. The Assignee shall clear and keep clear the lands within the TAA to the extent compatible with the purpose, and shall dispose of all vegetation and other materials cut, uprooted, or otherwise accumulated during any surface disturbance activities.
- 7. The Assignee shall reclaim all surface lands disturbed related to the TAA, as outlined in a restoration and re-vegetation plan, which shall be approved by Navajo Nation Environmental Protection Agency (NNEPA). The Assignee shall comply with all provisions of such restoration and re-vegetation plan and shall notify the Director of the NNEPA immediately upon completion of the surface disturbance activities so that a site inspection is made.
- The Assignee shall at all times during the term and at the Assignee sole cost and expense, maintain the land subject to the TAA and all improvements located thereon and make all necessary and reasonable repairs.
- 9. The Assignee shall obtain prior written permission to cross-existing TAA or rights-of-way, if any, from the appropriate parties.
- 10. The Assignee shall be responsible for and promptly pay all damages when they are sustained.
- 11. The Assignee shall indemnify and hold harmless the Navajo Nation, and respective authorized agents, employees and occupants, against any liability for loss of life, personal injury and property damages arising from the development, use or occupancy or use of TAA by the Assignee.
- 12. The Assignee shall not assign, convey, transfer or sublet, in any manner whatsoever, the TAA or any interest therein, or in or to any of the improvements on the land subject to the TAA, without the prior written consent of the Navajo Nation. Any such attempted assignment, conveyance or transfer without such prior written consent shall be void and of no effect. The consent of the Navajo Nation may be granted, granted upon conditions or withheld in the sole discretion of the Navajo Nation.
- 13. The Navajo Nation may terminate the TAA for violation of any of the terms and conditions stated herein. In addition, the TAA shall be terminable in whole or part by the Navajo Nation for any of the following causes:
 - a. Failure to comply with any terms and conditions of the gran or of applicable laws or regulations;
 - b. A non-use of the TAA for the purpose for which it is granted for a consecutive two-year period; and
 - c. The use of the land subject to the TAA for any purpose inconsistent with the purpose for which the TAA is authorized.
 - d. An abandonment of the TAA.
- 14. At the termination of this TAA, the Assignee shall peaceably and without legal process deliver up the possession of the premises, in good condition, usual wear and tear accepted. Upon the written request of the Navajo Nation, the Assignee shall provide the Navajo Nation, at the Assignee sole cost and expense, with an environmental audit assessment of the premises at lease sixty (60) days prior to delivery of said premises.
- 15. Holding over by the Assignee after the termination of the TAA shall not constitute a renewal or extension thereof or give the Assignee any rights hereunder or in to the land subject to the TAA or to any improvements located thereon.
- 16. The Navajo Nation shall have the right, at any reasonable time during the term of the TAA, to enter upon the premises, or any part thereof, to inspect the same and any improvements located thereon.

NN Right-of-Way Standard Terms and Conditions for Trust Land 7/21/15 NN TAA 5/2020

- 17. By acceptance of the TAA, the Assignee consents to the full territorial legislative, executive and judicial jurisdiction of the Navajo Nation, to levy fines and to enter judgements for compensatory and punitive damages and injunctive relief, in connection with all activities conducted by the Assignee within the Navajo Nation or which have a proximate (legal) effect on persons or property within the Navajo Nation.
- 18. By acceptance of the TAA, the Assignee covenants and agrees never to contest or challenge the legislative, executive or judicial jurisdiction of the Navajo Nation of the basis that such jurisdiction is inconsistent with the status of the Navajo Nation as an Indian nation, or that the Navajo Nation government is not a government of general jurisdiction, or that the Navajo Nation government does not possess full police power (i.e., the power to legislate and regulate for the general health and welfare) over all lands, persons and activities within its territorial boundaries, or on any other basis not generally applicable to a similar challenge to the jurisdiction of a state government. Nothing contained in this provision shall be construed to negate or impair federal responsibilities with respect to the land subject to the TAA or to the Navajo Nation.
- 19. Any action or proceeding brought by the Assignee against the Navajo Nation in connection with or arising out of the terms and conditions of the TAA shall be brought only in the Courts of the Navajo Nation, and no such action or proceeding shall be brought by the Assignee against the Navajo Nation in any court of any state.
- Nothing contained herein shall be interpreted as constituting a waiver, express or implied, of the sovereign immunity of the Navajo Nation.
- 21. Except as prohibited by applicable federal law, the laws of the Navajo Nation shall govern the construction, performance and enforcement of the terms and conditions contained herein.
- 22. The terms and conditions contained herein shall extend to and be binding upon the successors, heirs, assigns, executors, administrators, employees and agents, including all contractors and subcontractors, of the Assignee and the term "Assignee," whenever used herein, shall be deemed to include all such successors, heirs, assigns, executors, administrators, employees and agents.
- 23. There is expressly reserved to the Navajo Nation full territorial legislative, executive and judicial jurisdiction over the TAA and all lands burdened by the TAA, including without limitation over all persons, including the public, and all activities conducted or otherwise occurring within the TAA; and the TAA and all lands burdened by the TAA shall be and forever remain Navajo Indian Country for purposes of Navajo Nation jurisdiction.
- 24. The Navajo Nation reserves the right to grant TAA within a TAA or right-of-way referenced herein for utilities, provided that such the TAA or rights-of-way do not unreasonable interfere with the Assignee's use of the TAA or right-of-way.

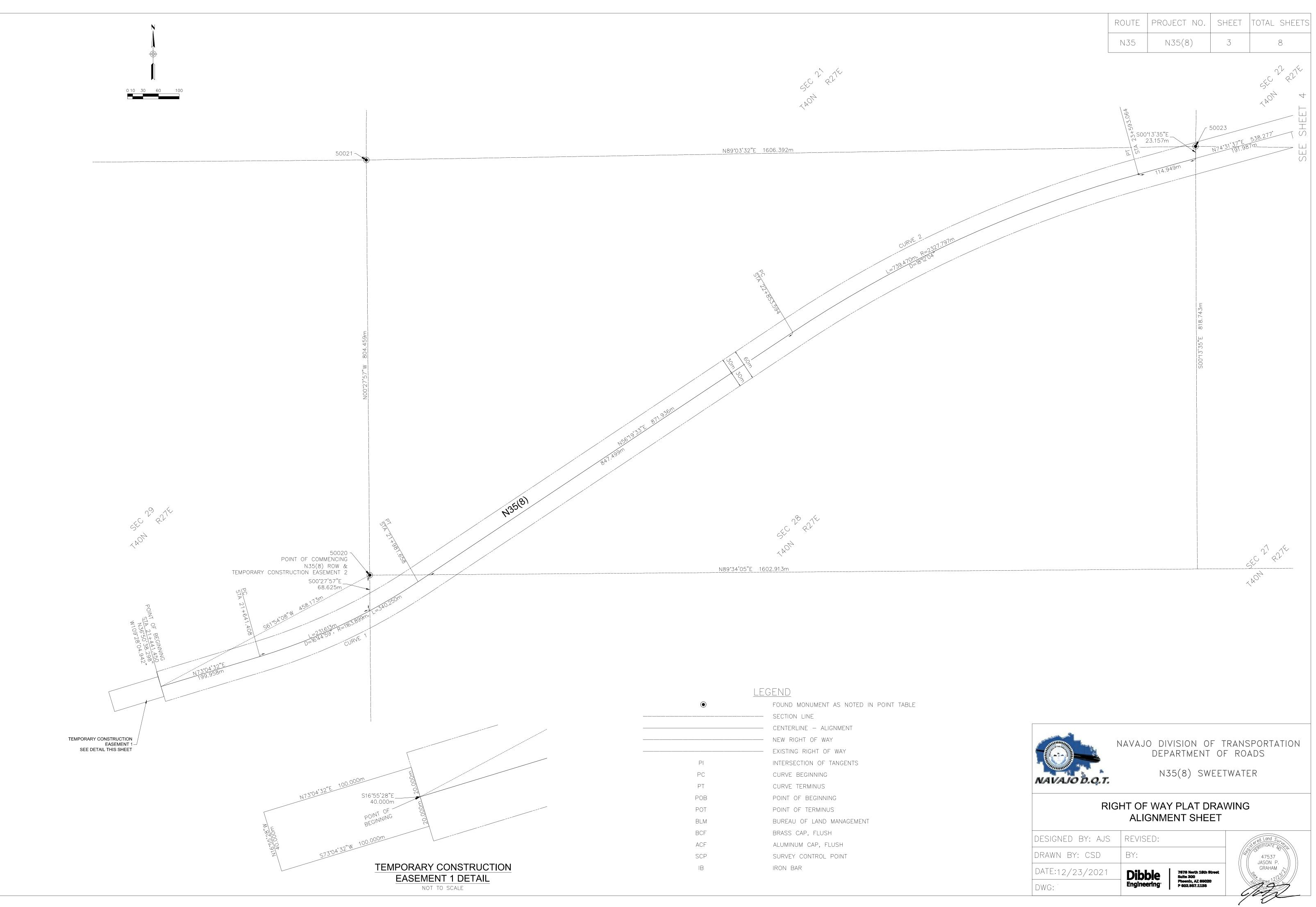
Y:\NRU\DNR\Land|Rights of Way\Terms and Conditions\2015-07-21 FORM Standard ROW Trust Land Terms and Conditions





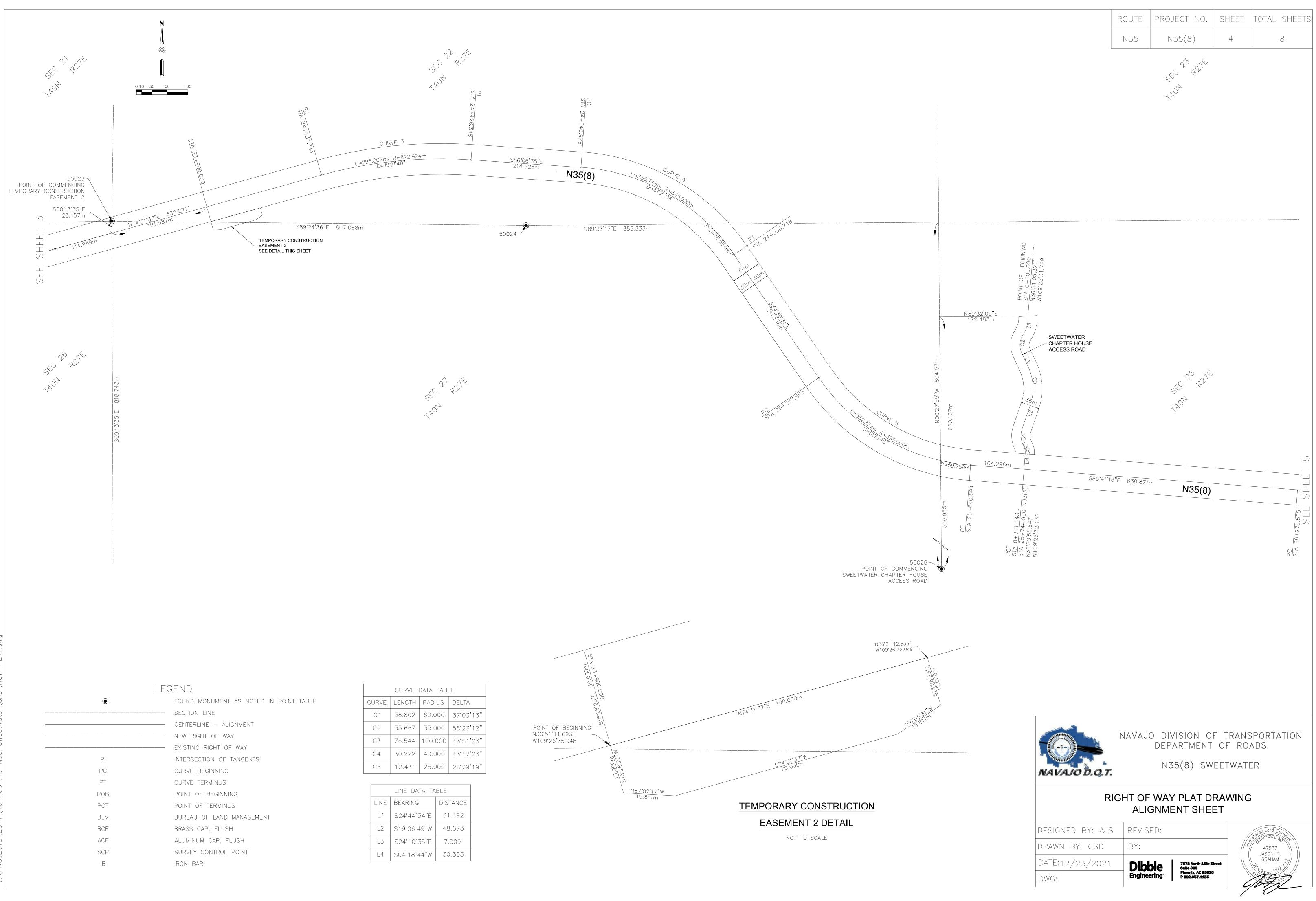
TEMPORARY CONSTRUCTION EASEMENTS TABLE				
TCE NO	HECTARES			
TCE 1	0.40			
TCE 2	0.19			
TCE 3	0.81			
TCE 4	0.63			
TCE 5	0.71			

-		T I A · ·			ROUTE	E PRO	JECT NO.	SHEET	TOTAL	SHEETS
	DESCRIP northing(m) 648384.200	<u>TION</u> easting(m) 275667.022			N35		135(8)	2		8
	648442.410	275858.320								
	648492.291 648587.298	276022.246 276164.841								
	649070.759 649277.507 649376.985	276890.470 277200.779 277560.140								
	649520.590	278078.908								
	649560.320 649550.216	278222.434 278371.015								
					GROUND	POINT DAT				
	649535.655 649522.700	278585.148 278775.664	5	50020 6	NORTHING 48599.988	EASTING 276071.197		DESCRIPTION		
	649365.345	278883.846				276064.656 277670.831		ID-BCF BLM		
						278477.876 279288.809		ID-BCF BLM	_	
			5	0026 6	50233.080	279275.740	1653.21 FN	ID-BCF BLM		
	649125.428	279048.789				284057.698 282480.280		ID-BCF BLM		
	649125.428 648969.550 648955.326	279048.789 279155.955 279344.584	5	60037 6	51880.266	284050.289	1728.41 FN	ID-BCF BLM		
						284042.850 284847.214		ID-BCF BLM		
			5	50040 6	47851.652	283282.979	1724.00 FN	ID-BCF BLM		
						280897.586 283268.126		ID-IB DESTROYED		
	648907.288 648893.909	279981.646 280159.069				282512.909		ID-BCF BLM		
	648828.134	280324.392				282521.344 282491.418		ID-BCF BLM ADD1 ID-BCF BLM	24	
						282499.863		ID-BCF BLM		
						283253.296 281695.491		ID-BCF BLM		
						281708.541		ID-BCF BLM		
	648767.723 648700.463 648660.287	280476.232 280645.287 280822.740				280086.644 280891.103		ID-BCF BLM		
						284714.073		ID-ACF		
				61269 6	52792.818	284668.701	1756.15 FN	ID-ACF		
	648523.855 648474.933	281425.340 281641.420								
	648481.534	281862.870								
	648502.248	282557.783								
	648676.459 648767.424	282498.134 282466.988								
	648862.526	282481.134								
	649282.107 649522.399	282543.544 282579.285								
	649755.425	282647.958								
	649917.612	282695.752		No.	NAVA			OF TRANS T OF ROA		ALION
	650015.946 650101.804	282724.733 282780.752								
			NAVAJO	D.Q.T		NB	35(8) S'	WEETWATE	ĒR	
							י דא וס	DRAWING		
	651882.749	283942.749		R			NTROL		I	
	651981.312 652070.352	284007.057 284084.012					·			~
			DESIGNED E			/ISED:			Stered Land S	Urveron No. 102
			DRAWN BY:	CSD	BY:				47537 JASON I	
	652773.164	284691.423	DATE:12/23	/2021	Di	bble	7878 North 161 Suite 300		GRAHAN	
	552770.104	201001,720	DWG:			ineering	Phoenix, AZ 85 P 602.957.115	5 5	NA NA	
					1			-	11	7/





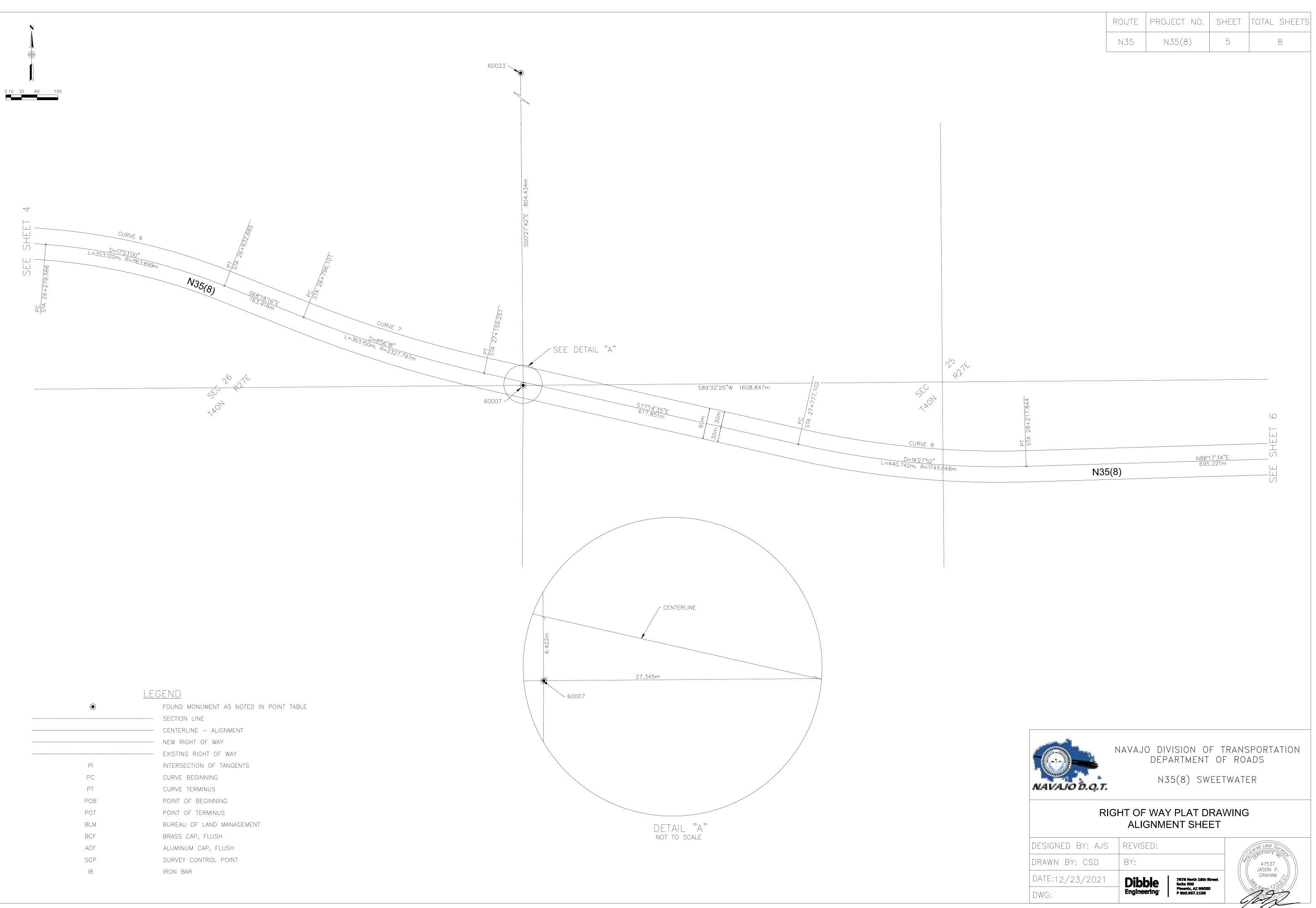
		LEGEND
	\bigcirc	FOUND MONUMENT AS NOTED IN POINT TABLE
		SECTION LINE
		CENTERLINE – ALIGNMENT
		NEW RIGHT OF WAY
		EXISTING RIGHT OF WAY
	PI	INTERSECTION OF TANGENTS
	PC	CURVE BEGINNING
	PT	CURVE TERMINUS
	POB	POINT OF BEGINNING
	POT	POINT OF TERMINUS
	BLM	BUREAU OF LAND MANAGEMENT
	BCF	BRASS CAP, FLUSH
	ACF	ALUMINUM CAP, FLUSH
	SCP	SURVEY CONTROL POINT
Y CONSTRUCTION	IB	IRON BAR

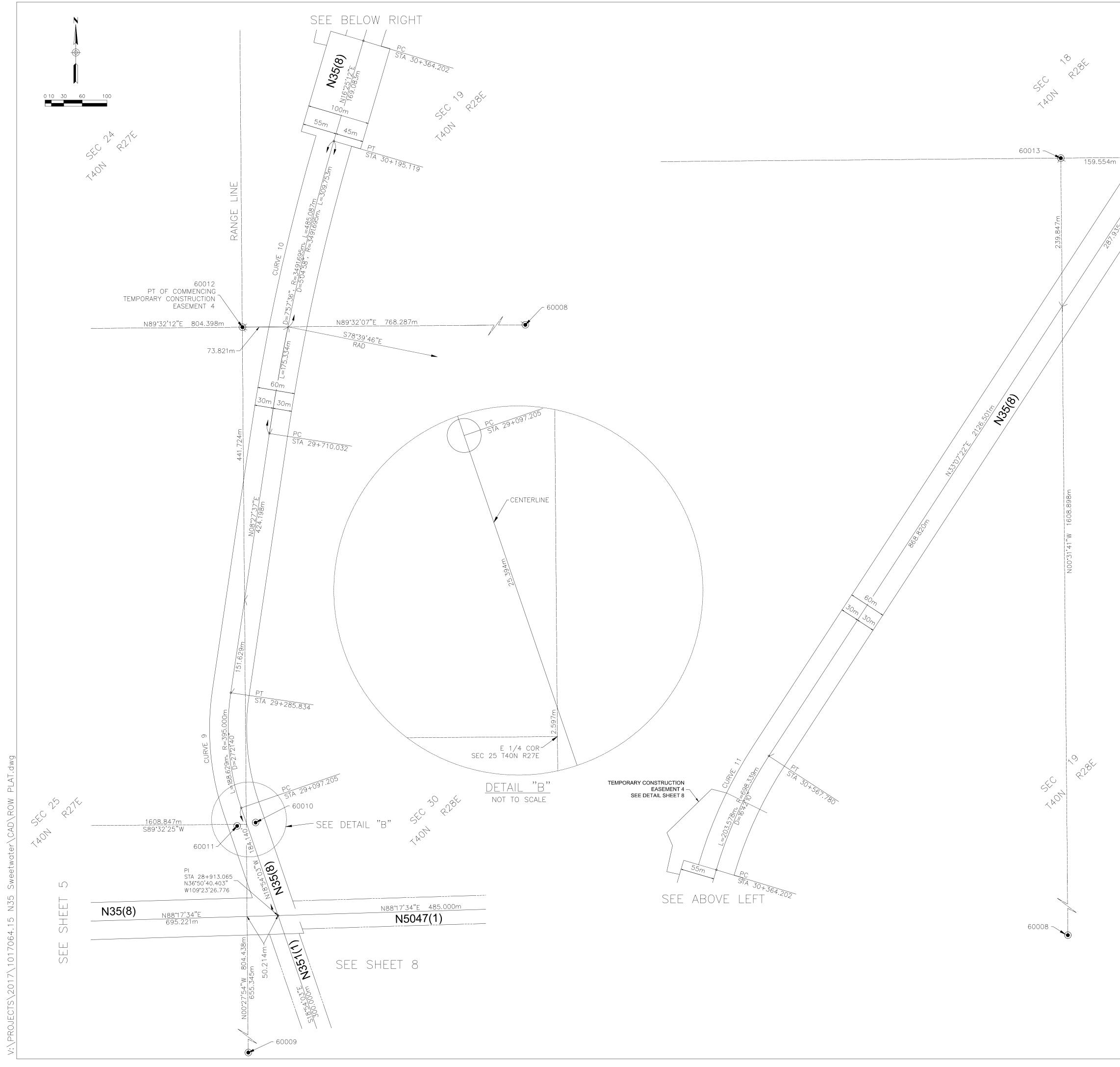


/:\PROJECTS\2017\1017064.15 N35 Sweetwater\CAD\ROW PLAT.dw

<pre>:\PROJECTS\2017\1017064.15 N35 Sweetwater\CAD\ROW F</pre>	PLAT.dwg
<pre>\PROJECTS\2017\1017064.15 N35 Sweetwater\</pre>	AD\ROW
\PROJECTS\2017\1017064.15 N35 3	vater
\PROJECTS\2017\101706	N35 N
\PROJECTS\201	1706
PROJECT	\201
	PROJECT

LE	GEND
\bigcirc	FOUND MONUMENT AS NOTED IN POINT TABLE
	SECTION LINE
	CENTERLINE – ALIGNMENT
	NEW RIGHT OF WAY
	EXISTING RIGHT OF WAY
PI	INTERSECTION OF TANGENTS
PC	CURVE BEGINNING
PT	CURVE TERMINUS
POB	POINT OF BEGINNING
POT	POINT OF TERMINUS
BLM	BUREAU OF LAND MANAGEMENT
BCF	BRASS CAP, FLUSH
ACF	ALUMINUM CAP, FLUSH
SCP	SURVEY CONTROL POINT
IB	IRON BAR

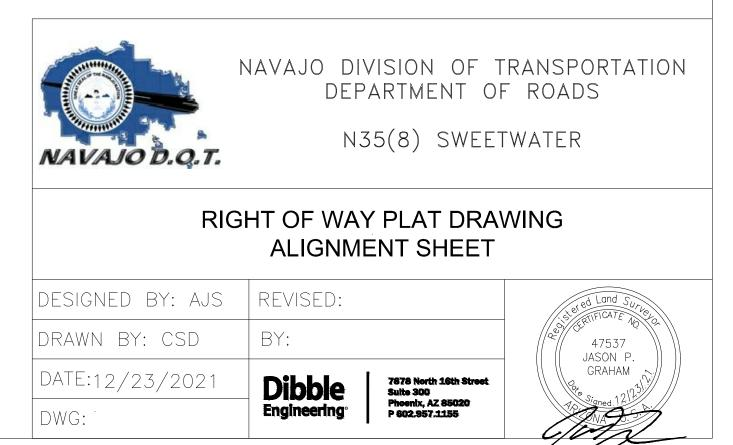


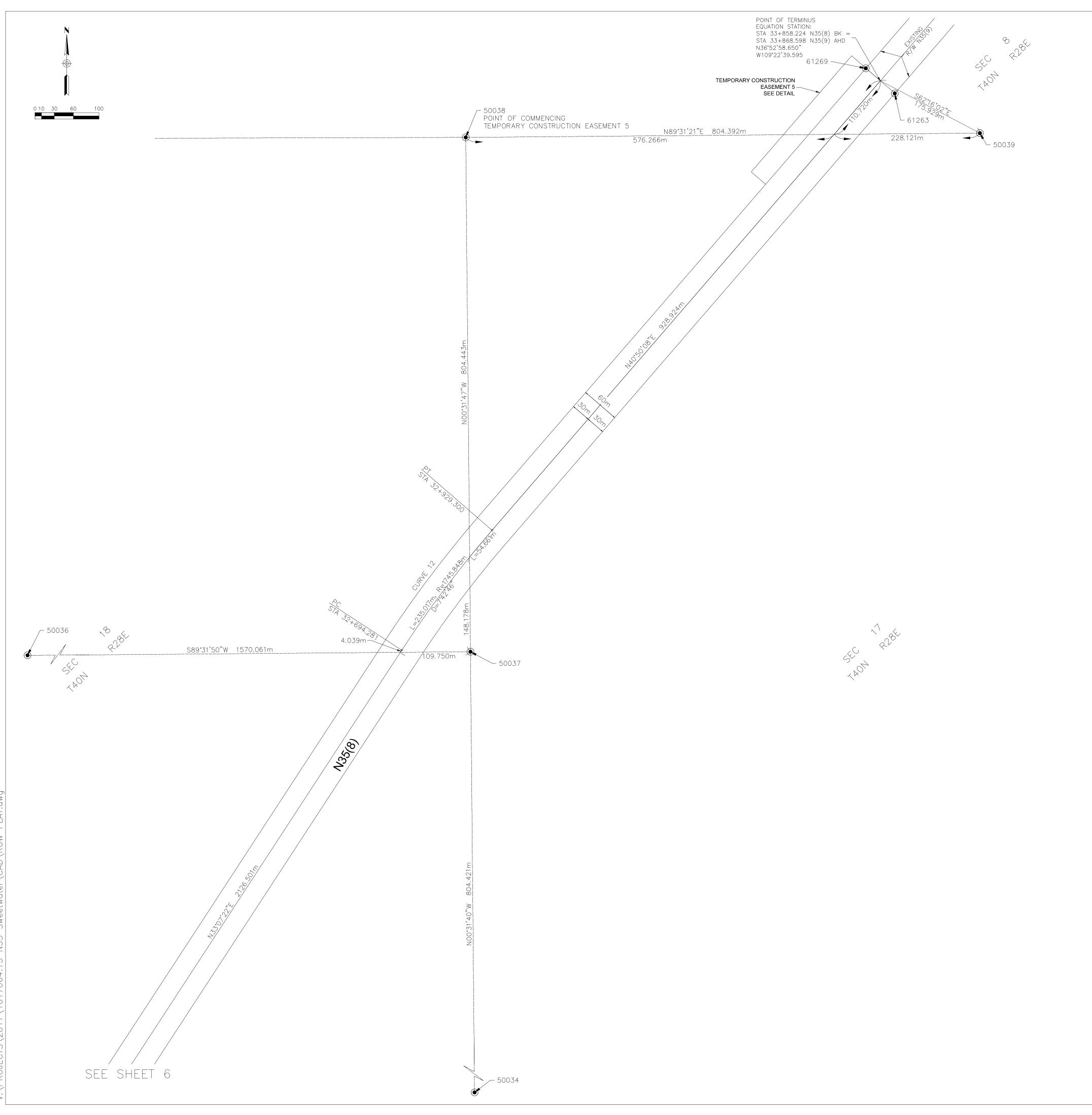


SEE SHEET 7	ROUTE	PROJECT NO.	SHEET	TOTAL SHEETS
	N35	N35(8)	6	8
N89'31'47"E 804.429m	~ 50034			

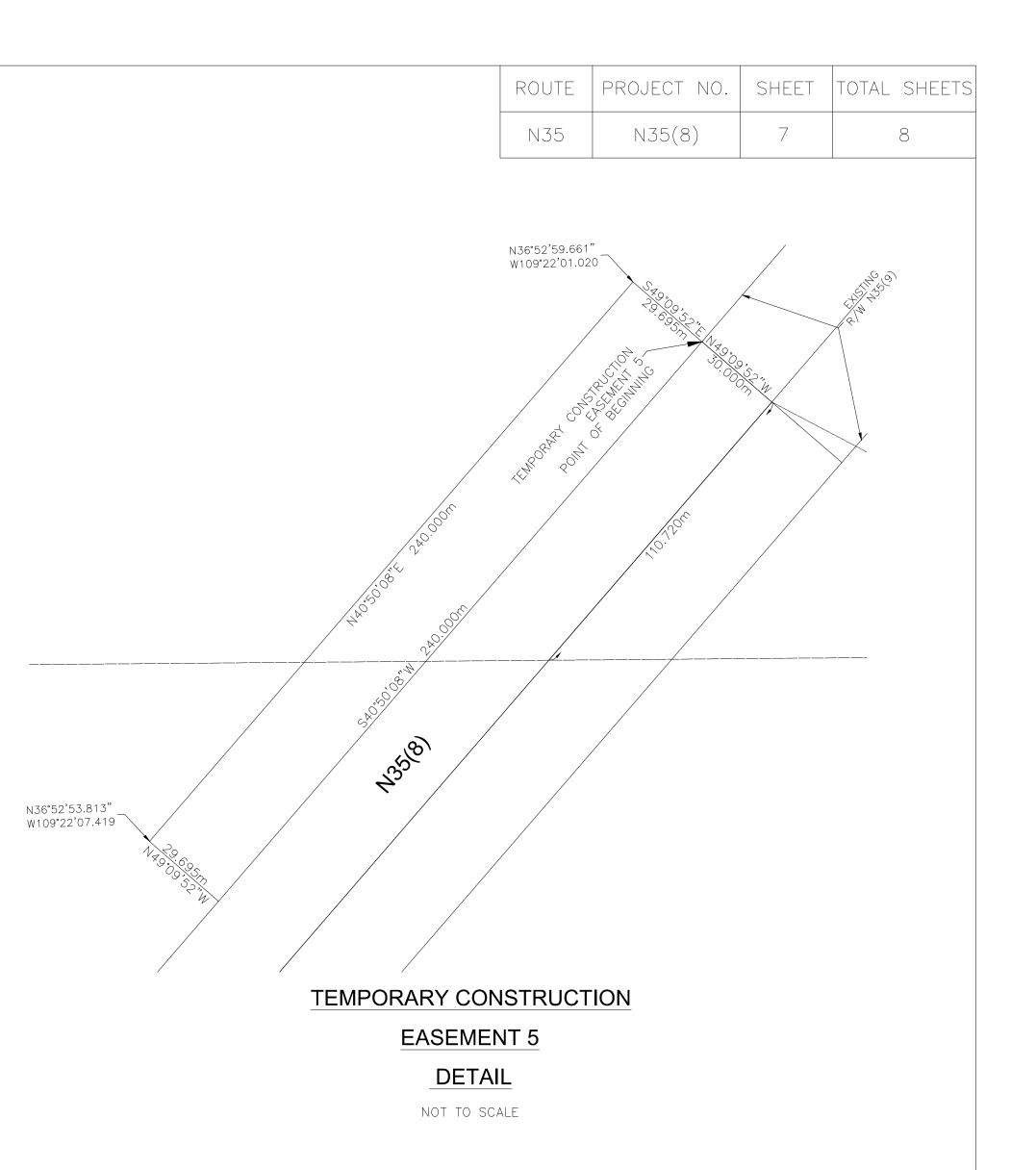
|--|

	JLIND
\odot	FOUND MONUMENT AS NOTED IN POINT TABLE
	SECTION LINE
	CENTERLINE – ALIGNMENT
	NEW RIGHT OF WAY
	EXISTING RIGHT OF WAY
PI	INTERSECTION OF TANGENTS
PC	CURVE BEGINNING
PT	CURVE TERMINUS
POB	POINT OF BEGINNING
POT	POINT OF TERMINUS
BLM	BUREAU OF LAND MANAGEMENT
BCF	BRASS CAP, FLUSH
ACF	ALUMINUM CAP, FLUSH
SCP	SURVEY CONTROL POINT
IB	IRON BAR





\PROJECTS\2017\1017064.15 N35 Sweetwater\CAD\ROW PLAT.

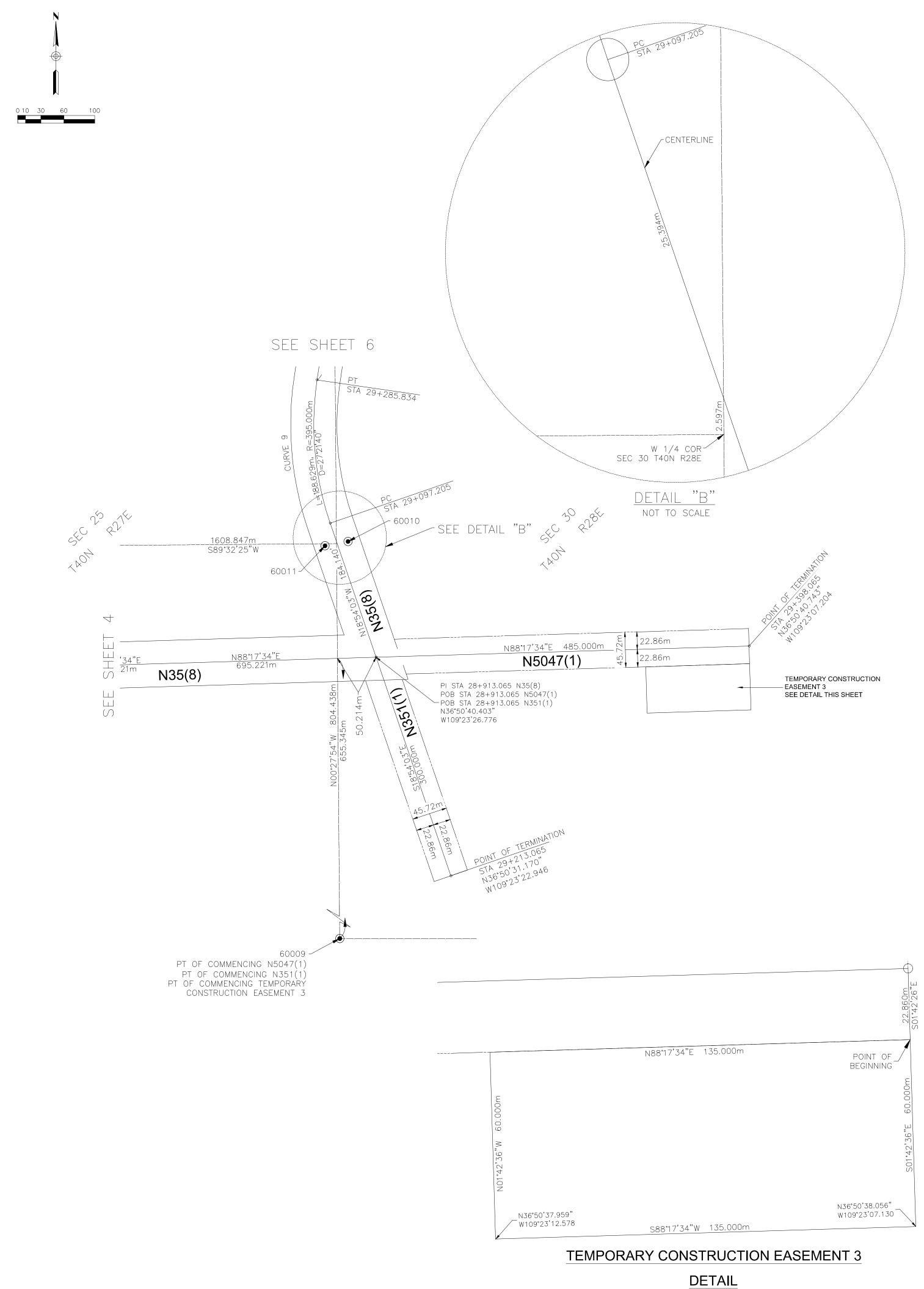


<u>LEGEND</u>

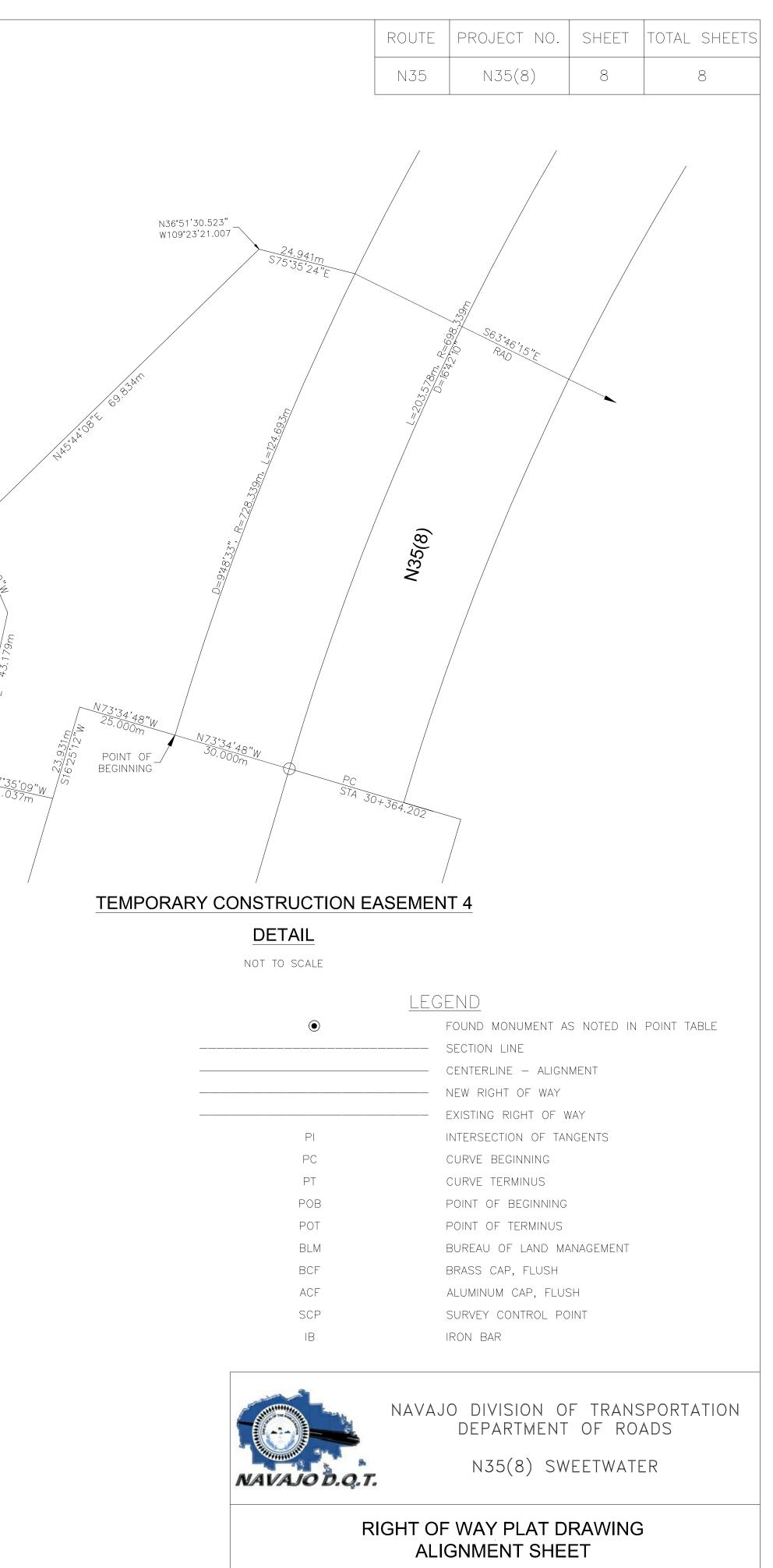
\odot	FOUND MONUMENT AS NOTED IN POINT TABLE
	SECTION LINE
	CENTERLINE – ALIGNMENT
	NEW RIGHT OF WAY
	EXISTING RIGHT OF WAY
PI	INTERSECTION OF TANGENTS
PC	CURVE BEGINNING
PT	CURVE TERMINUS
РОВ	POINT OF BEGINNING
POT	POINT OF TERMINUS
BLM	BUREAU OF LAND MANAGEMENT
BCF	BRASS CAP, FLUSH
ACF	ALUMINUM CAP, FLUSH
SCP	SURVEY CONTROL POINT
IB	IRON BAR



ALIGNMENT SHEET			
DESIGNED BY: AJS	REVISED:		ed Land Surve
DRAWN BY: CSD	BY:		47537 JASON P.
DATE:12/23/2021	Dibble	7678 North 16th Street Suite 300	GRAHAM
DWG:	Engineering	Phoenix, AZ 85020 P 602.957.1155	Signed 1216
			7.00



NOT TO SCALE



N36°51'26.208" W109°23'23.975

DWG:	Engineering	Phoenix, AZ 85020 P 602.957.1155
DATE:12/23/2021	Dibble	7878 North 16th Street Suite 300
DRAWN BY: CSD	BY:	
DESIGNED BY: AJS	REVISED:	



Legal Description for Navajo Route 35(8)

Right of Way

Navajo Route 35(8)

The right of way for Navajo Route 35(8) with the following described centerline, for a distance of 12.417 kilometers, situated in a portion of the Navajo Nation located in Township 40 North, Range 27 East, Sections 21, 22, 25, 26, 27, 28 & 29 and Township 40 North, Range 28 East, Sections 8, 17, 18, 19 & 30 of the Gila and Salt River Meridian, Apache County, Arizona. the following described Navajo Route 35(8) 1, 2 & 4 centerline alignment is shown on right of way drawing N35(8), attached hereto;

Commencing at the BLM brass cap found at the West 1/4 corner of said Section 28, from which the BLM brass cap found at the Northwest corner of said Section 28 bears North 00 degrees 27 minutes 57 seconds West, a distance of 804.459 meters;

Thence departing the West line of the Northwest quarter of said Section 28, South 61 degrees 54 minutes 08 seconds West, a distance of 458.173 meters to Station 21+441.450, also being the POINT OF BEGINNING of the said centerline, from which the right of way alignment is described as 60 meters in width, lying 30 meters on each side of the following described centerline;

Thence North 73 degrees 04 minutes 32 seconds East, a distance of 199.958 meters to PC Station 21+641.408 and the beginning of Curve 1, to the left, having a radius of 1163.899 meters;

Thence continuing along said curve through a central angle of 16 degrees 44 minutes 59 seconds, an arc length of 340.250 meters to PT Station 21+981.658;

Thence North 56 degrees 19 minutes 33 seconds East, a distance of 871.936 meters to PC Station 22+853.594, and the beginning of Curve 2, to the right, having a radius of 2327.797 meters;

Thence continuing along said curve through a central angle of 18 degrees 12 minutes 04 seconds, an arc length of 739.470 meters to PT Station 23+593.064;

Thence North 74 degrees 31 minutes 37 seconds East, a distance of 538.277 meters to PC Station 24+131.341 and the beginning of Curve 3, to the right, having a radius of 872.924 meters;

Thence continuing along said curve through a central angle of 19 degrees 21 minutes 48 seconds, an arc length of 295.007 meters to PT Station 24+426.348;

Thence South 86 degrees 06 minutes 35 seconds East, a distance of 214.628 meters to PC Station 24+640.976, and the beginning of Curve 4, to the right, having a radius of 395.000 meters;

Thence continuing along said curve through a central angle of 51 degrees 36 minutes 04 seconds, an arc length of 355.741 meters to PT Station 24+996.718;

Thence South 34 degrees 30 minutes 31 seconds East, a distance of 291.146 meters to PC Station 25+287.863, and the beginning of Curve 5, to the left, having a radius of 395.000 meters;

Thence continuing along said curve through a central angle of 51 degrees 10 minutes 45 seconds, an arc length of 352.831 meters to PT Station 25+640.694;

Thence South 85 degrees 41 minutes 16 seconds East, a distance of 638.871 meters to PC Station 26+279.565, and the beginning of Curve 6, to the right, having a radius of 1163.899 meters;

Thence continuing along said curve through a central angle of 17 degrees 23 minutes 00 seconds, an arc length of 353.120 meters to PT Station 26+632.685;

Thence South 68 degrees 18 minutes 16 seconds East, a distance of 163.416 meters to PC Station 26+796.101, and the beginning of Curve 7, to the left, having a radius of 2327.797 meters;

Thence continuing along said curve through a central angle of 08 degrees 56 minutes 18 seconds, an arc length of 363.150 meters to PT Station 27+159.251;

Thence South 77 degrees 14 minutes 35 seconds East, a distance of 617.851 meters to PC Station 27+777.102, and the beginning of Curve 8, to the left, having a radius of 1745.848 meters;

Thence continuing along said curve through a central angle of 14 degrees 27 minutes 52 seconds, an arc length of 440.742 meters to PT Station 28+217.844;

Thence North 88 degrees 17 minutes 34 seconds East, a distance of 695.221 meters to PI Station 28+913.065;

Thence North 18 degrees 54 minutes 03 seconds West, a distance of 184.140 meters to PC Station 29+097.205, and the beginning of Curve 9, to the right, having a radius of 395.000 meters;

Thence continuing along said curve through a central angle of 27 degrees 21 minutes 40 seconds, an arc length of 188.629 meters to PT Station 29+285.834;

Thence North 8 degrees 27 minutes 37 seconds East, a distance of 424.198 meters to PC Station 29+710.032, and the beginning of Curve 10, to the right, having a radius of 3491.695 meters;

Thence continuing along said curve through a central angle of 07 degrees 57 minutes 36 seconds, an arc length of 485.087 meters to PT Station 30+195.119 also being a point where the right of way is described as 100 meters in width, lying 55 meters left and 45 meters right of the following described centerline;

Thence North 16 degrees 25 minutes 12 seconds East, a distance of 169.083 meters to PC Station 30+364.202, also being a point where the right of way is described as 60 meters in width, lying 30 meters each side of the following described centerline and the beginning of Curve 11, to the right, having a radius of 698.339 meters;

Thence continuing along said curve through a central angle of 16 degrees 42 minutes 10 seconds, an arc length of 203.578 meters to PT Station 30+567.780;

Thence North 33 degrees 07 minutes 22 seconds East, a distance of 2126.501 meters to PC Station 32+694.281, and the beginning of Curve 12, to the right, having a radius of 1745.848 meters;

Thence continuing along said curve through a central angle of 07 degrees 42 minutes 46 seconds, an arc length of 235.017 meters to PT Station 32+929.300;

Thence North 40 degrees 50 minutes 08 seconds East, a distance of 928.924 meters to POT Station 33+858.224 from which the North quarter corner of the aforesaid Section 17, monumented with a BLM brass cap, bears South 62 degrees 16 minutes 02 seconds East, 175.929 meters.

The described right of way of Navajo Route N35(8) contains 74.837 hectares, more or less.



Legal Description for Navajo Sweetwater Chapter House Access Road

Right of Way

Navajo Sweetwater Chapter House Access Road

The right of way for Navajo Sweetwater Chapter House Access Road with the following described centerline, for a distance of 0.281 kilometers, situated in a portion of the Navajo Nation located in Township 40 North, Range 27 East, Section 26 of the Gila and Salt River Meridian, Apache County, Arizona. The following described Navajo Sweetwater Chapter House Access Road centerline alignment is shown on right of way drawing N35(8), attached hereto;

Commencing at the BLM brass cap found at the West 1/4 corner of said Section 26, from which the Northwest corner of said Section 26 bears North 00 degrees 27 minutes 55 seconds West, a distance of 804.531 meters;

Thence along the West line of the Northwest quarter of said Section 26, North 00 degrees 27 minutes 55 seconds West, a distance of 620.107 meters;

Thence departing said West line, North 89 degrees 32 minutes 05 seconds East, a distance of 172.483 meters to Station 0+000.000, also being the POINT OF BEGINNING of the herein described centerline, from which the right of way alignment is described as 36 meters in width, lying 18 meters on each side of the following described centerline, said point being the beginning of Curve 1, to the right, whose center bears South 86 degrees 35 minutes 25 seconds West, a distance of 60.00 meters;

Thence continuing along said curve through a central angle of 37 degrees 03 minutes 13 seconds, an arc length of 38.802 meters to PRC Station 0+038.802 and the beginning of Curve 2, to the left, having a radius of 35.000 meters;

Thence continuing along said curve through a central angle of 58 degrees 23 minutes 12 seconds, an arc length of 35.667 meters to PT Station 0+074.469;

Thence South 24 degrees 44 minutes 34 seconds East, a distance of 31.492 meters to PC Station 0+105.961 and the beginning of Curve 3, to the right, having a radius of 100.000 meters;

Thence continuing along said curve through a central angle of 43 degrees 51 minutes 23 seconds, an arc length of 76.544 meters to PT Station 0+182.505;

Thence South 19 degrees 06 minutes 49 seconds West, a distance of 48.673 meters to PC Station 0+231.178, and the beginning of Curve 4, to the left, having a radius of 40.000 meters;

Thence continuing along said curve through a central angle of 43 degrees 17 minutes 23 seconds, an arc length of 30.222 meters to PT Station 0+261.400;

Thence South 24 degrees 10 minutes 35 seconds East, a distance of 7.009 meters to PC Station 0+268.409 and the beginning of Curve 5, to the right, having a radius of 25.000 meters;

Thence continuing along said curve through a central angle of 28 degrees 29 minutes 19 seconds, an arc length of 12.431 meters to PT Station 0+280.840;

Thence South 04 degrees 18 minutes 44 seconds West, a distance of .303 meters to POT Station 0+281.144 on the north line of Navajo Route 35(8) right of way at Station 25+744.990;

Thence South 04 degrees 18 minutes 44 seconds West, a distance of 30.000 meters to POT Station 0+311.144 on the centerline of Navajo Route 35(8) at Station 25+744.990.

The described right of way of Navajo Sweetwater Chapter House Access Road contains 1.012 hectares, more or less.



Legal Description for Navajo Route 351(1)

Right of Way

Navajo Route 351(1)

The right of way for Navajo Route 351(1) with the following described centerline, for a distance of 0.300 kilometers, situated in a portion of the Navajo Nation located in Township 40 North, Range 28 East, Section 30 of the Gila and Salt River Meridian, Apache County, Arizona. The following described Navajo Route 351(1) centerline alignment is shown on right of way drawing N35(8), attached hereto;

Commencing at the BLM brass cap found at the Southwest corner of said Section 30, from which the West 1/4 corner of said Section 30 bears North 00 degrees 27 minutes 54 seconds West, a distance of 804.438 meters;

Thence along the West line of the Southwest quarter of said Section 30, North 00 degrees 27 minutes 54 seconds West, a distance of 655.345 meters to the centerline of N35(8);

Thence along said centerline, North 88 degrees 17 minutes 34 seconds East, a distance of 50.214 meters to Station 28+913.065, also being the POINT OF BEGINNING of the herin described centerline, from which the right of way alignment is described as 45.720 meters in width, lying 22.860 meters on each side of the following described centerline;

Thence South 18 degrees 54 minutes 03 seconds East, a distance of 300.000 meters to POT Station 29+213.065.

The described right of way of Navajo Route 351(1) contains 1.372 hectares, more or less.



Legal Description for Navajo Route 5047(1)

Right of Way

Navajo Route 5047(1)

The right of way for Navajo Route 5047(1) with the following described centerline, for a distance of 0.485 kilometers, situated in a portion of the Navajo Nation located in Township 40 North, Range 28 East, Section 30 of the Gila and Salt River Meridian, Apache County, Arizona. The following described Navajo Route 5047(1) centerline alignment is shown on right of way drawing N35(8), attached hereto;

Commencing at the BLM brass cap found at the Southwest corner of said Section 30, from which the West 1/4 corner of said Section 30 bears North 00 degrees 27 minutes 54 seconds West, a distance of 804.438 meters;

Thence along the West line of the Southwest quarter of said Section 30, North 00 degrees 27 minutes 54 seconds West, a distance of 655.345 meters to the centerline of N35(8);

Thence along said centerline, North 88 degrees 17 minutes 34 seconds East, a distance of 50.214 meters to Station 28+913.065, also being the POINT OF BEGINNING of the herein described centerline, from which the right of way alignment is described as 45.720 meters in width, lying 22.860 meters on each side of the following described centerline;

Thence North 88 degrees 17 minutes 34 seconds East, a distance of 485.000 meters to POT Station 29+398.065.

The described right of way of Navajo Route 5047(1) contains 2.217 hectares, more or less.



TEMPORARY CONSTRUCTION EASEMENT 1

TEMPORARY CONSTRUCTION EASEMENT 1

A parcel of land situated in a portion of the Navajo Nation located in Township 40 North, Range 27 East, Section 29 of the Gila and Salt River Meridian, Apache County, Arizona. the following described Temporary Construction Easement 1 is shown on right of way drawing N35(8), attached hereto;

Commencing at the BLM brass cap found at the West quarter corner of Section 28, from which the BLM brass cap found at the Northwest corner of said Section 28 bears North 00 degrees 27 minutes 57 seconds West, a distance of 804.459 meters;

Thence departing the West line of the Northwest quarter of said Section 28, South 61 degrees 54 minutes 08 seconds West, a distance of 458.173 meters to the centerline of Navajo Route N35(8) at Station 21+441.450, also being the POINT OF BEGINNING of the herein described parcel;

Thence South 16 degrees 55 minutes 28 seconds East, a distance of 20.000 meters;

Thence South 73 degrees 04 minutes 32 seconds West, a distance of 100.000 meters;

Thence North 16 degrees 55 minutes 28 seconds East, a distance of 40.000 meters;

Thence North 73 degrees 04 minutes 32 seconds East, a distance of 100.000 meters ;

Thence South 16 degrees 55 minutes 28 seconds East, a distance of 20.000 meters to the Point of Beginning.

The described parcel contains 0.400 hectares, more or less.



TEMPORARY CONSTRUCTION EASEMENT 2

TEMPORARY CONSTRUCTION EASEMENT 2

A parcel of land situated in a portion of the Navajo Nation located in Township 40 North, Range 27 East, Sections 22 & 27 of the Gila and Salt River Meridian, Apache County, Arizona. the following described Temporary Construction Easement 2 is shown on right of way drawing N35(8), attached hereto;

Commencing at the BLM brass cap found at the Southwest corner of said Section 22, from which the BLM brass cap found at the South 1/4 corner of said Section 22 bears South 89 degrees 24 minutes 36 seconds East, a distance of 807.088 meters;

Thence along the West line of the Northwest quarter of said Section 27, South 00 degrees 13 minutes 35 seconds East, a distance of 23.157 meters to the centerline of Navajo Route N35(8);

Thence along said centerline, North 74 degrees 31 minutes 37 seconds East, a distance of 191.987 meters to Station 23+900.000;

Thence departing said centerline, South 15 degrees 28 minutes 23 seconds East, a distance of 30.000 meters to the south right of way line of said Route N35(8) and the POINT OF BEGINNING of the herein described parcel;

Thence along said south right of way line, North 74 degrees 31 minutes 37 seconds East, a distance of 100.000 meters;

Thence departing said south right of way line, South 15 degrees 28 minutes 23 seconds East, a distance of 15.000 meters;

Thence South 56 degrees 05 minutes 31 seconds West, a distance of 15.811 meters;

Thence South 74 degrees 31 minutes 37 seconds West, a distance of 70.000 meters;

Thence North 87 degrees 02 minutes 17 seconds West, a distance of 15.811 meters;

Thence North 15 degrees 28 minutes 23 seconds West, a distance of 15.000 meters to the Point of Beginning.

The described parcel contains 0.193 hectares, more or less.



AUG 2021 PAGE 1 DIBBLE ENGINEERING PROJECT NO 1017064.15

TEMPORARY CONSTRUCTION EASEMENT 3

TEMPORARY CONSTRUCTION EASEMENT 3

A parcel of land situated in a portion of the Navajo Nation located in Section 30, Township 40 North, Range 28 East of the Gila and Salt River Meridian, Apache County, Arizona. The following described Temporary Construction Easement 3 is shown on right of way drawing N35(8), attached hereto;

Commencing at the BLM brass cap found at the Southwest corner of said Section 30, from which the West 1/4 corner of said Section 30 bears North 00 degrees 27 minutes 54 seconds West, a distance of 804.438 meters;

Thence along the West line of the Southwest quarter of said Section 30, North 00 degrees 27 minutes 54 seconds West, a distance of 655.345 meters to the centerline of Navajo Route N35(8);

Thence along said centerline, North 88 degrees 17 minutes 34 seconds East, a distance of 50.214 meters to Station 28+913.065, also being the centerline of Navajo Route 5047(1);

Thence continuing along said centerline of Navajo Route 5047(1), North 88 degrees 17 minutes 34 seconds East, a distance of 485.000 meters to POT Station 29+398.065;

Thence departing said centerline, South 01 degrees 42 minutes 26 seconds East, a distance of 22.860 meters to the south right of way line of said Route N5047(1) and the POINT OF BEGINNING of the herein described parcel;

Thence departing said south right of way line, South 01 degrees 42 minutes 36 seconds East, a distance of 60.000 meters;

Thence South 88 degrees 17 minutes 34 seconds West, a distance of 135.000 meters;

Thence North 01 degrees 42 minutes 36 seconds West, a distance of 60.000 meters to the aforesaid south right of way line of N5047(1);

Thence along said south right of way line, North 88 degrees 17 minutes 34 seconds East, a distance of 135.000 meters to the Point of Beginning.

The described parcel contains 0.810 hectares, more or less.



TEMPORARY CONSTRUCTION EASEMENT 4

TEMPORARY CONSTRUCTION EASEMENT 4

A parcel of land situated in a portion of the Navajo Nation located in Section 19, Township 40 North, Range 28 East of the Gila and Salt River Meridian, Apache County, Arizona. the following described Temporary Construction Easement 4 is shown on right of way drawing N35(8), attached hereto;

Commencing at the BLM brass cap found at the Southwest corner of said Section 19, from which the South 1/4 corner of said Section 19 bears North 89 degrees 32 minutes 07 seconds East, a distance of 768.287 meters;

Thence along the South line of the Southwest quarter of said Section 19, North 89 degrees 32 minutes 07 seconds East, a distance of 73.821 meters to the centerline of N35(8), said point lying in a curve whose center bears South 78 degrees 39 minutes 46 seconds East, a distance of 3491.695 meters;

Thence along said curve through a central angle of 05 degrees 04 minutes 58 seconds, an arc length of 309.753 meters to PT Station 30+195.119;

Thence continuing North 16 degrees 25 minutes 12 seconds East, a distance of 169.083 meters to PC Station 30+364.202;

Thence departing said centerline, North 73 degrees 34 minutes 48 seconds West, a distance of 30.000 meters to the POINT OF BEGINNING of the herein described parcel;

Thence North 73 degrees 34 minutes 48 seconds West, a distance of 25.000 meters;

Thence South 16 degrees 25 minutes 12 seconds West, a distance of 23.931 meters;

Thence North 77 degrees 35 minutes 09 seconds West, a distance of 21.037 meters;

Thence North 12 degrees 17 minutes 45 seconds East, a distance of 43.179 meters;

Thence North 23 degrees 16 minutes 59 seconds West, a distance of 22.836 meters;

Thence North 45 degrees 44 minutes 08 seconds East, a distance of 69.834 meters;

Thence South 75 degrees 35 minutes 24 seconds East, a distance of 24.941 meters to a point lying in a curve whose center bears South 63 degrees 46 minutes 15 seconds East, a distance of 728.339 meters;

Thence southwesterly along said curve through a central angle of 09 degrees 48 minutes 33 seconds, an arc length of 124.693 meters to the Point of Beginning.

The described parcel contains 0.626 hectares, more or less.



TEMPORARY CONSTRUCTION EASEMENT 5

TEMPORARY CONSTRUCTION EASEMENT 5

A parcel of land situated in a portion of the Navajo Nation located in Sections 8 and 17, Township 40 North, Range 28 East of the Gila and Salt River Meridian, Apache County, Arizona. the following described Temporary Construction Easement 5 is shown on right of way drawing N35(8), attached hereto;

Commencing at the BLM brass cap found at the Northwest corner of said Section 17, from which the North 1/4 corner of said Section 17 bears North 89 degrees 31 minutes 21 seconds East, a distance of 804.392 meters;

Thence along the North line of the Northwest quarter of said Section 17, North 89 degrees 31 minutes 21 seconds East, a distance of 576.266 meters to the centerline of N35(8);

Thence along said centerline, North 40 degrees 50 minutes 08 seconds East, a distance of 110.720 meters;

Thence departing said centerline, North 49 degrees 09 minutes 52 seconds West, a distance of 30.000 meters to the POINT OF BEGINNING of the herein described parcel;

Thence along the northwesterly right of way line of the aforesaid N35(8), South 40 degrees 50 minutes 08 seconds West, a distance of 240.000 meters;

Thence departing said northwesterly right of way line, North 49 degrees 09 minutes 52 seconds West, a distance of 29.695 meters;

Thence North 40 degrees 50 minutes 08 seconds East, a distance of 240.000 meters;

Thence South 49 degrees 09 minutes 52 seconds East, a distance of 29.695 meters to the Point of Beginning.

The described parcel contains 0.713 hectares, more or less.



DIBBLE ENGINEERING PROJECT NO 1017064.15