

July 25, 2019

The Honorable Kimberly D. Bose, Secretary Federal Energy Regulatory Commission 888 First Street NE Washington, D.C. 20426

RE: FERC Docket No. P-14227-003

Lake Elsinore Advanced Pumped Storage (LEAPS) Project

- 1. Comments Regarding the City's Ownership of the "Lower Reservoir";
- 2. Comments Regarding Nevada Hydro's Response dated April 3, 2018 to Commission's January 3, 2018 Deficiency Request for Additional Information (request nos. 6 and 7) and Revised Exhibit A and B to the Final License Application submitted in Response to Commission's January 22, 2019 Request for Additional Information and Comments on Study Plans (request no. 1, entitled "Revised Exhibits");
- 3. Comments Regarding Nevada Hydro's Supplemental Responses dated September 13, 2018 to Commission's January 3, 2018 Deficiency Request for Additional Information (request nos. 6 and 7) and;
- 4. Request for Off the Record Meeting

Dear Secretary Bose:

We are writing concerning the Final License Application ("FLA") for the Lake Elsinore Advanced Pumped Storage ("LEAPS") Project, Project No. 14227, submitted by project applicant Nevada Hydro Company ("Nevada Hydro").

The City of Lake Elsinore ("City") has been highly participatory in the licensing process, having commented to Nevada Hydro's May 31, 2017 Notification of Intent to File License Application and, following that, submitting several additional study requests on December 1, 2017. The City has, when requested, submitted information to Nevada Hydro regarding its study plans concerning traffic and visual impacts.

Recently, the Commission allowed Nevada Hydro to revise the project's minimum operating level in Lake Elsinore, which serves as the "lower reservoir" for the LEAPS Project. The "new minimum operating level" for the Lake was changed from elevation 1,240 feet mean sea level ("msl") to 1,235 feet msl. This change was allowed without soliciting input from the City or other stakeholders.

The lowering of the LEAPS Project's minimum operating range elevation in the Lake significantly expands use of the Lake beyond the water storage easement rights held by the Elsinore Valley Municipal Water District ("EVMWD"), legal rights which Nevada Hydro directly relies upon for operation of the LEAPS Project in the Lake.

951.674.3124 130 S. Main Street Lake Elsinore, CA 92530 www.lake-elsinore.org The Honorable Kimberly D. Bose, Secretary July 25, 2019 Page 2 of 8

Our review of the entire chain of correspondence dating back to the Commission's January 3, 2018 Request for Additional Information and ending with the submittal of revised Exhibits A and B to the FLA earlier this year reveals an alarming lack of critical information leading up to this change in the project.

Our intent is to close what we believe is a widening informational gap and explain that the informational gap has been hastened because EVMWD is not allowed to effectively participate in the licensing process by way of its settlement agreement with Nevada Hydro.

1. Comments Regarding the City's Ownership of the "Lower Reservoir"

The City's ownership of the real estate comprising the Lake was granted by the State of California in 1993. For reference, we have attached a copy of the State's various grants as Attachment A. The Lake was then part of the California State Park System known as the "Lake Elsinore Recreation Area." (Cal. Uncod. Init. Measures & Stats. Deering's 1974–23.) By way of a Quitclaim Deed,

"the State of California ... hereby quitclaims to the City of Lake Elsinore ... all of its right, title and interest in and to the [Lake Elsinore Recreation Area.]" (Attachment A, p. 1.)

The State's grant was made "subject to the express condition that the real property herein conveyed shall be used, maintained, and improved by the City for public park and recreation purposes in perpetuity." (*Id.*)

The vast real estate interest granted the City is burdened with a water storage easement granted by the State to EVMWD. To EVMWD, the State reserved an "Easement Deed for Flood and Water Storage and Related Appurtenances" to use:

"the Lake Elsinore State Recreation Area ... as a water storage facility to receive, use, store withdraw and sell any and all waters above water level elevation 1240 feet above sea level" (Attachment A, pp. 10-11, hereinafter the "Water Storage Easement.")

This easement is a critical document that FERC's legal team should be aware of. The Lake will be used to store Nevada Hydro's project water which will be purchased from a third party and transported to the Lake. This is contemplated in both the "Consent Judgment" entered into between Nevada Hydro and EVMWD and the related settlement agreement. Copies of the Consent Judgment and the "Agreement for Settlement and Release of Claims" ("Settlement Agreement") are attached hereto as Attachments B and C, respectively. The Consent Judgment provides:

"The Water Management Services to be provided by the District shall include facilitating, at Hydro's cost ..., the purchase, importation, *and storage* of fifteen thousand acre feet (15,000 AF) of water to be introduced into Lake Elsinore" (Attachment B, p. 5, \P 2, italics added.)

The Honorable Kimberly D. Bose, Secretary July 25, 2019 Page 3 of 8

That intent to use the Lake to store Nevada Hydro's water is also evidenced in the Settlement Agreement. "Exhibit 2" to the Settlement Agreement includes the "term sheet" for Nevada Hydro's storage of its water in the Lake. The term sheet provides for a:

"proposed Water Supply and Storage Agreement which would allow Hydro to purchase, import, and store 15,000 AF of water in Lake Elsinore" (Attachment C, p. 37, ¶ 1.)

The initial 9,000 acre feet of water is defined in the term sheet as "Stored Water." That Nevada Hydro owns the water is also made clear:

"... District will procure water ... in sufficient amounts, including actual conveyance losses, to establish and maintain a 15,000 AF pool of water in Lake Elsinore for use in connection with the operation of the LEAPS Project ('Hydro Water'). Hydro will be responsible for all costs associated with the securing and delivering the Hydro Water to Lake Elsinore" (Attachment C, p. 37, \P 1(a).)

The decision to use the Lake to store Nevada Hydro's water (that is, the "Hydro Water") has a significant consequence: EVMWD's Water Storage Easement does not allow for *withdrawal* of that stored water when the Lake is below elevation 1,240 feet.¹ We discuss that restriction in greater detail below in connection with the Commission's recent decision regarding the minimum operation level in the "lower reservoir."

That a major hydroelectric project license would proceed on an easement right where the public agency *and owner* of the underlying vast real estate interest (namely, the City) has declined to give its consent is not unprecedented but has led to failed applications in at least two instances we have found.

In *Metro Hydroelectric Company, LLC*, 121 F.E.R.C. ¶ 61,049 (2007), the owner of a public park (Metro Parks) was faced with a proposed hydroelectric project in a park in which the applicant held an easement. Metro Park successfully denied the applicant access to the park. Without this access, the Commission determined to terminate the license process. (*See also, Metro Hydroelectric Co. LLC v. Metro Parks*, 541 F.3d 605 (6th Cir. 2008).)

In *BOST1 Hydroelectric LLC, Three Rivers Park District*, 133 F.E.R.C. ¶ 62,027 (2010), the applicant (which held no property rights to the park site) and Three Rivers Park District filed competing applications for similar hydroelectric projects. The Commission in *BOST1* adroitly addressed the rather huge hurdle posed if an applicant ultimately finds that condemnation is necessary in a project involving park lands. Section 21 of the Federal Power Act limits the use of eminent domain to acquire any lands included within any public park, recreation area, or wildlife refuge established under state or local law. (16 U.S.C. § 814.) While ruling that Section

¹ The City acknowledges that the State of California separately quitclaimed to EVMWD the "water rights" in the Lake. (See Exhibit A, pp. 20-21, "Quitclaim Deed for Water Rights.") That water right encompasses the naturally occurring water within the Lake and does *not* include a specific lake level restriction. However, the LEAPS Project does not propose to use *that* water; Nevada Hydro and EVMWD have agreed that Nevada Hydro will purchase water from a third party and store *Nevada Hydro's* water in the Lake which squarely falls under the Water Storage Easement. (*See* Exhibit A, pp. 10-11.)

The Honorable Kimberly D. Bose, Secretary July 25, 2019 Page 4 of 8

21 does not necessarily pose a "permanent legal barrier" to licensing, the Commission warned that "BOST1 does bear the risk of losing its investment of effort and capital if it ultimately is unable to acquire necessary rights." (133 F.E.R.C. \P 62,027, fn. 7.) That admonition did indeed come to fruition six years later when BOST1's application was dismissed. (156 F.E.R.C. \P 61,044.)

Given the Lake was part of the California's State Park System prior to the passage of Energy Policy Act of 1992 and the State's grant to the City in 1993 requires the continued use of the Lake for "public park and recreation purposes," the City simply notes its position that its property interest in the Lake is not subject to condemnation by the applicant under Section 21.²

2. Comments Regarding Nevada Hydro's Response dated April 3, 2018 to Commission's January 3, 2018 Deficiency Request for Additional Information (request nos. 6 and 7) and Revised Exhibit A and B to the Final License Application submitted in Response to Commission's January 22, 2019 Request for Additional Information and Comments on Study Plans (request no. 1, entitled "Revised Exhibits")

On January 3, 2018, the Commission posed a series of information requests to Nevada Hydro, including information identifying the sources of supplemental water to "maintain Lake Elsinore above 1,240 feet" (request no. 6) and how Nevada Hydro intended to "retain enough control over the operation of Lake Elsinore to ensure that it can meet any Commission license requirements" (request no. 7). (FERC eLibrary Accession No. 20180103-3012, Schedule B at B-2, B-3.)

Nevada Hydro responded on April 3, 2018. (FERC eLibrary Accession No. 20180403-4006.) As for its response to item no. 6, Nevada Hydro submitted a "Privilege" disk. (Page 6.) Earlier this year, the City learned for the first time the nature of that so-called "privileged" information from the Commission's correspondence. The Commission's January 22, 2019 Request for Additional Information states, in part:

"In response to item 6, you [Nevada Hydro] state that the proposed LEAPS Project would be capable of operating when extended drought conditions result in water levels in Lake Elsinore to fall below 1,240 mean sea level (msl), because the project's intake/outlet facilities would be able to intake water at a range of water levels below 1,235. This response appears to change the proposed project operation" (FERC eLibrary Accession No. 20190122-3014, Schedule A at A-1.)

The Commission then instructed Nevada Hydro to "amend your FLA by filing a revised Exhibit A that reflects your new minimum operating level and a revised Exhibit B that states your new

² The adoption date of the Energy Policy Act of 1992 (Pub. L. No. 102-486, 106 Stat. 2776) sets the cutoff date on a licensee's ability to use eminent domain on state and local park lands:

[&]quot;...no licensee may use the right of eminent domain under this section to acquire any lands or other property that, prior to the date of enactment of the Energy Policy Act of 1992 [enacted Oct. 24, 1992], were owned by a State or political subdivision thereof and were part of or included within any public park, recreation area or wildlife refuge established under State or local law." (18 U.S.C. § 814.)

The Honorable Kimberly D. Bose, Secretary July 25, 2019 Page 5 of 8

proposal to operate during both normal and drought conditions." (*Id.*) Nevada Hydro dutifully submitted revised Exhibits A and B on February 19, 2019. (FERC eLibrary Accession No. 20190221-4001 [V18 SA 1 – Revised FLA Exhibit A; V18 SA 1 – Revised FLA Exhibit B].)

Eight days following the Commission's request for the revised exhibits, Nevada Hydro's water quality consultant Dr. Michael Anderson issued the "Final Report" concerning project water quality impacts in response to study requests 4 and 7. (FERC eLibrary Accession No. 20190221-4001(V18 E1 1-Study 4 & 7.) Dr. Anderson clearly anticipated the Commission's notice to Nevada Hydro allowing the changed project just eight days earlier and devoted a full ten pages of the report to "Scenario 1: 1235 ft (low lake level)" in assessing the effects of LEAPS on water quality in the Lake.

The right to store supplemental water in the Lake – 15,000 acre-feet of water proposed to be imported into the Lake by Nevada Hydro to prime the LEAPS Project – relies on the Water Storage Easement held by EVMWD. As noted above, that easement only allows the withdrawal of stored water from the Lake when its level is above elevation 1,240 feet. (See Attachment A, p. 11, providing an easement to "receive, use, store withdraw and sell any and all waters above water level elevation 1240 feet above sea level")

The right to withdraw stored water from the Lake *below elevation 1,240 feet* is a right held by the City of Lake Elsinore as the repository of all rights in the Lake granted under the Quitclaim Deed, excepted only by those limited rights specifically granted to EVMWD. In recasting the LEAPS Project's "lower reservoir" operating level from a minimum of 1,240 feet to a minimum of 1,235 feet, the license application for the first time goes well beyond the water withdrawal rights held by EVMWD under the Water Storage Easement.

It is worth noting that in the prior iteration of the LEAPS Project, the "Final Application for License of Major Unconstructed Project (Project No. 11858) Lake Elsinore Advanced Pumped Storage Project," the LEAPS Project hemmed tightly to EVMWD's rights under its Water Storage Easement. Then, the proposed operating range of the project in the Lake was preserved between elevations 1,240 and 1,247 feet far into the licensing process,³ thereby not exceeding EVMWD's Water Storage Easement to "receive, use, store withdraw and sell and any and all waters above the water level elevation 1240 feet …."

We respectfully submit that the Commission should have solicited comments from the City and stakeholders prior to allowing Nevada Hydro to change the project. We further submit, in changing the project, Nevada Hydro is demonstrably short of being able to someday satisfy the Article 5 requirements with respect to the operating range component because the LEAPS Project cannot be operated in a manner that results in the withdraw of Nevada Hydro's *stored* water below 1,240 feet under the Water Storage Easement.

The City cannot put it more directly: neither Nevada Hydro nor EVMWD possess the legal right to withdraw stored water from the Lake below elevation 1,240 feet msl. In facilitating this "new

³ The Final Environmental Impact Statement for Project No. 11858 stated that "the co-applicants propose to operate the lower reservoir (Lake Elsinore) between 1,240 and 1,247 feet msl." (FERC eLibrary Accession No. 20070130-4000 [08 LEAPS Section 3 Environmental Analysis, p. 3-39].)

The Honorable Kimberly D. Bose, Secretary July 25, 2019 Page 6 of 8

proposal" to lower the project's operating range in the Lake, the Commission appears to have undone, at least in part, Nevada Hydro's assertion that its settlement with EVMWD places Nevada Hydro in position to meet the Article 5 standard condition.

We next turn to Nevada Hydro's September 13, 2018 supplemental response, submitted through its legal counsel Winston & Strawn, to request no. 6 and request no. 7.

3. Comments Regarding Nevada Hydro's Supplemental Response dated September 13, 2018 to Commission's January 3, 2018 Deficiency Request for Additional Information (request nos. 6 and 7)

By letter dated September 13, 2018, Nevada Hydro's attorney Kimberly Ognisty announced with some fanfare the settlement of the long-running litigation between Nevada Hydro and EVMWD. (FERC eLibrary Accession No. 20180913-5130.) That litigation followed the Commission's dismissal of Project No. 11858 in 2011. Included with the correspondence was the Superior Court's "Consent Judgment." Ms. Ognisty goes on to conclude:

"As a result of settlement agreement and the Consent Judgment, the District and NHC have confirmed the District's role as the entity responsible for managing Lake Elsinore and confirmed that the District will continue in this role once the Project is operational." (Page 2.)

Missing from Ms. Ognisty's letter is the above-referenced Settlement Agreement between Nevada Hydro and EVMWD, which is included here as Attachment C.

While the agreement is titled "Agreement for Settlement and Release of Claims," it is fundamentally a document of forced servitude upon EVMWD. The City certainly respects that Nevada Hydro and EVMWD are entitled to resolve their lengthy lawsuit. But the Commission should understand that the settlement has come with the muzzling of the government agency – EVMWD – that holds the easement to store water in the Lake. The Settlement Agreement is direct on this point:

"3.01 <u>No Affirmative Opposition or Interference</u>. At no time shall EVMWD directly or indirectly oppose, interfere with, or cause any third party to oppose or interfere with, any effort or proceeding to entitle, develop or construct the Project, including without limitation, the pending FERC application for Project No. 14227, State Water Resources Control Board proceedings for water quality certification for the Project under Section 401 of the federal Clean Water Act ('401 Certification'), or proceedings before the United States Forest Service; nor shall EVMWD directly or indirectly prevent any consultant, lobbyist, or other third party from engaging or working with Hydro on the LEAPS Project." (Attachment C., pp. 5-6.)

In light of the fact that: (1) the governmental agency/owner of the real estate (the City) comprising a "lower reservoir" opposes the project, and (2) the governmental agency/holder of the easement (EVMWD) necessary to store water in this "lower reservoir" has been contractually gagged from commenting on the project, we are compelled to ask: is this normal in FERC licensing?

The Honorable Kimberly D. Bose, Secretary July 25, 2019 Page 7 of 8

Is the City the only participant in this process that is rather uncomfortable with, to use Ms. Ognisty's words, "the District's role as the entity responsible for managing Lake Elsinore" when EVMWD is contractually prohibiting from commenting to the Commission about that role or potential operational problems with the LEAPS Project?

In continuing to process the FLA, the Commission finds itself complicit in the gagging of EVMWD, a governmental agency responsible for serving 148,587 residential customers and 3,767 commercial users in Riverside County, California.⁴

We submit that the legal issues raised by the "new proposal" on the minimum operating Lake level could have been avoided had Nevada Hydro been working in proper consultation with EVMWD as it had in Project No. 11858.

In giving Nevada Hydro free rein to plow through the licensing process without the benefit of EVMWD's towering institutional knowledge of the Lake has put all of us in a worse place and certainly led to the ill-advised "new proposal" minimum elevation discussed above. That EVMWD would be placed in the role "responsible for managing Lake Elsinore" once the "Project is operational" and yet be gagged under the provisions of the Settlement Agreement is, in our view, irresponsible. That this forced marriage could somehow ultimately meet the Commission's operational control mandates is, to us, unfathomable.

4. Request to Hold Off-the-Record Meeting consistent with Federal Regulations

The City has made much of its ownership rights in the Lake for good reason: the City is not entitled to consultation with the Commission under federal regulations despite the fact that the City holds, by a wide margin, the real estate rights to the "lower reservoir." (*Cf.*, 18 CFR § 2.1 regarding consultation with Indian tribes.)

Recognizing the limits placed on *ex parte* communications by 18 CFR 383.2201, the City nonetheless requests an opportunity to meet with Commission staff to fully discuss the factual and legal basis for the City's concerns as they relate to the lowering of the operational level of the Lake from 1,240 feet to 1,235 feet. As the Commission continues its review and considers project related conditions, it is critical that the decision makers have a full understanding of both the dynamic legal history and physical environment affecting the Lake.

⁴ Source: http://www.evmwd.com/depts/engineering/new_development/requesting_maps_or_drawings.asp

The Honorable Kimberly D. Bose, Secretary July 25, 2019 Page 8 of 8

Thank you for considering our position on these important issues facing the Lake and our community.

Sincerely,

Barbara Leibold City Attorney

cc: Mayor Manos and Members of the City Council
 Grant Yates, City Manager
 Jim Fargo, FERC (via overnight delivery)
 Rexford Wait, Nevada Hydro Company, Inc. (via overnight delivery)

20190726-5002 FERC PDF (Unofficial) 7/25/2019 8:50:37 PM

ATTACHMENT A

When Recorded Mail to:

THE CITY OF LAKE ELSINORE 130 South Main Street Lake Elsinore, CA 92530

ATTN: City Clerk

No recording fee required; this document is exempt from fee pursuant to Government Code Section 6103

STATE OF CALIFORNIA

QUITCLAIM DEED

Pursuant to the provisions of Chapter 57, Statutes of 1992, the STATE OF CALIFORNIA, through its duly appointed, qualified and acting Director of General Services with the approval of the Director of Parks and Recreation hereby quitclaims to the City of Lake Elsinore, a municipal corporation, and The Community Redevelopment Agency of Lake Elsinore all its right, title and interest in and to the real property in the County of Riverside, State of California described in the attached Exhibit "A", consisting of six pages, incorporated herein by this reference.

SPECIFICALLY INCLUDING an exclusive easement to utilize the surface of the water and to withdraw water in the lake for recreation and esthetic purposes, provided however, that City, its successors or assigns replace water so utilized so as not to deplete significantly the water in the lake.

EXCEPTING AND RESERVING therefrom Water Rights as described in Exhibit 1 attached hereto and incorporated herein by this reference; an Easement for Flood and Water Storage and Related Appurtenances for Water Management as described in Exhibit 2 attached hereto and incorporated herein by this reference, and an easement for Use and Operation, Access, Repair and Maintenance of Island Wells and Related Appurtenances as described in Exhibit 3 attached hereto and incorporated herein by this reference.

FURTHER EXCEPTING AND RESERVING to the State of California all mineral deposits as defined in Section 6407 of the Public Resources Code below a depth of 500 feet, without surface rights of entry.

THIS DEED IS MADE SUBJECT TO THE EXPRESS CONDITION that the real property herein conveyed shall be used, maintained, and improved by the City for public park and recreation purposes in perpetuity and that park and recreation improvements conform to the Lake Elsinore State Recreation Area General Plan adopted pursuant to Section 5002.2 of the Public Resources Code (as it may be amended pursuant to Government Code Section

254573

First American Title Company has recorded this instrument by request as an accommodation only and has not examined it for regularity and sufficiency or as to its effect upon the title to any real property that may be described herein. 65450 et sequitur). Upon any breach of these conditions by City, its successors or assigns, the State shall have a power of termination of the City's interest in the real property conveyed hereunder pursuant to Civil Code Section 885.010 et sequitur.

IN WITNESS WHEREOF, the State has caused this Quitclaim Deed to be executed this _______ day of _______ 1993.

DEPARTMENT OF GENERAL SERVICES

PHILLIP J. SALAMY, Assistant Chief Office of Real Estate and Design Services Tre 93-0565

APPROVED:

/

Department of Parks and Recreation Donald W. Murphy, Director

By: filaden lije

APPROVED:

By_ V. WEATHERS DWIGHT

Assistant Administrative Secretary State Public Works Board

COUNTY OF _SACRAMENTO

On ______June 18 ______, 19 93, before me, O.B. Ray III, a Notary Public personally appeared Phillip J. Salamy, Assistant Chief, Office of Real Estate and Design Services personally known to me (or proved to me on the basis of satisfactory evidence) to be the person(s) whose name(s) is/ are subscribed to the within instrument and acknowledged to me that he/she/they executed the same in his/her/their authorized capacity(ies), and that by his/her/their signature(s) on the instrument the person(s), or the entity upon behalf of which the person(s) acted, executed the instrument.

SS.

WITNESS my hand and official seal.

OFFICIAL SEAL 0. 8. RAY 11 OTARY PUBLIC - CALIFORNIA SACRAMENTO COUNTY Wy Comm. Expires Sept. 10, 199:

Kay II

NOTARY PUBLIC IN AND FOR THE STATE OF CALIFORNIA

EXHIBIT-Á

PARCEL 1:

. . * . . .

The Lake, as shown by Map 733 on file in the office of the County Recorder of the County of San Diego, by metes and bounds:

Beginning at the most Southerly corner of Lot 7 in Block "H", as shown upon said Map; thence Southerly, on the Westerly lines of Blocks "H", "F", and "E", to the Southwest corner of Lot 1 in Block "E", as shown upon said Map; thence Southwesterly, on the Northwesterly line of Lot 2 in Block "E", to the Northeasterly corner of Lot 13 in Block "D", as shown upon said Map; thence Westerly and Northwesterly, on the Northeasterly lines of Blocks "D" and "C", to the most Easterly corner of Lot 1 in Block "C", as shown upon said Map; thence Northeasterly, on a straight line, to the most Easterly corner of Block "D" of the Irish Ledlie Tract, a portion of Rancho La Laguna, as shown by Map on file in Book 1 page 36 of Maps, Riverside County Records; thence Westerly, on a straight line, to the most Southerly corner of Lot 30 in Block "B", as shown upon said Map No. 733; thence in a Northerly direction, on the Easterly line of said Block "B", to the most Southerly corner of Block 22 of Lake Shore Drive Addition, as shown on Map on file in Book 9 page 67 of Maps, Riverside County Records; thence Northeasterly and in an Easterly direction, on the Southerly boundary line of the Lake Shore Drive Addition, to the most Southerly corner of Lot 7 in Block "H" as shown upon said Map No. 733, and being the point of beginning.

PARCEL 2:

That portion of Machado, as shown by Map of Subdivision of Elsinore on file in Book 8 page 377 of Maps, San Diego County Records, and that portion of Block "D", as shown by Map of a portion of the La Laguna Rancho on file in Book 1 page 36 of Maps, Riverside County Records, described as follows:

Commencing at the most Westerly corner of Lot 30 in Block "B" of the Map of Subdivision of Elsinore, said Westerly corner being on the Southeasterly line of Riverside Street, as shown on said Map; thence South 53° 30' East 565.62 feet, on the Southwesterly line of said Lot 30, to Station No. 3, as shown on Map of La Laguna Rancho, above described; thence South 74° 15' East 931.39 feet, to the intersection with the Southeasterly Line of said Lot 30, Block "B", the true point of beginning; thence South 74° 15' East 3827.21 feet, to the Station No. 4, as shown on the Map of La Laguna Rancho; thence South 82° 33' West, on the Southerly Line of Block "D", as shown on Map of La Laguna Rancho, 4186.1 feet; thence North 16° 27' 30" East 1649.2 feet, to the true point of beginning.

PARCEL 3:

Parcel 3100-1B, in the City of Elsinore, County of Riverside, State of California, as filed in Book 61, Pages 7 to 8 inclusive of Records of Survey, in the Office of the County Recorder of said County.

PARCEL 4:

That portion of Lot 23 in Block "B" of Laguna Rancho, in the City of Lake Elsinore, County of Riverside, State of California, as per map recorded in Book 8, Page 377 of Maps, in the Office of the County Recorder of San Diego County, California, described as follows:

Beginning at the most westerly corner of said Lot 23; thence North 36° 30' 00" East, 495.00 feet along the easterly line of Riverside Street; thence South 53° 30' 00" East, 616.00 feet; thence South 36° 30' 00" West, 495.00 feet to the southwesterly line of said lot; thence North 53° 30' 00" West 616.00 feet along said southwesterly line to the point of beginning.

EXCEPT the southwesterly 120.00 feet.

PARCEL 5:

That portion of Lot 23 in Block "B" of Laguna Rancho, in the City of Lake Elsinore, County of Riverside, Stte of California, as per map recorded in Book 8, Page 377 of Maps, in the Office of the County Recorder of San Diego County, California, described as follows:

Beginning at the most westerly corner of said lot; thence South 53° 30' 00" East, 616.00 feet along the southwesterly line of said lot to the true point of beginning; thence continuing South 53° 30' 00" East, 1,001.00 feet along said southwesterly line to the most southerly corner of said lot; thence North 54° 30' 20" East, 520.49 feet; thence North 53° 30' 00" West, 1,161.87 feet; thence South 36° 30' 00" West, 495.00 feet to the true point of beginning.

EXCEPT the southwesterly 120.00 feet.

PARCEL 6:

The Southwesterly 17.35 acres of the Northeasterly 36 acres of Lot 23 in Block "B" of subdivision in Elsinore, as shown by Map on file in Book 8 page 377 of Maps, San Diego County Records;

Also that portion of Lot 23 in Block "B" of Subdivisions in Elsinore, as shown by Map on file in Book 8 page 377 of Maps, San Diego County Records, described as follows:

Beginning at the most Northerly corner of said Lot, said corner being at the intersection of the Southeasterly line of Riverside Street with the Southwesterly line of Lincoln Street, as shown on said Map; thence South 36° 30' West, along the Northwesterly line of said Lot, 6.25 chains; thence South 53° 30' East, to a point on the Southeasterly line of said Lot; thence Northeasterly along said Southeasterly line, to its intersection with the Southwesterly line of Lincoln Street, as shown on said Map; thence North 53° 30' West, along said Southwesterly line of Lincoln Street, to the point of beginning.

Together with that portion of the Southwesterly half of Lincoln Street, now abandoned, lying between the Northwesterly and the Southeasterly lines of said Lot, extended Northeasterly.

PARCEL 7:

. .

1.6

1.

That portion of Lot 22 in Block "B" of Rancho La Laguna, as shown by Map on file in Book 8 page 377 of Maps, San Diego County Records, particularly described as follows:

Beginning at the most Westerly corner of said Lot 22; thence South 53^o 30' East, along the Northeasterly line of Lincoln Street, to the most Southerly corner of said Lot; thence Northeasterly on the Southeasterly line of said Lot 22, to the most Southerly corner of that certain parcel of land conveyed to Camp Kiowa, a corporation, by Deed recorded October 1, 1948 in Book 1016 page 70 of Official Records, Riverside County Records; thence Northwesterly, on the Southwesterly line of the parcel conveyed to said Camp Kiowa, to a point in the Northwesterly line of said Lot 22; thence Southwesterly, on said Northwesterly line, to the point of beginning; also the Northeasterly half of Lincoln Street lying between the Southwesterly prolongation of the Northwesterly line of Lot 22 in Block "B" of Subdivision of La Laguna Rancho, as shown by Map on file in Book 8 page 377 of Maps, San Diego County Records, and the Southwesterly prolongation of the Southeasterly line of said Lot.

PARCEL 8:

Lots 23, 24, 25, 26, 27, 29, the East 25 feet of Lot 28, and the West half of Lot 30 in Block 11 of Lake Shore Drive Addition, as shown by Map on file in Book 9 pages 65, 66, and 67 of Maps, Riverside County Records.

PARCEL 9:

Lot 2, except the Northwesterly 25 feet thereof, and Lots 3 to 18, inclusive, in Block 5 of Lake Shore Drive Addition to Elsinore, as shown by Map on file in Book 9 pages 65, 66, and 67 of Maps, Riverside County Records.

PARCEL 10:

That portion of the Rancho La Laguna bounded by Acacia Drive, Proposed Lake Shore Drive, Block 4, and Block 8 of Lake Shore Drive Addition to Elsinore, as shown by Map on file in Book 9 pages 65, 66, and 67 of Maps, Riverside County Records;

EXCEPTING therefrom that portion bounded on the West by the Northeasterly production of the Southeasterly line of Lot 18 in Block 5 of Lake Shore Drive Addition, on the East by the Northeasterly prolongation of the Southerly line of Poe Street, on the North by the Southwesterly line of Proposed Lake Shore Drive, and on the South by the Northeasterly line of Acacia Drive;

ALSO EXCEPTING therefrom that portion contained within The Town of Elsinore, as shown on Map of said Town on file in Book 6 page 302 of Maps, San Diego County Records;

ALSO EXCEPTING therefrom that portion bounded by the Northeasterly line of Acacia Drive, the Southwesterly line of Proposed Lake Shore Drive, the Northeasterly extension of the Northwesterly line of Lot 2 in Block 5 of Lake Shore Drive Addition, and a line drawn parallel to the last described line and distant 25 feet Southeasterly therefrom.

PARCEL 11:

1 . .

1

Lot 19, Block 5, Lake Shore Drive Addition, as per plat recorded in Book 9, pages 65 to 67 inclusive of Maps, Official Records of said county.

PARCEL 12:

That portion of Rancho La Laguna as shown by map on file in Book 8, page 377 of Maps, Records of San Diego County, State of California, described as follows:

Beginning at the point of intersection of the Northeasterly line of Acacia Drive, as shown by map of Lake Shore Drive Addition on file in Book 9 pages 65, 66 and 67 of Maps, Records of Riverside County, California, with the Northeasterly prolongation of the Northwesterly line of Lot 19 in Block 5 of said Lake Shore Drive Addition; thence North 38^o 41' 20" East, along said Northeasterly prolongation to a point in the Southwesterly line of Lake Shore Drive, as shown by Records of Survey on file in Book 12 page 46 of Records of Survey, Records of Riverside County, California; thence Southeasterly along said Southwesterly line of Lake Shore Drive, 50 feet; thence South 38^o 41' 20" West, to a point in said Northeasterly line of Acacia Drive; thence Northwesterly along said Northeasterly line, 50 feet to the point of beginning.

PARCEL 13:

Lots 20 and 21 in Block 5 of Lake Shore Drive Addition to Elsinore, in the City of Elsinore, County of Riverside, State of California, as per map recorded in Book 9, Pages 65, 66 and 68 of Maps, in the Office of the County Recorder of said county.

PARCEL 14:

That portion of Rancho La Laguna, in the City of Elsinore, County of Riverside, State of Calilfornia, as per map recorded in Book 8, Page 377 of Maps, in the Office of the County Recorder of San Diego County, California, described as follows:

Beginning at the point of intersection of the northeasterly line of Acacia Drive, as per Map of Lake Shore Drive Addition recorded in Book 9, Pages 65, 66 and 67 of Maps, in the Office of the County Recorder of said county, with the northeasterly prolongation of the northwesterly line of Lot 20 in Block 5 of said Lake Shore Drive Addition;

Thence northeasterly on said northeasterly prolongation to a point in the southwesterly line of Lake Shore Drive, as shown on a map filed in Book 12, Page 46 of Record of Surveys, in the Office of the County Recorder of said county;

Thence southeasterly on said southwesterly line of Lake Shore Drive, to its intersection with the mortheasterly prolongation of the southeasterly line of Lot 21 in Block 5 of said Lake Shore Drive Addition;

Thence southwesterly on said last mentioned northeasterly prolongation to the northeasterly line of said Acacia Drive;

Thence northwesterly on the northeasterly line of said Acacia Drive to the point of beginning.

PARCEL 15:

. . .

Lot 22 in Block 5, Lake Shore Drive Addition to Elsinore, in the City of Elsinore, County of Riverside, State of California, as per map recorded in Book 9, Pages 65, 66 and 67 of Maps, in the Office of the County Recorder of said County.

Together with all right, title and interest in and to the adjoining public streets.

PARCEL 16:

That portion of Rancho La Laguna, in the City of Elsinore, County of Riverside, State of California, as per Map recorded in Book 8, Pages 377 of Maps, in the Office of the County Recorder of San Diego County, California, and described as follows:

Beginning at the point of intersection of the Northeasterly line of Acacia Drive, as shown by Map above described, with the Northeasterly line of Lot 22 in Block 5 of said Lake Shore Addition, extended Northwesterly;

Thence North 38⁰ 41' 20" East on the Northeasterly extension of the Northwesterly line of said Lot 22 to a point on the Southwesterly line of Lake Shore Drive, as shown by Record of Survey in Book 12, Page 46 of Records of Survey, Records of Riverside County, California;

Thence Southeasterly on the Southwesterly line of Lake Shore Drive as per survey, 50.00 feet;

Thence South 38° 41' 20" West to a point on the Northeasterly line of said Acacia Drive;

Thence Northwesterly on said Northeasterly line, 50.00 feet to the point of beginning.

Together with all right, title and interest in and to the adjoining public street.

PARCEL 17:

Lots 1 to 17, inclusive, in Block 3 of Lake Shore Drive Addition to Elsinore, as shown by Map on file in Book 9 pages 65, 66, and 67 of Maps, Riverside County Records.

PARCEL 18:

Lots 4 to 17, inclusive, in Block 4 of Lake Shore Drive Addition to Elsinore, as shown by Map on file in Book 9 pages 65, 66, and 67 of Maps, Riverside County Records.

PARCEL 19:

Lots 19, 20, 21, 22 and westerly 6.77 feet of Lot 23 all in Block 4 of Lake Shore Drive Addition, City of Lake Elsinore, County of Riverside, State of California, as per map recorded in Book 9, Pages 65, 66 and 67 inclusive of Maps, in the office of the County Recorder of said County.

PARCEL 20:

Lots 19, 20, 21, 22 and westerly 6.77 feet of Lot 23 all in Block 3 of Lake Shore Drive Addition, City of Lake Elsinore, County of Riverside, State of California, as per map recorded in Book 9, Pages 65, 66 and 67 inclusive of Maps, in the office of the County Recorder of said County.

EXHIBIT- 1

254573

RECORDING REQUESTED BY:

Elsinore Valley Municipal Water District

AND WHEN RECORDED MAIL TO:

Elsinore Valley Municipal Water District P.O. Box 3000 31315 Chaney Street Lake Elsinore, California 92531-3000

> No recording fee required; this document is exempt from fee pursuant to Government Code Section 6103

EASEMENT DEED

FOR

FLOOD AND WATER STORAGE AND RELATED APPURTENANCES

FOR WATER MANAGEMENT

FOR VALUABLE CONSIDERATION, the receipt of which is hereby acknowledged,

THE STATE OF CALIFORNIA, acting by and through the Director of General Services (hereinafter, "Grantor")

Does hereby grant and convey to

THE ELSINORE VALLEY MUNICIPAL WATER DISTRICT, a municipal water district formed pursuant to section 71000 <u>et seq.</u> of the California Water Code, its successors and assigns (hereinafter "Grantee")

an exclusive, permanent and perpetual easement to use the property known as the Lake Elsinore State Recreation Area (hereinafter referred to as "the Lake", and more particularly described in Exhibit A attached hereto and incorporated herein by this reference) as a water storage facility to receive, use, store withdraw and sell any and all waters above water level elevation 1240 feet above sea level, together with the right to forever maintain, operate improve, alter, relocate, reconstruct, inspect, repair, occupy and use, and otherwise install necessary appurtenances thereto, as determined necessary by the District.

ï

This deed is made subject to the express condition that the real property and rights herein conveyed shall be used in a manner conisitent with the use, maintenance and improvement of the said real property for park and recreation purposes as described in the deed attached hereto as Exhibit B and incorporated herein by this reference. Upon any material breach of this condition by District, its successors or assigns, the State shall have a power of termination of the District's interest in the real property conveyed hereunder pursuant to Civil Code Section 885.010 et sequitur.

IN WITNESS WHEREOF, The State has caused this deed to be executed this ______ day of ______, 1993.

STATE OF CALIFORNIA DEPARTMENT OF GENERAL SERVICES JOHN LOCKWOOD, DIRECTOR

By:_____

APPROVED: Department of Parks & Recreation Donald W. Murphy, Director

1

By:_____

EXHIBIT-A

PARCEL 1:

1 I I

The Lake, as shown by Map 733 on file in the office of the County Recorder of the County of San Diego, by metes and bounds:

Beginning at the most Southerly corner of Lot 7 in Block "H", as shown upon said Map; thence Southerly, on the Westerly lines of Blocks "H", "F", and "E", to the Southwest corner of Lot 1 in Block "E", as shown upon said Map; thence Southwesterly, on the Northwesterly line of Lot 2 in Block "E", to the Northeasterly corner of Lot 13 in Block "D", as shown upon said Map; thence Westerly and Northwesterly, on the Northeasterly lines of Blocks "D" and "C", to the most Easterly corner of Lot 1 in Block "C", as shown upon said Map; thence Northeasterly, on a straight line, to the most Easterly corner of Block "D" of the Irish Ledlie Tract, a portion of Rancho La Laquna, as shown by Map on file in Book 1 page 36 of Maps, Riverside County Records; thence Westerly, on a straight line, to the most Southerly corner of Lot 30 in Block "B", as shown upon said Map No. 733; thence in a Northerly direction, on the Easterly line of said Block "B", to the most Southerly corner of Block 22 of Lake Shore Drive Addition, as shown on Map on file in Book 9 page 67 of Maps, Riverside County Records; thence Northeasterly and in an Easterly direction, on the Southerly boundary line of the Lake Shore Drive Addition, to the most Southerly corner of Lot 7 in Block "H" as shown upon said Map No. 733, and being the point of beginning.

PARCEL 2:

That portion of Machado, as shown by Map of Subdivision of Elsinore on file in Book 8 page 377 of Maps, San Diego County Records, and that portion of Block "D", as shown by Map of a portion of the La Laguna Rancho on file in Book 1 page 36 of Maps, Riverside County Records, described as follows:

Commencing at the most Westerly corner of Lot 30 in Block "B" of the Map of Subdivision of Elsinore, said Westerly corner being on the Southeasterly line of Riverside Street, as shown on said Map; thence South 53° 30' East 565.62 feet, on the Southwesterly line of said Lot 30, to Station No. 3, as shown on Map of La Laguna Rancho, above described; thence South 74° 15' East 931.39 feet, to the intersection with the Southeasterly Line of said Lot 30, Block "B", the true point of beginning; thence South 74° 15' East 3827.21 feet, to the Station No. 4, as shown on the Map of La Laguna Rancho; thence South 82° 33' West, on the Southerly Line of Block "D", as shown on Map of La Laguna Rancho, 4186.1 feet; thence North 16° 27' 30" East 1649.2 feet, to the true point of beginning.

PARCEL 3:

Parcel 3100-1B, in the City of Elsinore, County of Riverside, State of California, as filed in Book 61, Pages 7 to 8 inclusive of Records of Survey, in the Office of the County Recorder of said County.

PARCEL 4:

€, E,

1.4

That portion of Lot 23 in Block "B" of Laguna Rancho, in the City of Lake Elsinore, County of Riverside, State of California, as per map recorded in Book 8, Page 377 of Maps, in the Office of the County Recorder of San Diego County, California, described as follows:

Beginning at the most westerly corner of said Lot 23; thence North 36° 30' 00" East, 495.00 feet along the easterly line of Riverside Street; thence South 53° 30' 00" East, 616.00 feet; thence South 36° 30' 00" West, 495.00 feet to the southwesterly line of said lot; thence North 53° 30' 00" West 616.00 feet along said southwesterly line to the point of beginning.

EXCEPT the southwesterly 120.00 feet.

PARCEL 5:

That portion of Lot 23 in Block "B" of Laguna Rancho, in the City of Lake Elsinore, County of Riverside, Stte of California, as per map recorded in Book 8, Page 377 of Maps, in the Office of the County Recorder of San Diego County, California, described as follows:

Beginning at the most westerly corner of said lot; thence South 53° 30' 00" East, 616.00 feet along the southwesterly line of said lot to the true point of beginning; thence continuing South 53° 30' 00" East, 1,001.00 feet along said southwesterly line to the most southerly corner of said lot; thence North 54° 30' 20" East, 520.49 feet; thence North 53° 30' 00" West, 1,161.87 feet; thence South 36° 30' 00" West, 495.00 feet to the true point of beginning.

EXCEPT the southwesterly 120.00 feet.

PARCEL 6:

The Southwesterly 17.35 acres of the Northeasterly 36 acres of Lot 23 in Block "B" of subdivision in Elsinore, as shown by Map on file in Book 8 page 377 of Maps, San Diego County Records;

Also that portion of Lot 23 in Block "B" of Subdivisions in Elsinore, as shown by Map on file in Book 8 page 377 of Maps, San Diego County Records, described as follows:

Beginning at the most Northerly corner of said Lot, said corner being at the intersection of the Southeasterly line of Riverside Street with the Southwesterly line of Lincoln Street, as shown on said Map; thence South 36° 30' West, along the Northwesterly line of said Lot, 6.25 chains; thence South 53° 30' East, to a point on the Southeasterly line of said Lot; thence Northeasterly along said Southeasterly line, to its intersection with the Southwesterly line of Lincoln Street, as shown on said Map; thence North 53° 30' West, along said Southeasterly line, to its intersection with the Southwesterly line of Lincoln Street, as shown on said Map; thence North 53° 30' West, along said Southwesterly line of Lincoln Street, to the point of beginning.

Together with that portion of the Southwesterly half of Lincoln Street, now abandoned, lying between the Northwesterly and the Southeasterly lines of said Lot, extended Northeasterly.

PARCEL 7:

•

1.4

1.

That portion of Lot 22 in Block "B" of Rancho La Laguna, as shown by Map on file in Book 8 page 377 of Maps, San Diego County Records, particularly described as follows:

Beginning at the most Westerly corner of said Lot 22; thence South 53^o 30' East, along the Northeasterly line of Lincoln Street, to the most Southerly corner of said Lot; thence Northeasterly on the Southeasterly line of said Lot 22, to the most Southerly corner of that certain parcel of land conveyed to Camp Kiowa, a corporation, by Deed recorded October 1, 1948 in Book 1016 page 70 of Official Records, Riverside County Records; thence Northwesterly, on the Southwesterly line of the parcel conveyed to said Camp Kiowa, to a point in the Northwesterly line of said Lot 22; thence Southwesterly, on said Northwesterly line, to the point of beginning; also the Northeasterly half of Lincoln Street lying between the Southwesterly prolongation of the Northwesterly line of Lot 22 in Block "B" of Subdivision of La Laguna Rancho, as shown by Map on file in Book 8 page 377 of Maps, San Diego County Records, and the Southwesterly prolongation of the Southeasterly line of said Lot.

PARCEL 8:

Lots 23, 24, 25, 26, 27, 29, the East 25 feet of Lot 28, and the West half of Lot 30 in Block 11 of Lake Shore Drive Addition, as shown by Map on file in Book 9 pages 65, 66, and 67 of Maps, Riverside County Records.

PARCEL 9:

Lot 2, except the Northwesterly 25 feet thereof, and Lots 3 to 18, inclusive, in Block 5 of Lake Shore Drive Addition to Elsinore, as shown by Map on file in Book 9 pages 65, 66, and 67 of Maps, Riverside County Records.

PARCEL 10:

That portion of the Rancho La Laguna bounded by Acacia Drive, Proposed Lake Shore Drive, Block 4, and Block 8 of Lake Shore Drive Addition to Elsinore, as shown by Map on file in Book 9 pages 65, 66, and 67 of Maps, Riverside County Records;

EXCEPTING therefrom that portion bounded on the West by the Northeasterly production of the Southeasterly line of Lot 18 in Block 5 of Lake Shore Drive Addition, on the East by the Northeasterly prolongation of the Southerly line of Poe Street, on the North by the Southwesterly line of Proposed Lake Shore Drive, and on the South by the Northeasterly line of Acacia Drive;

ALSO EXCEPTING therefrom that portion contained within The Town of Elsinore, as shown on Map of said Town on file in Book 6 page 302 of Maps, San Diego County Records;

ALSO EXCEPTING therefrom that portion bounded by the Northeasterly line of Acacia Drive, the Southwesterly line of Proposed Lake Shore Drive, the Northeasterly extension of the Northwesterly line of Lot 2 in Block 5 of Lake Shore Drive Addition, and a line drawn parallel to the last described line and distant 25 feet Southeasterly therefrom.

PARCEL 11:

1

Lot 19, Block 5, Lake Shore Drive Addition, as per plat recorded in Book 9, pages 65 to 67 inclusive of Maps, Official Records of said county.

PARCEL 12:

That portion of Rancho La Laguna as shown by map on file in Book 8, page 377 of Maps, Records of San Diego County, State of California, described as follows:

Beginning at the point of intersection of the Northeasterly line of Acacia Drive, as shown by map of Lake Shore Drive Addition on file in Book 9 pages 65, 66 and 67 of Maps, Records of Riverside County, California, with the Northeasterly prolongation of the Northwesterly line of Lot 19 in Block 5 of said Lake Shore Drive Addition; thence North 38^o 41' 20" East, along said Northeasterly prolongation to a point in the Southwesterly line of Lake Shore Drive, as shown by Records of Survey on file in Book 12 page 46 of Records of Survey, Records of Riverside County, California; thence Southeasterly along said Southwesterly line of Lake Shore Drive, 50 feet; thence South 38^o 41' 20" West, to a point in said Northeasterly line of Acacia Drive; thence Northwesterly along said Northeasterly line, 50 feet to the point of beginning.

PARCEL 13:

Lots 20 and 21 in Block 5 of Lake Shore Drive Addition to Elsinore, in the City of Elsinore, County of Riverside, State of California, as per map recorded in Book 9, Pages 65, 66 and 68 of Maps, in the Office of the County Recorder of said county.

PARCEL 14:

That portion of Rancho La Laguna, in the City of Elsinore, County of Riverside, State of Calilfornia, as per map recorded in Book 8, Page 377 of Maps, in the Office of the County Recorder of San Diego County, California, described as follows:

Beginning at the point of intersection of the northeasterly line of Acacia Drive, as per Map of Lake Shore Drive Addition recorded in Book 9, Pages 65, 66 and 67 of Maps, in the Office of the County Recorder of said county, with the northeasterly prolongation of the northwesterly line of Lot 20 in Block 5 of said Lake Shore Drive Addition;

Thence northeasterly on said northeasterly prolongation to a point in the southwesterly line of Lake Shore Drive, as shown on a map filed in Book 12, Page 46 of Record of Surveys, in the Office of the County Recorder of said county;

Thence southeasterly on said southwesterly line of Lake Shore Drive, to its intersection with the northeasterly prolongation of the southeasterly line of Lot 21 in Block 5 of said Lake Shore Drive Addition;

Thence southwesterly on said last mentioned northeasterly prolongation to the northeasterly line of said Acacia Drive;

Thence northwesterly on the northeasterly line of said Acacia Drive to the point of beginning.

PARCEL 15:

•

× 4

*

Lot 22 in Block 5, Lake Shore Drive Addition to Elsinore, in the City of Elsinore, County of Riverside, State of California, as per map recorded in Book 9, Pages 65, 66 and 67 of Maps, in the Office of the County Recorder of said County.

Together with all right, title and interest in and to the adjoining public streets.

PARCEL 16:

That portion of Rancho La Laguna, in the City of Elsinore, County of Riverside, State of California, as per Map recorded in Book 8, Pages 377 of Maps, in the Office of the County Recorder of San Diego County, California, and described as follows:

Beginning at the point of intersection of the Northeasterly line of Acacia Drive, as shown by Map above described, with the Northeasterly line of Lot 22 in Block 5 of said Lake Shore Addition, extended Northwesterly;

Thence North 38⁰ 41' 20" East on the Northeasterly extension of the Northwesterly line of said Lot 22 to a point on the Southwesterly line of Lake Shore Drive, as shown by Record of Survey in Book 12, Page 46 of Records of Survey, Records of Riverside County, California;

Thence Southeasterly on the Southwesterly line of Lake Shore Drive as per survey, 50.00 feet;

Thence South 38⁰ 41' 20" West to a point on the Northeasterly line of said Acacia Drive;

Thence Northwesterly on said Northeasterly line, 50.00 feet to the point of beginning.

Together with all right, title and interest in and to the adjoining public street.

PARCEL 17:

• 1

Lots 1 to 17, inclusive, in Block 3 of Lake Shore Drive Addition to Elsinore, as shown by Map on file in Book 9 pages 65, 66, and 67 of Maps, Riverside County Records.

PARCEL 18:

Lots 4 to 17, inclusive, in Block 4 of Lake Shore Drive Addition to Elsinore, as shown by Map on file in Book 9 pages 65, 66, and 67 of Maps, Riverside County Records.

PARCEL 19:

Lots 19, 20, 21, 22 and westerly 6.77 feet of Lot 23 all in Block 4 of Lake Shore Drive Addition, City of Lake Elsinore, County of Riverside, State of California, as per map recorded in Book 9, Pages 65, 66 and 67 inclusive of Maps, in the office of the County Recorder of said County.

PARCEL 20:

Lots 19, 20, 21, 22 and westerly 6.77 feet of Lot 23 all in Block 3 of Lake Shore Drive Addition, City of Lake Elsinore, County of Riverside, State of California, as per map recorded in Book 9, Pages 65, 66 and 67 inclusive of Maps, in the office of the County Recorder of said County. EXHIBIT-B

When Recorded Mail to:

STATE OF CALIFORNIA

QUITCLAIM DEED

Pursuant to the provisions of Chapter 57, Statutes of 1992, the STATE OF CALIFORNIA, through its duly appointed, qualified and acting Director of General Services with the approval of the Director of Parks and Recreation hereby quitclaims to the City of Lake Elsinore, a municipal corporation, and The Community Redevelopment Agency of Lake Elsinore all its right, title and interest in and to the real property in the County of Riverside, State of California described in the attached Exhibit "A", consisting of six pages, incorporated herein by this reference.

SPECIFICALLY INCLUDING an exclusive easement to utilize the surface of the water and to withdraw water in the lake for recreation and esthetic purposes, provided however, that City, its successors or assigns replace water so utilized so as not to deplete significantly the water in the lake.

EXCEPTING AND RESERVING therefrom Water Rights as described in Exhibit 1 attached hereto and incorporated herein by this reference; an Easement for Flood and Water Storage and Related Appurtenances for Water Management as described in Exhibit 2 attached hereto and incorporated herein by this reference, and an easement for Use and Operation, Access, Repair and Maintenance of Island Wells and Related Appurtenances as described in Exhibit 3 attached hereto and incorporated herein by this reference.

FURTHER EXCEPTING AND RESERVING to the State of California all mineral deposits as defined in Section 6407 of the Public Resources Code below a depth of 500 feet, without surface rights of entry.

THIS DEED IS MADE SUBJECT TO THE EXPRESS CONDITION that the real property herein conveyed shall be used, maintained, and improved by the City for public park and recreation purposes in perpetuity and that park and recreation improvements conform to the Lake Elsinore State Recreation Area General Plan adopted pursuant to Section 5002.2 of the Public Resources Code (as it may be amended pursuant to Government Code Section

65450 et sequitur). Upon any breach of these conditions by City, its successors or assigns, the State shall have a power of termination of the City's interest in the real property conveyed hereunder pursuant to Civil Code Section 885.010 et sequitur.

IN WITNESS WHEREOF, the State has caused this Quitclaim Deed to be executed this _____ day of _____, 1993.

STATE OF CALIFORNIA DEPARTMENT OF GENERAL SERVICES JOHN LOCKWOOD, DIRECTOR.

By:_____

APPROVED:

/

Department of Parks and Recreation Donald W. Murphy, Director

By: /ilasten Ity-

RECORDING REQUESTED EY:

Elsinore Valley Municipal Water District

AND WHEN RECORDED MAIL TO:

Elsinore Valley Municipal Water District P. O. Box 3000 31315 Chaney Street Lake Elsinore, California 92531-3000

> No recording fee required; this document is exempt from fee pursuant to Government Code Section 6103

EXHIBIT. 2

QUITCLAIM DEED

FOR

WATER RIGHTS

FOR VALUABLE CONSIDERATION, the receipt of which is hereby acknowledged,

THE STATE OF CALIFORNIA, acting by and through the Director of General Services (hereinafter, "Grantor")

hereby releases and forever QUITCLAIMS TO

THE ELSINORE VALLEY MUNICIPAL WATER DISTRICT, a municipal water district formed pursuant to section 71000 <u>et seq.</u> of the California Water Code, its successors and assigns (hereinafter "Grantee")

all rights, title, interest, claim, and demand, both in law and equity, of Grantor to all water rights, whether surface or subsurface waters, or any other kind, including without limitation contractural, appropriative, prescriptive and appurtenant water rights, and all water rights in any way incident to the real property herein described, or used thereon or in connection therewith, in the said real property located generally in the County or Riverside, State of California, described in Exhibit "A" which is attached hereto and incorporated herein by this reference.

This deed is made subject to the express condition that the real property and rights herein conveyed shall be used in a manner consistent with the use maintenance and improvement of the said real property for park and recreation purposes as described in the deed attached hereto as Exhibit B and incorporated herein by this reference. Upon any material breach of this condition by District, its successors or assigns, the State shall have a power of termination of the District's interest in the real property conveyed hereunder pursuant to Civil Code Section 885.010 et sequitur.

IN WITNESS WHEREOF, The State has caused this Quitclaim Deed to be executed this ______ day of ______, 1993.

STATE OF CALIFORNIA DEPARTMENT OF GENERAL SERVICES JOHN LOCKWOOD, DIRECTOR

By:_____

APPROVED:

DEPARTMENT OF PARKS & RECREATION Donald W. Murphy, Director

By:_____

EXHIBIT-A

PARCEL 1:

•

N 4 1 1 1

The Lake, as shown by Map 733 on file in the office of the County Recorder of the County of San Diego, by metes and bounds:

Beginning at the most Southerly corner of Lot 7 in Block "H", as shown upon said Map; thence Southerly, on the Westerly lines of Blocks "H", "F", and "E", to the Southwest corner of Lot 1 in Block "E", as shown upon said Map; thence Southwesterly, on the Northwesterly line of Lot 2 in Block "E", to the Northeasterly corner of Lot 13 in Block "D", as shown upon said Map; thence Westerly and Northwesterly, on the Northeasterly lines of Blocks "D" and "C", to the most Easterly corner of Lot 1 in Block "C", as shown upon said Map; thence Northeasterly, on a straight line, to the most Easterly corner of Block "D" of the Irish Ledlie Tract, a portion of Rancho La Laguna, as shown by Map on file in Book 1 page 36 of Maps, Riverside County Records; thence Westerly, on a straight line, to the most Southerly corner of Lot 30 in Block "B", as shown upon said Map No. 733; thence in a Northerly direction, on the Easterly line of said Block "B", to the most Southerly corner of Block 22 of Lake Shore Drive Addition, as shown on Map on file in Book 9 page 67 of Maps, Riverside County Records; thence Northeasterly and in an Easterly direction, on the Southerly boundary line of the Lake Shore Drive Addition, to the most Southerly corner of Lot 7 in Block "H" as shown upon said Map No. 733, and being the point of beginning.

PARCEL 2:

That portion of Machado, as shown by Map of Subdivision of Elsinore on file in Book 8 page 377 of Maps, San Diego County Records, and that portion of Block "D", as shown by Map of a portion of the La Laguna Rancho on file in Book 1 page 36 of Maps, Riverside County Records, described as follows:

Commencing at the most Westerly corner of Lot 30 in Block "B" of the Map of Subdivision of Elsinore, said Westerly corner being on the Southeasterly line of Riverside Street, as shown on said Map; thence South 53° 30' East 565.62 feet, on the Southwesterly line of said Lot 30, to Station No. 3, as shown on Map of La Laguna Rancho, above described; thence South 74° 15' East 931.39 feet, to the intersection with the Southeasterly Line of said Lot 30, Block "B", the true point of beginning; thence South 74° 15' East 3827.21 feet, to the Station No. 4, as shown on the Map of La Laguna Rancho; thence South 82° 33' West, on the Southerly Line of Block "D", as shown on Map of La Laguna Rancho, 4186.1 feet; thence North 16° 27' 30" East 1649.2 feet, to the true point of beginning.

PARCEL 3:

Parcel 3100-1B, in the City of Elsinore, County of Riverside, State of California, as filed in Book 61, Pages 7 to 8 inclusive of Records of Survey, in the Office of the County Recorder of said County.

PARCEL 4:

That portion of Lot 23 in Block "B" of Laguna Rancho, in the City of Lake Elsinore, County of Riverside, State of California, as per map recorded in Book 8, Page 377 of Maps, in the Office of the County Recorder of San Diego County, California, described as follows:

Beginning at the most westerly corner of said Lot 23; thence North 36° 30' 00" East, 495.00 feet along the easterly line of Riverside Street; thence South 53° 30' 00" East, 616.00 feet; thence South 36° 30' 00" West, 495.00 feet to the southwesterly line of said lot; thence North 53° 30' 00" West 616.00 feet along said southwesterly line to the point of beginning.

EXCEPT the southwesterly 120.00 feet.

PARCEL 5:

That portion of Lot 23 in Block "B" of Laguna Rancho, in the City of Lake Elsinore, County of Riverside, Stte of California, as per map recorded in Book 8, Page 377 of Maps, in the Office of the County Recorder of San Diego County, California, described as follows:

Beginning at the most westerly corner of said lot; thence South 53° 30' 00" East, 616.00 feet along the southwesterly line of said lot to the true point of beginning; thence continuing South 53° 30' 00" East, 1,001.00 feet along said southwesterly line to the most southerly corner of said lot; thence North 54° 30' 20" East, 520.49 feet; thence North 53° 30' 00" West, 1,161.87 feet; thence South 36° 30' 00" West, 495.00 feet to the true point of beginning.

EXCEPT the southwesterly 120.00 feet.

PARCEL 6:

The Southwesterly 17.35 acres of the Northeasterly 36 acres of Lot 23 in Block "B" of subdivision in Elsinore, as shown by Map on file in Book 8 page 377 of Maps, San Diego County Records;

Also that portion of Lot 23 in Block "B" of Subdivisions in Elsinore, as shown by Map on file in Book 8 page 377 of Maps, San Diego County Records, described as follows:

Beginning at the most Northerly corner of said Lot, said corner being at the intersection of the Southeasterly line of Riverside Street with the Southwesterly line of Lincoln Street, as shown on said Map; thence South 36° 30' West, along the Northwesterly line of said Lot, 6.25 chains; thence South 53° 30' East, to a point on the Southeasterly line of said Lot; thence Northeasterly along said Southeasterly line, to its intersection with the Southwesterly line of Lincoln Street, as shown on said Map; thence North 53° 30' West, along said Southwesterly line of Lincoln Street, to the point of beginning. Together with that portion of the Southwesterly half of Lincoln Street, now abandoned, lying between the Northwesterly and the Southeasterly lines of said Lot, extended Northeasterly.

PARCEL 7:

> That portion of Lot 22 in Block "B" of Rancho La Laguna, as shown by Map on file in Book 8 page 377 of Maps, San Diego County Records, particularly described as follows:

> Beginning at the most Westerly corner of said Lot 22; thence South 53^o 30' East, along the Northeasterly line of Lincoln Street, to the most Southerly corner of said Lot; thence Northeasterly on the Southeasterly line of said Lot 22, to the most Southerly corner of that certain parcel of land conveyed to Camp Kiowa, a corporation, by Deed recorded October 1, 1948 in Book 1016 page 70 of Official Records, Riverside County Records; thence Northwesterly, on the Southwesterly line of the parcel conveyed to said Camp Kiowa, to a point in the Northwesterly line of said Lot 22; thence Southwesterly, on said Northwesterly line, to the point of beginning; also the Northeasterly half of Lincoln Street lying between the Southwesterly prolongation of the Northwesterly line of Lot 22 in Block "B" of Subdivision of La Laguna Rancho, as shown by Map on file in Book 8 page 377 of Maps, San Diego County Records, and the Southwesterly prolongation of the Southeasterly line of said Lot.

PARCEL 8:

Lots 23, 24, 25, 26, 27, 29, the East 25 feet of Lot 28, and the West half of Lot 30 in Block 11 of Lake Shore Drive Addition, as shown by Map on file in Book 9 pages 65, 66, and 67 of Maps, Riverside County Records.

PARCEL 9:

Lot 2, except the Northwesterly 25 feet thereof, and Lots 3 to 18, inclusive, in Block 5 of Lake Shore Drive Addition to Elsinore, as shown by Map on file in Book 9 pages 65, 66, and 67 of Maps, Riverside County Records.

PARCEL 10:

That portion of the Rancho La Laguna bounded by Acacia Drive, Proposed Lake Shore Drive, Block 4, and Block 8 of Lake Shore Drive Addition to Elsinore, as shown by Map on file in Book 9 pages 65, 66, and 67 of Maps, Riverside County Records;

EXCEPTING therefrom that portion bounded on the West by the Northeasterly production of the Southeasterly line of Lot 18 in Block 5 of Lake Shore Drive Addition, on the East by the Northeasterly prolongation of the Southerly line of Poe Street, on the North by the Southwesterly line of Proposed Lake Shore Drive, and on the South by the Northeasterly line of Acacia Drive;

ALSO EXCEPTING therefrom that portion contained within The Town of Elsinore, as shown on Map of said Town on file in Book 6 page 302 of Maps, San Diego County Records;

ALSO EXCEPTING therefrom that portion bounded by the Northeasterly line of Acacia Drive, the Southwesterly line of Proposed Lake Shore Drive, the Northeasterly extension of the Northwesterly line of Lot 2 in Block 5 of Lake Shore Drive Addition, and a line drawn parallel to the last described line and distant 25 feet Southeasterly therefrom.

PARCEL 11:

۰<u>.</u> ۱.

S. 3

Lot 19, Block 5, Lake Shore Drive Addition, as per plat recorded in Book 9, pages 65 to 67 inclusive of Maps, Official Records of said county.

PARCEL 12:

That portion of Rancho La Laguna as shown by map on file in Book 8, page 377 of Maps, Records of San Diego County, State of California, described as follows:

Beginning at the point of intersection of the Northeasterly line of Acacia Drive, as shown by map of Lake Shore Drive Addition on file in Book 9 pages 65, 66 and 67 of Maps, Records of Riverside County, California, with the Northeasterly prolongation of the Northwesterly line of Lot 19 in Block 5 of said Lake Shore Drive Addition; thence North 38^o 41' 20" East, along said Northeasterly prolongation to a point in the Southwesterly line of Lake Shore Drive, as shown by Records of Survey on file in Book 12 page 46 of Records of Survey, Records of Riverside County, California; thence Southeasterly along said Southwesterly line of Lake Shore Drive, 50 feet; thence South 38^o 41' 20" West, to a point in said Northeasterly line of Acacia Drive; thence Northwesterly along said Northeasterly line, 50 feet to the point of beginning.

PARCEL 13:

Lots 20 and 21 in Block 5 of Lake Shore Drive Addition to Elsinore, in the City of Elsinore, County of Riverside, State of California, as per map recorded in Book 9, Pages 65, 66 and 68 of Maps, in the Office of the County Recorder of said county.

PARCEL 14:

That portion of Rancho La Laguna, in the City of Elsinore, County of Riverside, State of Calilfornia, as per map recorded in Book 8, Page 377 of Maps, in the Office of the County Recorder of San Diego County, California, described as follows:

Beginning at the point of intersection of the northeasterly line of Acacia Drive, as per Map of Lake Shore Drive Addition recorded in Book 9, Pages 65, 66 and 67 of Maps, in the Office of the County Recorder of said county, with the northeasterly prolongation of the northwesterly line of Lot 20 in Block 5 of said Lake Shore Drive Addition;

Thence northeasterly on said northeasterly prolongation to a point in the southwesterly line of Lake Shore Drive, as shown on a map filed in Book 12, Page 46 of Record of Surveys, in the Office of the County Recorder of said county;

Thence southeasterly on said southwesterly line of Lake Shore Drive, to its intersection with the northeasterly prolongation of the southeasterly line of Lot 21 in Block 5 of said Lake Shore Drive Addition;

Thence southwesterly on said last mentioned northeasterly prolongation to the northeasterly line of said Acacia Drive;

Thence northwesterly on the northeasterly line of said Acacia Drive to the point of beginning.

PARCEL 15:

Lot 22 in Block 5, Lake Shore Drive Addition to Elsinore, in the City of Elsinore, County of Riverside, State of California, as per map recorded in Book 9, Pages 65, 66 and 67 of Maps, in the Office of the County Recorder of said County.

Together with all right, title and interest in and to the adjoining public streets.

PARCEL 16:

That portion of Rancho La Laguna, in the City of Elsinore, County of Riverside, State of California, as per Map recorded in Book 8, Pages 377 of Maps, in the Office of the County Recorder of San Diego County, California, and described as follows:

Beginning at the point of intersection of the Northeasterly line of Acacia Drive, as shown by Map above described, with the Northeasterly line of Lot 22 in Block 5 of said Lake Shore Addition, extended Northwesterly;

Thence North 38⁰ 41' 20" East on the Northeasterly extension of the Northwesterly line of said Lot 22 to a point on the Southwesterly line of Lake Shore Drive, as shown by Record of Survey in Book 12, Page 46 of Records of Survey, Records of Riverside County, California;

Thence Southeasterly on the Southwesterly line of Lake Shore Drive as per survey, 50.00 feet;

Thence South 38⁰ 41' 20" West to a point on the Northeasterly line of said Acacia Drive;

Thence Northwesterly on said Northeasterly line, 50.00 feet to the point of beginning.

Together with all right, title and interest in and to the adjoining public street.

PARCEL 17:

4. · · · ·

Lots 1 to 17, inclusive, in Block 3 of Lake Shore Drive Addition to Elsinore, as shown by Map on file in Book 9 pages 65, 66, and 67 of Maps, Riverside County Records.

PARCEL 18:

Lots 4 to 17, inclusive, in Block 4 of Lake Shore Drive Addition to Elsinore, as shown by Map on file in Book 9 pages 65, 66, and 67 of Maps, Riverside County Records.

PARCEL 19:

Lots 19, 20, 21, 22 and westerly 6.77 feet of Lot 23 all in Block 4 of Lake Shore Drive Addition, City of Lake Elsinore, County of Riverside, State of California, as per map recorded in Book 9, Pages 65, 66 and 67 inclusive of Maps, in the office of the County Recorder of said County.

PARCEL 20:

Lots 19, 20, 21, 22 and westerly 6.77 feet of Lot 23 all in Block 3 of Lake Shore Drive Addition, City of Lake Elsinore, County of Riverside, State of California, as per map recorded in Book 9, Pages 65, 66 and 67 inclusive of Maps, in the office of the County Recorder of said County.

EXHIBIT-B

When Recorded Mail to:

STATE OF CALIFORNIA

QUITCLAIM DEED

Pursuant to the provisions of Chapter 57, Statutes of 1992, the STATE OF CALIFORNIA, through its duly appointed, qualified and acting Director of General Services with the approval of the Director of Parks and Recreation hereby quitclaims to the City of Lake Elsinore, a municipal corporation, and The Community Redevelopment Agency of Lake Elsinore all its right, title and interest in and to the real property in the County of Riverside, State of California described in the attached Exhibit "A", consisting of six pages, incorporated herein by this reference.

SPECIFICALLY INCLUDING an exclusive easement to utilize the surface of the water and to withdraw water in the lake for recreation and esthetic purposes, provided however, that City, its successors or assigns replace water so utilized so as not to deplete significantly the water in the lake.

EXCEPTING AND RESERVING therefrom Water Rights as described in Exhibit 1 attached hereto and incorporated herein by this reference; an Easement for Flood and Water Storage and Related Appurtenances for Water Management as described in Exhibit 2 attached hereto and incorporated herein by this reference, and an easement for Use and Operation, Access, Repair and Maintenance of Island Wells and Related Appurtenances as described in Exhibit 3 attached hereto and incorporated herein by this reference.

FURTHER EXCEPTING AND RESERVING to the State of California all mineral deposits as defined in Section 6407 of the Public Resources Code below a depth of 500 feet, without surface rights of entry.

THIS DEED IS MADE SUBJECT TO THE EXPRESS CONDITION that the real property herein conveyed shall be used, maintained, and improved by the City for public park and recreation purposes in perpetuity and that park and recreation improvements conform to the Lake Elsinore State Recreation Area General Plan adopted pursuant to Section 5002.2 of the Public Resources Code (as it may be amended pursuant to Government Code Section 65450 et sequitur). Upon any breach of these conditions by City, its successors or assigns, the State shall have a power of termination of the City's interest in the real property conveyed hereunder pursuant to Civil Code Section 885.010 et sequitur.

IN WITNESS WHEREOF, the State has caused this Quitclaim Deed to be executed this _____day of _____, 1993.

STATE OF CALIFORNIA DEPARTMENT OF GENERAL SERVICES JOHN LOCKWOOD, DIRECTOR.

By:_____

APPROVED:

1

Department of Parks and Recreation Donald W. Murphy, Director

By: Martin Inje

EXHIBIT- 3

254573

RECORDING REQUESTED BY:

Elsinore Valley Municipal Water District

AND WHEN RECORDED MAIL TO: Elsinore Valley Municipal Water District P. O. Box 3000 31315 Chaney Street Lake Elsinore, California 92531-3000

> No recording fee required; this document is exempt from fee pursuant to Government Code Section 6103

EASEMENT DEED

FOR

ISLAND WELLS AND RELATED APPURTENANCES

AND ACCESS FOR REPAIR AND MAINTENANCE

THE STATE OF CALIFORNIA, acting by and through its Director of General Services (hereinafter "Grantor")

does hereby grant and convey to

ELSINORE VALLEY MUNICIPAL WATER DISTRICT, a municipal water district formed pursuant to section 71000 <u>et seq.</u> of the California Water Code, its successors and assigns (hereinafter referred to as "the District")

an exclusive, permanent and perpetual easement for the following purposes:

1. The sole and exclusive right to use and operate wells (hereinafter "the Island Wells") located in the Island located at the south end of the Lake Elsinore State Recreation Area (hereinafter "the Lake"), the location of said wells and the property subject to the easements described herein is located within the property described in Exhibit A attached hereto and incorporated herein by this reference, with additional right to enter onto the Lake and the Island to construct, inspect, repair, improve, and maintain the Island wells and the pipes leading from the Island wells whenever such construction, repair and maintenance is necessary.

×1

2. The sole and exclusive right to own water pumped from the Island wells, including water beneath the Lake.

3. The sole and exclusive right to install additional wells within the Island as needed by the District to access water beneath the Lake.

4. The sole and exclusive rights of access to the Island wells and to the use of land around the Island wells for operation and maintenance thereof including the causeway and isthmus, together with easements for pipes and utilities to the sites, as may be necessary for the operation of the wells, whether or not the Island is submerged beneath the water of the Lake.

5. The sole and exclusive right to forever construct, maintain, operate, improve, alter, relocate, replace, reconstruct, inspect, repair, occupy and use, and otherwise install necessary appurtenances thereto, for the construction, operation and maintenance of the Island Wells and any future additional wells that may be installed by District within the Island to access water beneath the Lake.

This deed is made subject to the express condition that the property rights herein conveyed shall be used in a manner consistent with the use, maintenance, and improvement of the said real property for park and recreation purposes as described in the deed attached hereto as Exhibit B and incorporated herein by this reference. Upon any material breach of this condition by District, its successors or assigns, the State shall have a power of termination of the District's interest in the real property conveyed hereunder pursuant to Civil Code Section 885.010 et sequitur.

254573

IN WITNESS WHEREOF, The State has caused this Easement Deed to be executed this ______ day of ______, 1993.

STATE OF CALIFORNIA DEPARTMENT OF GENERAL SERVICES JOHN LOCKWOOD, DIRECTOR

By:_____

APPROVED:

.

• 4 1

0. **.**.,

Department of Parks and Recreation Donald W. Murphy, Director

By:_____

Beginning at the southwesterly corner of Lot 1, Block E along the Easterly line of Lake Elsinore State Park Boundary, in the City of Lake Elsinore, County of Riverside as shown on Record of Survey 88/63-67 sheet 5 of 5, said point is also the TRUE POINT OF BEGINNING.

EXHIBIT.Á

Thence from the TRUE POINT OF BEGINNING, North 34°45'47" West, a distance of 733.15 feet, thence North 25.57'38" West, a distance of 2735.35 feet, thence North 13'10'33" West, a distance of 1371.01 feet, thence North 43°54'04" East a distance of 3086.40 feet to a point on the Easterly line of Lake Elsinore State Park Boundary as shown on Record of Survey 88/64 sheet 2 of 5, thence along the Easterly line of said State Park Boundary South 9°11'24" East a distance of 289.33 feet, thence South 24'36'37" East, a distance of 1611.22 feet along the Easterly line of said State Park Boundary as shown on Record of Survey 88/64, thence South 0°21'54" East, a distance of 1222.34 feet along the Easterly line of said State Park Boundary as shown on Record of Survey 88/64, thence South 12°55'49" West, a distance of 909.22 feet along the Easterly line of said State Park Boundary as shown on Record of Survey 88/67, thence South 2°59'36" West a distance of 1597.50 feet, along the Easterly line of said State Park Boundary, thence South 29°08'27" West, a distance of 1335.50 feet to the TRUE POINT OF BEGINNING.

Scott F Fitch, L.S. 5284



EXHIBIT-B

.

When Recorded Mail to:

ц. <u>Р</u>.,

STATE OF CALIFORNIA

QUITCLAIM DEED

Pursuant to the provisions of Chapter 57, Statutes of 1992, the STATE OF CALIFORNIA, through its duly appointed, qualified and acting Director of General Services with the approval of the Director of Parks and Recreation hereby quitclaims to the City of Lake Elsinore, a municipal corporation, and The Community Redevelopment Agency of Lake Elsinore all its right, title and interest in and to the real property in the County of Riverside, State of California described in the attached Exhibit "A", consisting of six pages, incorporated herein by this reference.

SPECIFICALLY INCLUDING an exclusive easement to utilize the surface of the water and to withdraw water in the lake for recreation and esthetic purposes, provided however, that City, its successors or assigns replace water so utilized so as not to deplete significantly the water in the lake.

EXCEPTING AND RESERVING therefrom Water Rights as described in Exhibit 1 attached hereto and incorporated herein by this reference; an Easement for Flood and Water Storage and Related Appurtenances for Water Management as described in Exhibit 2 attached hereto and incorporated herein by this reference, and an easement for Use and Operation, Access, Repair and Maintenance of Island Wells and Related Appurtenances as described in Exhibit 3 attached hereto and incorporated herein by this reference.

FURTHER EXCEPTING AND RESERVING to the State of California all mineral deposits as defined in Section 6407 of the Public Resources Code below a depth of 500 feet, without surface rights of entry.

THIS DEED IS MADE SUBJECT TO THE EXPRESS CONDITION that the real property herein conveyed shall be used, maintained, and improved by the City for public park and recreation purposes in perpetuity and that park and recreation improvements conform to the Lake Elsinore State Recreation Area General Plan adopted pursuant to Section 5002.2 of the Public Resources Code (as it may be amended pursuant to Government Code Section

65450 et sequitur). Upon any breach of these conditions by City, its successors or assigns, the State shall have a power of termination of the City's interest in the real property conveyed hereunder pursuant to Civil Code Section 885.010 et sequitur.

IN WITNESS WHEREOF, the State has caused this Quitclaim Deed to be executed this ______ day of ______, 1993.

STATE OF CALIFORNIA DEPARTMENT OF GENERAL SERVICES JOHN LOCKWOOD, DIRECTOR. 254573

÷

By:_____

APPROVED:

1

Department of Parks and Recreation Donald W. Murphy, Director

By: Martin Try

CERTIFICATE OF ACCEPTANCE (Quitclaim of Lake Elsinore)

This is to certify that the interest in real property, conveyed by grant dated <u>June 18</u> 1993, from the State of California to the City of Lake Elsinore, a general law city, is hereby accepted pursuant to the terms of the agreement entered into between the State of California, Department of General Services, the Community Redevelopment Agency of the City of Lake Elsinore and the City of Lake Elsinore, approved March 30, 1993, as amended, and the grantee consents to recordation thereof by its duly authorized officer.

Dated: June 30 , 1993

6. - 10

CITY OF LAKE ELSINORE

By Mary M. Wohlt

CERTIFICATE OF ACCEPTANCE (Quitclaim of Lake Elsinore)

This is to certify that the interest in real property, conveyed by grant dated <u>June 18</u>, 1993, from the State of California to the Community Redevelopment Agency of the City of Lake Elsinore, a general law city, is hereby accepted pursuant to the terms of the agreement entered into between the State of California, Department of General Services, the Community Redevelopment Agency of the City of Lake Elsinore and the City of Lake Elsinore, approved March 30, 1993, as amended, and the grantee consents to recordation thereof by its duly authorized officer.

Dated: June 30 , 1993

COMMUNITY REDEVELOPMENT AGENCY OF THE CITY OF LAKE ELSINORE

GVM\REAL\9440.1

CITY OF LAKE ELSINORE

MEMORANDUM

DATE: August 13, 1993

5 K A

9.00

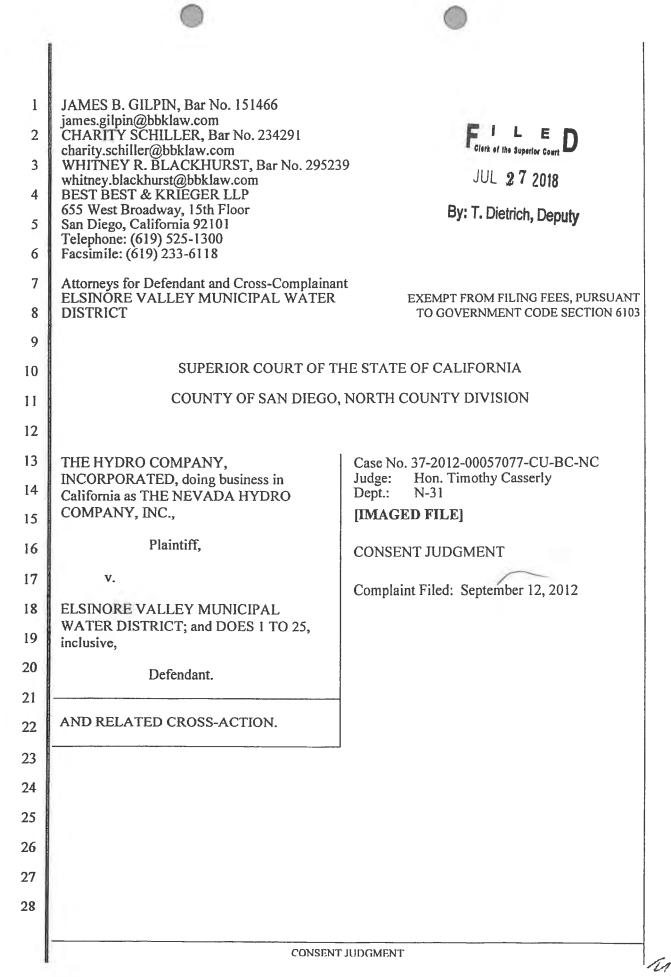
- TO: Mayor & City Council Ron Molendyk, City Manager
- FROM: Vicki Kasad, City Clerk
- SUBJECT: Final Recorded Deed Lake

Attached for your information is a copy of the final recorded Quitclaim Deed transferring title for the Lake to the City of Lake Elsinore, received today. 20190726-5002 FERC PDF (Unofficial) 7/25/2019 8:50:37 PM

ATTACHMENT B

EST & KRIEGER LLP ROADWAY, 15TH FLOOR 50, CALIFORNIA 92101

ST BES ST BRC DIEGO,



ATTACHMENT B - COVER PAGE

1

2

3

4

5

6

7

8

9

10

11

12

13

14

15

16

17

This Consent Judgment is hereby stipulated and agreed to by, between, and among Plaintiff and Cross-Defendant The Hydro Company, Incorporated, doing business in California as The Nevada Hydro Company, Inc. ("Hydro") and Defendant and Cross-Complainant Elsinore Valley Municipal Water District (the "District" or "EVMWD") (each of whom shall be referred to individually as a "Party" or collectively as the "Parties") regarding all claims and actions raised in the above-captioned litigation, THE HYDRO COMPANY, INCORPORATED, doing business in California as THE NEVADA HYDRO COMPANY, INC. v. ELSINORE VALLEY MUNICIPAL WATER DISTRICT, San Diego County Superior Court Case No. 37-2012-00057077-CU-BC-NC (the "Litigation"), as follows:

RECITALS

WHEREAS, EVMWD is a municipal water district organized and operating under the California Municipal Water Act of 1911, California Water Code section 71000, et seq.

WHEREAS, EVMWD is engaged in the business of providing water and water treatment services to rate payers in the Elsinore Valley and is a member agency of Western Municipal Water District ("Western") which, in turn, is a member agency of the Metropolitan Water District of Southern California ("Metropolitan").

WHEREAS, under California Water Code section 71662, EVMWD is authorized to provide, generate, and deliver hydroelectric power, and acquire, construct, operate, and maintain any and all works, facilities, improvements, and property necessary or convenient for such utilization.

WHEREAS, in April, 1995, EVMWD, consistent with California Water Code section
71662, obtained a Preliminary Permit ("Preliminary Permit") from the Federal Energy Regulatory
Commission (the "FERC") for the development of the Lake Elsinore Advanced Pumped Storage
(LEAPS) Project (Project No. 11504). Project No. 11504 proposed the development of a 250megawatt hydroelectric facility and related transmission lines.

WHEREAS, Hydro is an engineering and energy consulting firm, with specialized knowledge in the development of hydroelectric facilities and related transmission lines.

WHEREAS, on or about May 15, 1997, EVMWD entered into a written contract with
Hydro for the development of the LEAPS Project, ("the Development Agreement") (Project No.
11504). A copy of the Development Agreement is attached hereto and incorporated by reference
as Exhibit 1.

28

//

23

- 1 -

Consent Judgment

WHEREAS, pursuant to the terms of the Development Agreement, EVMWD and Hydro agreed, in part, to proceed jointly with the FERC licensing application process, acquire FERC licensure, and construct and operate the LEAPS Project.

WHEREAS, under the terms of the Development Agreement, the District agreed, in part, that upon completion of the Project to its operational stage, the District would provide all water management services at Lake Elsinore necessary for operation of the Project ("Water Management Services"), including, without limitation, maintenance of the water level in Lake Elsinore.

WHEREAS, on or about February 2, 2004, the District and Hydro filed a new joint application with the FERC for the development of revised Lake Elsinore Advanced Pumped Storage Project (Project No. 11858). The 1997 Development Agreement was included as an attachment to the joint application for Project No. 11858.

WHEREAS disputes subsequently arose between the Parties concerning the development of the LEAPS Project (Project No. 11858).

WHEREAS, on or about May 6, 2011, FERC issued a "request for just cause" letter to Hydro and EVMWD, requesting that the Parties provide an explanation as to why the joint application for licensure of the LEAPS Project should not be dismissed.

WHEREAS, Hydro and EVMWD responded separately to the request for just cause letter. WHEREAS, on July 12, 2011, FERC dismissed the Parties' application for licensure of the LEAPS Project, citing "the co-applicants' divergent responses to the May 6, 2011 just cause letter".

WHEREAS, on or about July 18, 2011, EVMWD provided Hydro with a written Notice
of Termination and Notice of Default purporting to terminate the 1997 Development Agreement,
and made demand for the reimbursement of certain fees paid to the State Water Resources
Control Board ("State Water Board") in connection with the LEAPS Project.

WHEREAS, on or about July 14, 2011, Hydro filed a new application with the FERC, in its name alone, for the development of the Lake Elsinore Advanced Pumped Storage Project (Project No. 14227). Project No. 14227 is essentially the same project as Project No. 11858 and would consist of the following: (1) A new upper reservoir (Decker Canyon) with a 200-foot-high main dam and a gross storage volume of 5,750 acre-feet at a normal reservoir surface elevation of 2,792 feet above mean sea level (msl); (2) a single 21-foot-diameter concrete power shaft and power tunnel with two steel lined penstocks; (3) an underground powerhouse with two reversible

- 2 -

Consent Judgment

13 14 15 16 17 18

1

2

3

4

5

6

7

8

9

10

11

12

pump-turbine units with a total installed capacity of 500 megawatts; (4) an existing lower reservoir (Lake Elsinore) with a gross storage volume of 54,500 acre-feet at a normal reservoir surface elevation of 1,245 feet above msl; and (5) about 32 miles of 500-kV transmission line connecting the project to an existing transmission line owned by Southern California Edison located north of the proposed project and to an existing San Diego Gas & Electric Company transmission line located to the south.

WHEREAS, on or about June 4, 2012, Hydro served a claim with EVMWD under the California Government Claims Act to recover more than \$24 million in "sunk costs" on the LEAPS Project, ('Claim").

WHEREAS, on or about July 13, 2012, EVMWD rejected the Claim.

WHEREAS, on September 12, 2012, Hydro filed the Litigation against the District in San Diego County Superior Court Case No. 37-2012-00057077. The complaint in the Litigation included one cause of action for breach of contract which alleged that the District breached the Development Agreement ("Complaint"). The Complaint alleges that, contrary to the express and implied provisions of the Development Agreement, EVMWD subverted Hydro's efforts to entitle the Project, which caused FERC to dismiss the pending application for licensure, scuttling the Project, and resulting in damage to Hydro in excess of \$24 million.

WHEREAS, on or about October 24, 2012, FERC granted Hydro a preliminary permit to study the feasibility of the Lake Elsinore Advanced Pumped Storage Project ("Project No. 14227").

18 WHEREAS, on or about November 1, 2012, EVMWD filed an answer denying the 19 allegations in the Complaint, and filed a cross-complaint ("Cross-Complaint"), alleging that Hydro breached the Development Agreement by failing to prosecute reasonably the FERC 20 License Application; failing to prosecute reasonably the Clean Water Act Section 401 water 21 quality certification for the Project; and by failing to timely pay Project-related permitting fees, 22 including the two separate Section 401 Water Quality Certification application/processing fees 23 assessed by the State Board of Equalization on behalf of the State Water Board in the amounts of 24 \$131,294.68 for fiscal year 2010-2011 and \$113,860.00 plus continually accruing interest and 25 penalties for fiscal year 2011-2012 in fees owing the State Water Board.

WHEREAS, on or about December 14, 2012, Hydro filed an answer denying the allegations in the Cross-Complaint.

28

//

- 3 -

Consent Judgment

1

2

3

4

5

6

7

8

9

10

11

12

13

14

15

16

17

WHEREAS Hydro subsequently amended and supplemented the Complaint to include a claim for reimbursement of certain fees paid to the United States Department of Agriculture, Forestry Service, which were erroneously refunded to EVMWD instead of Hydro.

WHEREAS EVMWD denies the allegations in the amended and supplemented Complaint.

WHEREAS Hydro is now attempting to revive the LEAPS Project, and has filed a new application for FERC licensure under Project number 14227-003, with the support of Grafton Asset Management, Inc., a global energy investment firm.

WHEREAS the Parties attended private mediation conferences with the Hon. J. Richard Haden, Ret., and have since discussed the potential for the global resolution of the Lawsuit.

WHEREAS, throughout the settlement negotiations, the Parties faced difficulty in reaching a compromise that was mutually acceptable. After numerous meetings and circulating draft versions of the documents back and forth, the Parties were able to reach a fair and equitable settlement for both Hydro and the District.

WHEREAS, the Parties desire to resolve the Lawsuit in its entirety, and establish their respective rights and responsibilities relative to the LEAPS Project on a going forward basis, and to that end have entered into an Agreement for Settlement and Release of Claims ("Settlement Agreement") which is attached hereto as Exhibit "A" and incorporated herein by reference.

WHEREAS, one of the provisions of the Settlement Agreement includes entry of a Consent Judgment outlining the obligation of the Parties related to Water Management Services associated with the pending LEAPS Project.

CONSENT JUDGMENT

THE PARTIES JOINTLY REQUEST THIS COURT TO ENTER A FINAL
 JUDGMENT BASED UPON THE TERMS SET FORTH BELOW IN THE CONSENT
 JUDGMENT.

In consideration of the mutual covenants, agreements, representations, and warranties contained in the Settlement Agreement and this Consent Judgment, the Parties hereby stipulate and agree that the Superior Court of California, County of San Diego has subject matter jurisdiction over the matters alleged in this Litigation and personal jurisdiction over the Parties and may enter this Consent Judgment on the terms set forth below:

The Development Agreement is terminated, and all rights and obligations
 thercunder are extinguished, provided however, that consistent with prior obligations set forth in

- 4 -

Consent Judgment

1

2

3

4

5

6

7

8

9

10

11

12

13

14

15

16

17

18

19

23

24

25

26

Paragraph 7.5 of the Development Agreement, the District shall agree to continue to provide Water Management Services to the LEAPS Project upon licensing and satisfaction of the terms and conditions set forth in this Consent Judgment.

2. The Water Management Services to be provided by the District shall include facilitating, at Hydro's cost (as described below), the purchase, importation, and storage of fifteen thousand acre feet (15,000 AF) of water to be introduced into Lake Elsinore as follows: (1) 9,000 AF to be permanently stored and maintained in Lake Elsinore; and (2) 6,000 AF to be stored and available for use in connection with the operation of the LEAPS Project. As described herein, Hydro will purchase 15,000 AF of "Initial Fill" water through the District and purchase future water supplies to offset losses necessary to maintain this 15,000 AF pool of imported water in Lake Elsinore. The Parties anticipate that water acquired for the benefit of the LEAPS Project will be released from the State Water Project or adjacent turnout on the San Jacinto River ("Turnout") and be conveyed through the San Jacinto River channel via Canyon Lake to Lake Elsinore.

3. Subject to availability, the District will procure water from Western and/or Eastern Municipal Water District ("Eastern") through ongoing purchase orders with Metropolitan in sufficient amounts, including actual conveyance losses, to establish and maintain a 15,000 AF pool of water in Lake Elsinore for use in connection with the operation of the LEAPS Project ("Hydro Water"). Hydro will be responsible for all costs associated with securing and delivering the Hydro Water to Lake Elsinore ("Actual Costs")¹ and an administrative fee of ten percent (10%) of the total purchase price of the water. Such deliveries shall not adversely impact water supplies or water quality in Canyon Lake.

a. Before the Initial Fill water is ordered, the Parties shall establish the
methodology to project the anticipated conveyance losses associated with the delivery of
Hydro Water from the Turnout to Lake Elsinore which are currently estimated by
EVMWD to be 30%. Each Party shall designate a technical representative (who shall be a
professional engineer licensed by the State of California experienced in water matters) to
address the technical questions relating to conveyance losses and evaporative losses that
may arise in connection with the implementation of this Consent Judgment. The two

26

¹ The term "Actual Costs" shall include EVMWD's actual direct cost of the water delivered to Lake Elsinore charged to the District by Western or others (which may include water and energy costs associated with conveyance). Actual Costs may also include any and all other costs which may be incurred by the District associated with such water deliveries as agreed to by the Parties, subject to good faith negotiations.

ATTACHMENT B - PAGE 5

- 5 -Consent Judgment

1

2

3

4

5

6

7

8

9

10

11

12

13

14

15

16

17

18

19

20

21

22

23

24

25

designated representatives shall select a third neutral individual, who shall also be a professional engineer licensed by the State of California experienced in water matters. The two designated Party representatives and the neutral individual shall attempt to reach consensus on questions related to conveyance losses and evaporative losses that may arise in connection with the implementation of this Consent Judgment. In the event that the two designated Party representatives and the neutral individual cannot reach consensus, the decision shall be made by the neutral individual. The Parties may seek to develop alternative conveyance facilities to minimize conveyance losses associated with the delivery of Hydro Water to Lake Elsinore.

b. Hydro will pay in advance to District 100% of the estimated costs for the "Initial Fill", provided that, if the Initial Fill occurs over several years, the payments may be made over the same time period as long as payment for water occurs before that water is ordered from Metropolitan and provided further that under no circumstances will any payment for such water delivery be made to the District prior to Hydro giving "notice to proceed" which shall be understood as occurring after the latest of: (i) the issuance of a license for the LEAPS Project by FERC, (ii) the approval of construction financing for the LEAPS Project, and (iii) approval by FERC of a cost-based formula rate for the recovery of the LEAPS Project costs.

5. Subject to the availability of water from Western and/or Eastern, District will procure water through its ongoing purchase orders with Western, Eastern or Metropolitan in sufficient amounts for Hydro to maintain the 15,000 AF pool of Hydro Water in Lake Elsinore ("Maintenance Water"), on the same terms and conditions as for the Initial Fill, except that Hydro will pay District 50% of the estimated costs for Maintenance Water when such water is ordered by the District and the other 50% within 30 days of Hydro's receipt of a District invoice after water has been delivered to Lake Elsinore.

6. Hydro will be responsible for satisfying and obtaining all necessary regulatory approvals that may be associated with the delivery of Hydro and Maintenance Water from the Turnout to Lake Elsinore. District will fully and promptly cooperate with Hydro's efforts on these issues, subject to reimbursement to District for costs incurred to cooperate with Hydro's efforts.

Following delivery of the Hydro and Maintain Water, the District shall prepare and
 provide Hydro with an accounting of the actual conveyance losses experienced with each

ATTACHMENT B - PAGE 6

- 6 -Consent Judgment

delivery.

1

2

3

4

5

6

7

8

9

10

11

12

13

14

15

16

17

18

19

20

21

22

23

24

25

26

27

28

a. Actual conveyance losses shall be based upon the difference between the amount of imported water released at the Turnout and the amount imported water which reaches Lake Elsinore as measured at the following gauging stations: USGS Sun City Gauge #11070365; USGS Ramona Expressway Gauge #111070210; and/or USGS San Jacinto Gauge #11070500; or based upon such other gauging facilities as the parties may agree to install.

b. In the event Hydro disputes the amount of actual conveyance losses, the parties shall consult and negotiate with each other in good faith and, recognizing their mutual interests, attempt to resolve the dispute. If the parties are unable to resolve the dispute, the Parties shall convene the two designated Party representatives and the neutral individual described in paragraph 3(a) above to resolve the dispute in compliance with the process identified in that paragraph.

8. In order to more accurately measure, account for and deliver the Hydro Water including conveyance losses, the Parties agree that it may be necessary to install flow meters, valves and other measuring devices to increase the accuracy of calculating conveyance losses, particularly in the San Jacinto River. EVMWD anticipates that the following devices/facilities may need to be installed to facilitate measurement and delivery of Hydro Water: (a) One or two 18-inch valves in Railroad Canyon Dam; (b) A flow meter at Railroad Canyon Dam; (c) A diversion/dissipation structure to direct flows around the dam and into the lower San Jacinto River; (d) A flow meter at the Turnout; (e) Two flow meters in the San Jacinto River; and/or (f) A flow meter at a point just upstream of Lake Elsinore. Subject to agreement in the future by Hydro on the need for and types of devices/facilities, Hydro agrees to pay for the entire cost associated with installing such facilities, including all actual costs incurred by the District.

9. Hydro shall be responsible for all evaporative loss associated with the Hydro Water. The evaporative loss shall be determined based on the incremental change in surface area of Lake Elsinore associated with Hydro Water and the given Lake level at the time.

a. The District shall prepare and provide Hydro with an accounting of the evaporative losses associated with the Hydro Water on an annual basis.

b. In the event Hydro disputes the amount of evaporative losses associated with the Hydro Water, the parties shall consult and negotiate with each other in good faith and, recognizing their mutual interests, attempt to resolve the dispute. If the parties are

- 7 -

Consent Judgment

N

LAW OFFICES OF LAW OFFICES OF BEST BEST & KRIEGER LLP B65 WEST BRODWAY, 15TH FLOOR SAN DIEGO. CALIFORNIA 92101 SAN DIEGO. CALIFORNIA 92101

unable to resolve the dispute, the Parties shall convene the two designated Party representatives and the neutral individual described in paragraph 3(a) above to resolve the dispute in compliance with the process identified in that paragraph.

10. Hydro will have the right, in its reasonable discretion, to make alternative arrangements for the acquisition of water supplies for the LEAPS Project, whether for the Initial Fill or the Maintenance Water. Any such efforts shall be fully coordinated with the District. The District will cooperate in such efforts as needed, subject to reimbursement by Hydro of the costs incurred by the District. The Parties may enter into "in-lieu" arrangements wherein Eastern/Western deliver imported surface water to the District and pump additional groundwater from their respective service areas. The Parties may also enter into "exchange" agreements wherein Eastern/Western exchange imported water for alternative sources of supply. All such sources shall be of such water quality as to satisfy the requirements of the Regional Water Quality Control Board for introduction into Lake Elsinore.

Hydro shall pay the District the Actual Costs of water purchased by the District for 12 11. Hydro plus an administrative fee of ten percent (10%) of the total purchase price of the water, 13 provided: (i) in the event that the District has any unallocated, available Tier 1 water in a given 14 year, such water shall be made available to Hydro and Hydro shall pay the rate applicable to such 15 water at the time of delivery of such water to Lake Elsinore for the benefit of Hydro, (ii) in the 16 event that Article 21 water is available at any time from Metropolitan in a given year, the District 17 shall purchase and Hydro shall pay the rate applicable to Article 21 supplies at the time of delivery of such water to Lake Elsinore for the benefit of Hydro, and (iii) in the event that the 18 District is able to identify water at a lesser cost than Metropolitan's Tier 2 untreated rate, the 19 District shall purchase such water and the Parties will split the price difference between that water 20 and the then-current Metropolitan Tier 2 untreated water rate equally. The District and its local 21 needs shall have and retain first priority of use to Tier 1 water supplies notwithstanding that Tier 22 1 supplies may have been provided to Hydro in prior years.

12. District will maintain and provide Hydro with an annual accounting of all imports and losses associated with the Hydro Water on an annual basis.

13. Neither Hydro Water nor Maintenance Water shall be introduced into Lake
Elsinore at times when such supplies will actually or threaten to result in lake elevation exceeding
1247' msl. The Parties agree to cooperate in addressing this and related issues when and if they
arise.

- 8 -Consent Judgment

1

2

3

4

5

6

7

8

9

10

11

23

24



14. District will not interfere with the operation or maintenance of the LEAPS Project, as that project may be approved by FERC, provided the LEAPS Project does not result in a permanent diversion or increased evaporation of water already in Lake Elsinore; interfere with the recreational use of Lake Elsinore; adversely impact fish and wildlife enhancement in and around Lake Elsinore; or in any way frustrate the ability of the District or City to accomplish the objectives and purpose of the Lake Elsinore Management Agreement.

15. Hydro or its assigns shall defend, indemnify and hold EVMWD and its authorized agents harmless from and against any and all loss, damage, liability or expense (including costs and attorneys' fees) which EVMWD may incur as a result of the water delivered for, and Hydro's storage and use of the water in Lake Elsinore for the LEAPS Project, provided that nothing in this paragraph shall require Hydro to indemnify, defend or hold EVMWD harmless from and against any and all loss, damage, liability or expense (including costs and attorneys' fees) arising out of EVMWD's sole negligence or intentional wrongdoing. EVMWD or its assigns shall defend, indemnify and hold Hydro and its authorized agents harmless from and against any and all loss, damage, liability or expense (including costs and attorneys' fees) which Hydro may incur as a result of EVMWD's negligence or intentional wrongdoing associated with the water delivered for, and Hydro's storage and use of the water in Lake Elsinore for the LEAPS Project, provided that nothing in this paragraph shall require EVMWD to indemnify, defend or hold Hydro harmless from and against any and all loss, damage, liability or expense or intentional wrongdoing associated with the water delivered for, and Hydro's storage and use of the water in Lake Elsinore for the LEAPS Project, provided that nothing in this paragraph shall require EVMWD to indemnify, defend or hold Hydro harmless from and against any and all loss, damage, liability or expense (including costs and attorneys' fees) arising out of Hydro's sole negligence or intentional wrongdoing.

18 16. The term of the obligations to provide Water Supply and Storage is to be equal to
19 the term of the FERC license issued to Hydro for the LEAPS Project and would automatically
20 renew upon issuance of a renewal license by FERC.

During the term of the FERC license issued to Hydro for the LEAPS Project, 17. 21 Hydro shall have exclusive rights to generate hydropower at Lake Elsinore. The Parties agree 22 and understand that FERC requires licensees to include certain standard terms and conditions in 23 agreements associated with licensed project works, such as Lake Elsinore. Such terms and 24 conditions are likely to include, but are not limited to, a Linweave clause granting to Hydro the 25 right to perform, or to obtain the District's performance of, any and all acts required by a FERC 26 order without the prior approval of the District. Hydro agrees that, if the District incurs costs as a result of its compliance with such standard FERC provisions, then Hydro will compensate the 27 District for its costs incurred in connection with such compliance. 28

- 9 -

Consent Judgment

1

2

3

4

5

6

7

8

9

10

11

12

13

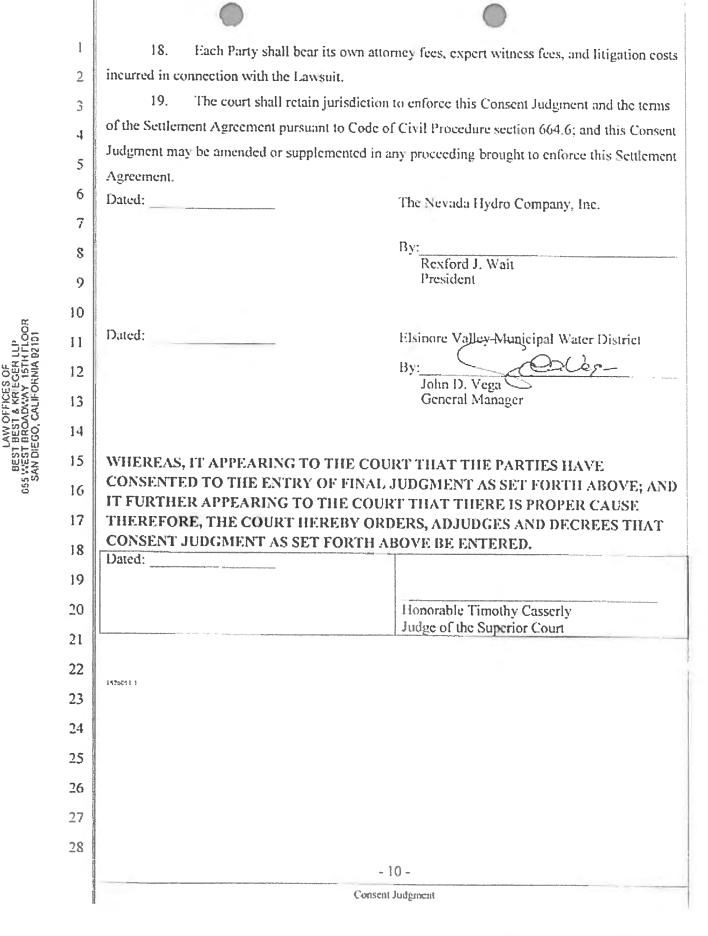
14

15

16

17

0.65



LAW OFFICES OF BEST BEST & KRIEGER LLP 665 WEST BROADWAY, 15TH FLOOR SAN DIEGO, CALIFORNIA 92101

	H	
1	18. Each Party shall bear its	own attorney fees, expert witness fees, and litigation costs
2	18. Each Party shall bear its own attorney fees, expert witness fees, and litigation cost incurred in connection with the Lawsuit.	
	19. The court shall retain jurisdiction to enforce this Consent Judgment and the terms	
3	of the Settlement Agreement pursuant to Code of Civil Procedure section 664.6; and this Consent	
4	Judgment may be amended or supplemented in any proceeding brought to enforce this Settlement	
5	Agreement.	
6	Dated: 7-26-18	The Nevada Hydro Company, Inc.
7		
8		By: Rexford J. Wait
9		President
10		
11	Dated:	Elsinore Valley Municipal Water District
12		By:
		John D. Vega
13		General Manager
13 14		General Manager
14	WHEREAS IT APPEADING TO T	
14 15		General Manager HE COURT THAT THE PARTIES HAVE FINAL JUDGMENT AS SET FORTH ABOVE; AND
14 15 16	CONSENTED TO THE ENTRY OF IT FURTHER APPEARING TO TH	HE COURT THAT THE PARTIES HAVE FINAL JUDGMENT AS SET FORTH ABOVE; AND E COURT THAT THERE IS PROPER CAUSE
14 15 16 17	CONSENTED TO THE ENTRY OF IT FURTHER APPEARING TO TH THEREFORE, THE COURT HERE	HE COURT THAT THE PARTIES HAVE ' FINAL JUDGMENT AS SET FORTH ABOVE; AND IE COURT THAT THERE IS PROPER CAUSE EBY ORDERS, ADJUDGES AND DECREES THAT
14 15 16 17 18	CONSENTED TO THE ENTRY OF IT FURTHER APPEARING TO TH THEREFORE, THE COURT HERE CONSENT JUDGMENT AS SET FO	HE COURT THAT THE PARTIES HAVE FINAL JUDGMENT AS SET FORTH ABOVE; AND E COURT THAT THERE IS PROPER CAUSE EBY ORDERS, ADJUDGES AND DECREES THAT ORTH ABOVE BE ENTERED.
14 15 16 17 18 19	CONSENTED TO THE ENTRY OF IT FURTHER APPEARING TO TH THEREFORE, THE COURT HERE CONSENT JUDGMENT AS SET FO	HE COURT THAT THE PARTIES HAVE FINAL JUDGMENT AS SET FORTH ABOVE; AND E COURT THAT THERE IS PROPER CAUSE EBY ORDERS, ADJUDGES AND DECREES THAT ORTH ABOVE BE ENTERED. TIMOTHY M. Casserly, Judge
14 15 16 17 18	CONSENTED TO THE ENTRY OF IT FURTHER APPEARING TO TH THEREFORE, THE COURT HERE CONSENT JUDGMENT AS SET FO	HE COURT THAT THE PARTIES HAVE FINAL JUDGMENT AS SET FORTH ABOVE; AND E COURT THAT THERE IS PROPER CAUSE EBY ORDERS, ADJUDGES AND DECREES THAT ORTH ABOVE BE ENTERED. TIMOTHY M. Casserly, Judge Honorable Timothy Casserly
14 15 16 17 18 19	CONSENTED TO THE ENTRY OF IT FURTHER APPEARING TO TH THEREFORE, THE COURT HERE CONSENT JUDGMENT AS SET FO	HE COURT THAT THE PARTIES HAVE FINAL JUDGMENT AS SET FORTH ABOVE; AND E COURT THAT THERE IS PROPER CAUSE EBY ORDERS, ADJUDGES AND DECREES THAT ORTH ABOVE BE ENTERED. TIMOTHY M. Casserly, Judge
14 15 16 17 18 19 20	CONSENTED TO THE ENTRY OF IT FURTHER APPEARING TO THE THEREFORE, THE COURT HERE CONSENT JUDGMENT AS SET FO Dated:JUL 2 7 2018	HE COURT THAT THE PARTIES HAVE FINAL JUDGMENT AS SET FORTH ABOVE; AND E COURT THAT THERE IS PROPER CAUSE EBY ORDERS, ADJUDGES AND DECREES THAT ORTH ABOVE BE ENTERED. TIMOTHY M. Casserly, Judge Honorable Timothy Casserly
14 15 16 17 18 19 20 21	CONSENTED TO THE ENTRY OF IT FURTHER APPEARING TO TH THEREFORE, THE COURT HERE CONSENT JUDGMENT AS SET FO	HE COURT THAT THE PARTIES HAVE FINAL JUDGMENT AS SET FORTH ABOVE; AND E COURT THAT THERE IS PROPER CAUSE EBY ORDERS, ADJUDGES AND DECREES THAT ORTH ABOVE BE ENTERED. TIMOTHY M. Casserly, Judge Honorable Timothy Casserly
14 15 16 17 18 19 20 21 21 22	CONSENTED TO THE ENTRY OF IT FURTHER APPEARING TO THE THEREFORE, THE COURT HERE CONSENT JUDGMENT AS SET FO Dated:JUL 2 7 2018	HE COURT THAT THE PARTIES HAVE FINAL JUDGMENT AS SET FORTH ABOVE; AND E COURT THAT THERE IS PROPER CAUSE EBY ORDERS, ADJUDGES AND DECREES THAT ORTH ABOVE BE ENTERED. TIMOTHY M. Casserly, Judge Honorable Timothy Casserly
14 15 16 17 18 19 20 21 22 23	CONSENTED TO THE ENTRY OF IT FURTHER APPEARING TO THE THEREFORE, THE COURT HERE CONSENT JUDGMENT AS SET FO Dated:JUL 2 7 2018	HE COURT THAT THE PARTIES HAVE FINAL JUDGMENT AS SET FORTH ABOVE; AND E COURT THAT THERE IS PROPER CAUSE EBY ORDERS, ADJUDGES AND DECREES THAT ORTH ABOVE BE ENTERED. TIMOTHY M. Casserly, Judge Honorable Timothy Casserly
 14 15 16 17 18 19 20 21 22 23 24 	CONSENTED TO THE ENTRY OF IT FURTHER APPEARING TO THE THEREFORE, THE COURT HERE CONSENT JUDGMENT AS SET FO Dated:JUL 2 7 2018	HE COURT THAT THE PARTIES HAVE FINAL JUDGMENT AS SET FORTH ABOVE; AND E COURT THAT THERE IS PROPER CAUSE EBY ORDERS, ADJUDGES AND DECREES THAT ORTH ABOVE BE ENTERED. TIMOTHY M. Casserly, Judge Honorable Timothy Casserly
 14 15 16 17 18 19 20 21 22 23 24 25 26 	CONSENTED TO THE ENTRY OF IT FURTHER APPEARING TO THE THEREFORE, THE COURT HERE CONSENT JUDGMENT AS SET FO Dated:JUL 2 7 2018	HE COURT THAT THE PARTIES HAVE FINAL JUDGMENT AS SET FORTH ABOVE; AND E COURT THAT THERE IS PROPER CAUSE EBY ORDERS, ADJUDGES AND DECREES THAT ORTH ABOVE BE ENTERED. TIMOTHY M. Casserly, Judge Honorable Timothy Casserly
 14 15 16 17 18 19 20 21 22 23 24 25 26 27 	CONSENTED TO THE ENTRY OF IT FURTHER APPEARING TO THE THEREFORE, THE COURT HERE CONSENT JUDGMENT AS SET FO Dated:JUL 2 7 2018	HE COURT THAT THE PARTIES HAVE FINAL JUDGMENT AS SET FORTH ABOVE; AND E COURT THAT THERE IS PROPER CAUSE EBY ORDERS, ADJUDGES AND DECREES THAT ORTH ABOVE BE ENTERED. TIMOTHY M. Casserly, Judge Honorable Timothy Casserly
 14 15 16 17 18 19 20 21 22 23 24 25 26 	CONSENTED TO THE ENTRY OF IT FURTHER APPEARING TO THE THEREFORE, THE COURT HERE CONSENT JUDGMENT AS SET FO Dated: JUL 2 7 2018	HE COURT THAT THE PARTIES HAVE FINAL JUDGMENT AS SET FORTH ABOVE; AND E COURT THAT THERE IS PROPER CAUSE EBY ORDERS, ADJUDGES AND DECREES THAT ORTH ABOVE BE ENTERED. TIMOTHY M. Casserly, Judge Honorable Timothy Casserly
 14 15 16 17 18 19 20 21 22 23 24 25 26 27 	CONSENTED TO THE ENTRY OF IT FURTHER APPEARING TO THE THEREFORE, THE COURT HERE CONSENT JUDGMENT AS SET FO Dated: JUL 2 7 2018	HE COURT THAT THE PARTIES HAVE FINAL JUDGMENT AS SET FORTH ABOVE; AND E COURT THAT THERE IS PROPER CAUSE EBY ORDERS, ADJUDGES AND DECREES THAT ORTH ABOVE BE ENTERED. Imothy M. Casserly, Judge Honorable Timothy Casserly Judge of the Superior Court

20190726-5002 FERC PDF (Unofficial) 7/25/2019 8:50:37 PM

ATTACHMENT C

AGREEMENT FOR SETTLEMENT AND RELEASE OF CLAIMS

This Agreement for Settlement and Release of Claims (the "Agreement") is entered into by and between The Hydro Company, Incorporated, a Nevada Corporation, doing business in California as the Nevada Hydro Company, Inc. ("Hydro"), and Elsinore Valley Municipal Water District, ("EVMWD") for the purpose of resolving the claims between them in the San Diego County Superior Court lawsuit styled, <u>The Hydro Company v. Elsinore Valley Municipal Water</u> <u>District</u>, SDSC case no. 37-2012-00057077-CU-BC-NC, ("Lawsuit"), and establishing their respective rights and obligations relative to the Lake Elsinore Advanced Pumped Storage Project, ("LEAPS Project") on a going forward basis. Hydro and EVMWD are collectively referred to hereinafter as the "Parties".

RECITALS

WHEREAS, EVMWD is a municipal water district organized and operating under the California Municipal Water Act of 1911, California Water Code section 71000, et seq.

WHEREAS, EVMWD is engaged in the business of providing water and water treatment services to rate payers in the Elsinore Valley and is a member agency of Western Municipal Water District which, in turn, is a member agency of the Metropolitan Water District of Southern California.

WHEREAS, under California Water Code section 71662, EVMWD is authorized to provide, generate, and deliver hydroelectric power, and acquire, construct, operate, and maintain any and all works, facilities, improvements, and property necessary or convenient for such utilization.

WHEREAS, in April, 1995, EVMWD, consistent with California Water Code section 71662, obtained a Preliminary Permit ("Preliminary Permit") from the Federal Energy Regulatory Commission (the "FERC") for the development of the Lake Elsinore Advanced Pumped Storage Project (Project No. 11504). Project No. 11504 proposed the development of a 250-megawatt hydroelectric facility and related transmission lines.

WHEREAS, Hydro is an engineering and energy consulting firm, with specialized knowledge in the development of hydroclectric facilities and related transmission lines.

WHEREAS, on or about May 15, 1997, EVMWD entered into a written contract with Hydro for the development of the LEAPS Project, ("the Development Agreement") for the development of the Lake Elsinore Advanced Pumped Storage Project (Project No. 11504). A copy of the Development Agreement is attached hereto and incorporated by reference as Exhibit 1.

WHEREAS, pursuant to the terms of the Development Agreement, EVMWD and Hydro agreed, in part, to proceed jointly with the FERC licensing application process, acquire FERC licensure, and construct and operate the LEAPS Project.

11

WHEREAS, under the terms of the Development Agreement, the District agreed, in part, that upon completion of the Project to its operational stage, the District would provide all management at Lake Elsinore necessary for operation of the Project, including, without limitation, maintenance of the water level in Lake Elsinore.

WHEREAS, on or about February 2, 2004, the District and Nevada Hydro filed a new joint application with the FERC for the development of revised Lake Elsinore Advanced Pumped Storage Project (Project No. 11858). The 1997 Development Agreement was included as an attachment to the joint application for Project No. 11858.

WHEREAS disputes subsequently arose between the Parties concerning the development of the LEAPS Project (Project No. 11858).

WHEREAS, on or about May 6, 2011, FERC issued a "request for just cause" letter to Hydro and EVMWD, requesting that the Parties provide an explanation as to why the joint application for licensure of the LEAPS Project should not be dismissed.

WHEREAS, Hydro and EVMWD responded separately to the request for just cause letter.

WHEREAS, on July 12, 2011, FERC dismissed the Parties' application for licensure of the LEAPS Project, citing "the co-applicants' divergent responses to the May 6, 2011 just cause letter".

WHEREAS, on or about July 18, 2011, EVMWD provided Nevada Hydro with a written Notice of Termination and Notice of Default purporting to terminate the 1997 Development Agreement, and made demand for the reimbursement of certain fees paid to the State Water Resources Control Board ("State Water Board") in connection with the LEAPS Project.

WHEREAS, on or about July 14, 2011, Nevada Hydro filed a new application with the FERC, in its name alone, for the development of the Lake Elsinore Advanced Pumped Storage Project (Project No. 14227). Project No. 14227 is essentially the same project as Project No. 11858 and would consist of the following: (1) A new upper reservoir (Decker Canyon) with a 200-foot-high main dam and a gross storage volume of 5,750 acre-feet at a normal reservoir surface elevation of 2,792 feet above mean sea level (msl); (2) a single 21-foot-diameter concrete power shaft and power tunnel with two steel lined penstocks; (3) an underground powerhouse with two reversible pump-turbine units with a total installed capacity of 500 megawatts; (4) an existing lower reservoir (Lake Elsinore) with a gross storage volume of 54,500 acre-feet at a normal reservoir surface elevation of 1,245 feet above msl; (5) about 32 miles of 500-kV transmission line connecting the project to an existing transmission line owned by Southern California Edison located north of the proposed project and to an existing San Diego Gas & Electric Company transmission line located to the south.

WHEREAS, on or about June 4, 2012, Nevada Hydro served a claim with EVMWD under the California Government Claims Act to recover more than \$24 million in "sunk costs" on the LEAPS Project, ('Claim").

Λ.

WHEREAS, on or about July 13, 2012, EVMWD rejected the Claim.

WHEREAS, on September 12, 2012, Hydro filed an action against the District in San Diego County Superior Court Case No. 37-2012-00057077 (the "Action"). The complaint in the Action included one cause of action for breach of contract which alleged that the District breached the Development Agreement ("Complaint"). The Complaint alleges that, contrary to the express and implied provisions of the Development Agreement, EVMWD subverted Hydro's efforts to entitle the Project, which caused FERC to dismiss the pending application for licensure, scuttling the Project, and resulting in damage to Hydro in excess of \$24 million.

WHEREAS, on or about October 24, 2012, FERC granted Nevada Hydro a preliminary permit to study the feasibility of the Lake Elsinore Advanced Pumped Storage Project ("Project No. 14227").

WHEREAS, on or about November 1, 2012, EVMWD filed an answer denying the allegations in the Complaint, and filed a cross-complaint, alleging that Hydro breached the Development Agreement by failing to prosecute reasonably the FERC License Application; failing to prosecute reasonably the Clean Water Act Section 401 water quality certification for the Project; and by failing to timely pay fees for Project-related permitting fees, including the two separate 401 Certification Fees assessed by the State Board of Equalization on behalf of the State Water Board in the amounts of \$131,294.68 for fiscal year 2010-2011 and \$113,860.00 plus continually accruing interest and penalties for fiscal year 2011-2012 in fees owing the State Water Board ("Cross-Complaint").

WHEREAS, on or about December 14, 2012, Hydro filed an answer denying the allegations in the Cross-Complaint.

WHEREAS Hydro subsequently amended and supplemented the Complaint to include a claim for reimbursement of certain fees paid to the United States Department of Agriculture, Forestry Service, which were erroneously refunded to EVMWD instead of Hydro.

WHEREAS EVMWD denies the allegations in the amended and supplemented Complaint.

WHEREAS Hydro is now attempting to revive the LEAPS Project, and has filed a new application for FERC licensure under Project number 14227-003, with the support of Grafton Asset Management, Inc., a global energy investment firm.

WHEREAS the Parties attended a private mediation conference with the Hon. J. Richard Haden, Ret., and have since discussed the potential for the global resolution of the Lawsuit.

WHEREAS the Parties now desire to resolve the Lawsuit in its entirety, and establish their respective rights and responsibilities relative to the LEAPS Project on a going forward basis.

10

NOW THEREFORE, given the facts and circumstances set forth in the Recitals, and in consideration of the terms, conditions, and covenants contained herein below, and for good and valuable consideration, the receipt and adequacy of which is hereby acknowledged, the Parties agree to be bound as follows:

TERMS AND CONDITIONS

1.0 SUMMARY OF SETTLEMENT CONSIDERATION

1.01 Extinguishment of Development Agreement. Subject to the provisions of this Agreement, the Parties acknowledge and agree that the Development Agreement is terminated, and all rights and obligations thereunder are extinguished.

1.02 Submission of Consent Judgment; <u>Execution of Water Supply and Management</u> <u>Agreement in Principle</u>. The Parties shall execute an Agreement in Principle for a Water Supply and Management Agreement as set forth in Article 2.0 herein below.

1.03 <u>Cooperation with Hydro on the LEAPS Project</u>. EVMWD shall cooperate with Hydro during the entitlement, development, and construction of the LEAPS Project as set forth in Article 3.0 herein below.

1.04 <u>Monetary Consideration</u>. EVMWD shall pay and forgive the monetary sums set forth in Article 4.0 herein below.

1.05 <u>Mutual Releases</u>. The Parties shall mutually waive and release claims against one another arising out of the Lawsuit as set forth in Article 5.0 herein below.

1.06 <u>Dismissal of Lawsuit</u>. Hydro shall dismiss the operative Complaint with prejudice and EVMWD shall dismiss the cross-complaint with prejudice as set forth in Article 6.0 herein below.

1.07 <u>Attorney's Fees and Costs</u>. Except as otherwise provided herein below, each Party shall bear its own attorney fees, expert witness fees, and litigation costs incurred in connection with the Lawsuit.

2.0 SUBMISSION OF CONSENT JUDGMENT; EXECUTION OF WATER SUPPLY AND MANAGEMENT AGREEMENT

2.01 <u>Submission of Consent Judgment</u>. The Parties shall execute and cooperate in submitting and seeking approval of this Agreement and a proposed consent judgment in the form attached hereto as Exhibit 4, which confirms the terms of the District's prior agreement set forth in Section 7.5 of the Development Agreement to provide the Water Management Services upon licensing and completion of the LEAPS Project, ("Consent Judgment").

2.02 <u>Agreement in Principle</u>. Concurrently with the execution of this Agreement, the Parties agree to enter into the Agreement in Principle for a Water Supply and Management

2

Agreement in the form attached hereto as Exhibit 2, ("Agreement in Principle"), which is an agreement that will allow the Parties to work together to plan and prepare for the execution of a final Water Supply and Management Agreement for the LEAPS Project. Hydro is authorized to disclose the Agreement in Principle to FERC, and any other regulatory or administrative agency needing to know, and to represent that that the Agreement in Principle constitutes an agreement in principle between the Parties on the material terms of a contemplated Water Supply and Management Agreement, pending entry of a final and enforceable Consent Judgment, or finalization and execution of a Definitive WSMA as defined herein below.

Finalization and Execution of Definitive Agreement. The Parties shall, in good 2.03 faith, negotiate and perform all acts, satisfy all conditions, and execute all documents as may be necessary and advisable to duly and timely finalize and execute a definitive Water Supply and Management Agreement on the terms set forth in the Agreement in Principle, ("Definitive WSMA") either through entry of the Consent Judgment, or, in the event the Consent Judgment is not entered or does not become final and enforceable, by finalization and approval by the Parties of a Definitive WSMA in compliance with the California Environmental Quality Act ("CEQA"). During the negotiation of the definitive WSMA, the Parties shall negotiate diligently and in good faith. The Parties shall cooperate with each other and supply such documents and information as may be reasonably requested by the other to facilitate the conduct of the negotiations. The Parties shall exercise reasonable and good faith efforts to timely and duly complete discussions relating to the terms and conditions of a Definitive WSMA and such other related matters, as may be necessary to execute and effect a Definitive WSMA. In negotiating the precise terms and conditions of a Definitive WSMA, if any, the Parties shall retain their respective discretionary authority; provided, however, that the definitive WSMA shall be consistent with the terms of the Agreement in Principle.

2.03 <u>Negotiation and Execution of Third Party Agreements</u>. EVMWD shall, in good faith, negotiate, secure, and execute third party agreements necessary and advisable to effect the intent of the Agreement in Principle and achieve a Definitive WSMA. Such third party agreements shall include, by way of example and not as a limitation, water supply agreements with Western Municipal Water District, and or cooperation and understanding agreements with the City of Lake Elsinore, to the extent such agreements are necessary.

3.0 COOPERATION WITH HYDRO FOR THE LEAPS PROJECT

EVMWD shall cooperate with Hydro in good faith for the successful entitlement, development, and construction of the LEAPS Project. Without limiting the generality of the foregoing, EVMWD's cooperation shall include:

3.01 <u>No Affirmative Opposition or Interference</u>. At no time shall EVMWD directly or indirectly oppose, interfere with, or cause any third party to oppose or interfere with, any effort or proceeding to entitle, develop or construct the Project, including without limitation, the pending FERC application for Project No. 14227, State Water Resources Control Board proceedings for water quality certification for the Project under Section 401 of the federal Clean Water Act ("401 Certification"), or proceedings before the United States Forest Service; nor

l

shall EVMWD directly or indirectly prevent any consultant, lobbyist, or other third party from engaging or working with Hydro on the LEAPS Project.

3.02 <u>Withdrawal of Affirmative Opposition</u>. EVMWD shall withdraw and otherwise unwind any affirmative opposition to the LEAPS Project that it has lodged with any governmental, administrative, regulatory or public agency, political body, and/or private interest group, including without limitation, the County of Riverside, since Hydro announced its intention to apply for licensure on Project No. 14227 in June, 2017. EVMWD shall submit a letter in the form attached hereto as Exhibit 3 to be submitted to FERC by the District withdrawing any prior affirmative opposition and supporting the benefits of additional water being stored in Lake Elsinore in connection with Project No. 14227.

3.03 <u>Good Faith Consideration of Environmental Studies and Reports</u>. Hydro will be responsible to commission and pay for any environmental studies and reports in connection with the review and approval of the Project and the Definitive WMSA. The Parties anticipate that the State Water Resources Control Board will serve as the CEQA lead agency in connection with the 401 Certification, which is expected to evaluate the water quality effects of the Project, including those associated with the water supplies addressed in the proposed Water Supply and Management Agreement and that EVMWD will serve as a "Responsible Agency" as defined by the CEQA Guidelines. EVWMD shall consider all such studies and reports honestly and in good faith, and shall not misrepresent to the public or otherwise mischaracterize in any forum, any finding in any such study or report.

3.04 <u>Responding to Requests for Information</u>. EVMWD shall cooperate with Hydro in responding to any request for information from any governmental, administrative, regulatory or public agency, political body, private interest group, or other person or entity connected to or concerned with the entitlement, development, financing, and/or construction of the LEAPS Project, provided that Hydro shall reimburse EVMWD for all extraordinary costs incurred by EVMWD in responding to such requests within thirty (30) days from the presentation of an invoice documenting such extraordinary costs.

3.05 Joint Press Release Regarding Settlement. Without limiting any other obligation in this Agreement, the Parties, to avoid conflicting or divergent accounts of the fact of settlement or content of this Agreement, shall cooperate in the timing and content any press release regarding the fact of settlement or content of this Agreement. The Parties covenant and agree to cooperate in good faith in the production of any statement as may be reasonably advisable to further inform the public regarding the Project or any anticipated effect of the Project on the Lake.

4.0 MONETARY CONSIDERATION

EVMWD shall pay and forgive the following monetary sums:

4.01 <u>Return of USFS Check</u>. Upon the execution of this Agreement, EVMWD shall return to Hydro the sum of \$154,851.76, which is the amount of the refund EVMWD received from the United States Forest Service in connection with the LEAPS Project, ("USFS Check").

R

Reimbursement of the USFS Check shall be made payable to "Nevada Hydro, Inc.", and shall be delivered to Yale & Baumgarten, LLP, at 1450 Frazee Road, Suite 403, San Dicgo, California 92108, or shall be made by wire transfer as Hydro may direct.

4.02 <u>Release of Claim for State Water Board and Other Fees</u>. Consistent with the release set forth in Article 5.0, EVMWD shall release its claim to recover from Hydro monies paid to the State Water Board or others in connection with the LEAPS Project.

4.03 <u>Release of Claim for Reimbursement Under Development Agreement</u>. Consistent with the release set forth in Article 5.0, EVMWD shall release any claim for reimbursement from Hydro as provided for in Paragraphs 3.1 (a) and (b) of the Development Agreement.

4.04 <u>Amount of Additional Monetary Compensation</u>. As further consideration for the waivers and releases, and dismissal of the Lawsuit as set forth in Articles 5.0 and 6.0, EVMWD shall pay Hydro the sum of two million dollars (\$2,000,000.00), ("Additional Monetary Compensation").

4.05 Payment of Additional Monetary Compensation. The Additional Monetary Compensation shall be paid by EVMWD to Hydro within thirty (30) days of the execution of this Agreement. All payments of Additional Monetary Compensation shall be deposited into an interest bearing escrow account (escrow holder of Hydro's choice), and shall, unless the provisions of Article 9.0 are invoked, be irrevocably distributed by the escrow holder to Hydro upon issuance of Notice to Proceed. In the event Hydro elects to return to the status quo ante pursuant to Article 9.0, the Additional Monetary Compensation shall remain on deposit with the escrow holder pending final resolution of the Lawsuit. Upon final resolution of the Lawsuit by judgment or settlement, the escrow holder shall pay (or return as the case may be) the Additional Monetary Compensation to the Party in whose favor judgment is entered, or as may be directed by the Parties pursuant to a mutually executed settlement agreement. This section 4.05 shall survive a termination of this Agreement and return to the status quo ante under Article 9.0.

5.0 MUTUAL RELEASE AND WAIVER OF CLAIMS

5.01 <u>Release and Waiver of Claims by Hydro</u>. Except for the rights and obligations set forth in this Agreement, Hydro, for itself and on behalf of its agents, attorneys, employees, insurers, owners, officers, directors, shareholders, members, principals, predecessors, partners, affiliates, successors, subsidiaries, assigns, and all other persons, firms or entities acting on its behalf, hereby fully and forever completely releases, acquits and discharges EVMWD, as well as its agents, attorneys, employees, insurers, owners, officers, directors, shareholders, members, principals, predecessors, partners, affiliates, successors, subsidiaries, spouses, heirs, assigns, and all other persons, firms or entities acting on its behalf, (collectively "EVMWD Releasees") from any and all claims, demands, losses, damages, costs, attorneys' fees, actions, causes of action, liabilities of whatever kind and nature, whether known or unknown, suspected or unsuspected, claimed or unclaimed, which it has or might in the future have against EVMWD Releasees: arising out of or in any way related to or connected with the Development Agreement or the Lawsuit.

1

5.02 <u>Release and Waiver of Claims by EVMWD</u>. Except for the rights and obligations set forth in this Agreement, EVMWD, for itself and on behalf of its agents, attorneys, employees, insurers, owners, officers, directors, shareholders, members, principals, predecessors, partners, affiliates, successors, subsidiaries, assigns, and all other persons, firms or entities acting on its behalf, hereby fully and forever completely releases, acquits and discharges Hydro, as well as its agents, attorneys, employees, insurers, owners, officers, directors, shareholders, members, principals, predecessors, partners, affiliates, successors, subsidiaries, spouses, heirs, assigns, and all other persons, firms or entities acting on its behalf, (collectively Hydro Releasces") from any and all claims, demands, losses, damages, costs, attorneys' fees, actions, causes of action, liabilities of whatever kind and nature, whether known or unknown, suspected or unsuspected, claimed or unclaimed, which it has or might in the future have against Ilydro Releasces, arising out of or in any way related to or connected with the Development Agreement or the Lawsuit.

5.03 <u>Acknowledgement of Scope of Release</u>. It is acknowledged and understood by the Parties, and each of them, that there is a risk that, as of now and/or subsequent to the execution of this Agreement, the Parties, and each of them, their heirs, successors or assigns may discover or may incur or suffer additional loss, damage or injury that is or may be related to the Development Agreement and/or the Lawsuit, but that said loss or damage or injury is unknown or unexpected at the time of the execution of this Agreement. There is also a risk that loss, damage or injury now known may become worse or greater than now known or expected. The purpose of this Agreement is to release the Parties, and each of them, from all such known or unknown, expected or unexpected, matured or unmatured claims. The Parties, and each of them, acknowledge that this Agreement and all releases and waivers contained herein are intended to and do apply to all such known or unknown, expected and unexpected, risk, losses, damage and/or injuries.

5.04 <u>Waivers of Civil Code Section 1542</u>. The Parties, and each of them, expressly waive and understand that they are waiving all rights under Section 1542 of the California Civil Code. Said section reads as follows:

"A GENERAL RELEASE DOES NOT EXTEND TO CLAIMS WHICH THE CREDITOR DOES NOT KNOW OR SUSPECT TO EXIST IN HIS OR HER FAVOR AT THE TIME OF EXECUTING THE RELEASE, WHICH IF KNOWN BY HIM OR HER MUST HAVE MATERIALLY AFFECTED HIS OR HER SETTLEMENT WITH THE DEBTOR."

5.05 <u>Effectiveness of Releases</u>. The effectiveness of the releases set forth in this section are subject to the provisions of Article 8.0 and Article 9.0 herein below.

6.0 ENTRY OF CONSENT JUDGMENT; DISMISSAL OF LAWSUIT; RETENTION OF JURISDICTION

6.01 <u>Survival of this Agreement</u>. This Agreement shall survive entry of the Consent Judgment by the Court.

,l-

6.02 <u>Dismissal of the Lawsuit</u>. In the event the Consent Judgment is not entered by the Court the Parties, by and through their attorneys of record shall dispose of the Lawsuit by filing a dismissal of the entire action with prejudice; each party to bear its own attorney fees, expert witness fees, and costs.

6.03 <u>Retention of Jurisdiction: Enforcement of Agreement</u>. The court shall retain jurisdiction to enforce this Agreement pursuant to Code of Civil Procedure section 664.6 and the dispute resolution and remedies procedures contained in Article 8.0. Without limiting the generality of the foregoing, the Court, in any proceeding to enforce this Agreement under Code of Civil Procedure section 664.6 after the Consent Judgment is entered and has become final, shall have the authority to amend or supplement the Consent Judgment to provide for enforcement of this Agreement.

7.0 **REPRESENTATIONS AND WARRANTIES**

7.01 <u>Representations and Warranties</u>. As material consideration for the execution of this Agreement, the Parties make the following representations and warranties, which shall survive the execution and delivery of this Agreement:

(a) Each is duly organized, validly existing and in good standing under the laws of its jurisdiction of formation.

(b) Each has the right, power, legal capacity and authority to execute and enter into this Agreement, to undertake the obligations, perform the acts, and execute the documents required or advisable under this Agreement.

(c) Neither the execution and delivery of this Agreement, nor any other document, instrument or agreement to be executed pursuant hereto, nor the consummation of the transactions contemplated herein, nor compliance with the terms and provisions hereof or with the terms and provisions of any other instrument, agreement or document to be executed hereunder, nor any covenants made or rights granted hereunder, will conflict or will be inconsistent with, or will result in any breach of, any of the terms, covenants, conditions or provisions of any agreement or other instrument to which it is a party or by which it may be bound or to which it may be subject, or will violate any provision of any charter, organizational document, bylaw, resolution, or will in any way violate or infringe upon any rights belonging to any third party person, firm or entity.

(d) It will not enter into any agreement or other commitment which would interfere with the full and prompt performance of its obligations under this Agreement.

7.02 Indemnity. EVMWD agrees to defend, indemnify and hold Hydro Releasees (as defined hereinabove) from and against any and all loss, damage, liability or expense (including costs and attorneys' fees) which Hydro Releasees may incur by reason of, or in connection with, any breach of the foregoing representations. Hydro agrees to defend, indemnify and hold EVMWD Releasees (as defined hereinabove) from and against any and all loss, damage, liability

1-

or expense (including costs and attorneys' fees) which EVMWD Releasees may incur by reason of, or in connection with, any breach of the foregoing representations. The duty to defend, indemnify, and hold harmless shall not extend to any claims brought against EVMWD, Hydro Releasees, or others alleging challenging the validity or execution of this Agreement. In the event such an action is brought against EVMWD, Hydro Releasees, or others associated with the approval and/or execution of this Agreement, each party shall bear its own attorney fees and costs in the defense of such an action. Unless otherwise mutually agreed, the District and Hydro agree to vigorously defend any such action challenging the approval and/or execution of this Agreement, including the Agreement in Principle, to and through "Final Judgment." For purposes of this Agreement, Final Judgment means through final appeal of any appealable adverse order, ruling or judgment in the trial court. In the event any third party action challenging the approval and/or execution of this Agreement results in a final adverse judgment and a final award of attorney's fees and costs in favor of the third party challenger, the Parties shall share equally in the payment of such fees and costs.

8.0 DEFAULT; BREACH; DISPUTE RESOLUTION AND REMEDIES

8.01 <u>Default by EVMWD</u>. In event EVMWD fails to timely and duly perform any obligation or satisfy any condition required under this Agreement, it shall be deemed in default. Unless Hydro deems the default to be an incurable breach, EVMD shall have 10 business days from written notice of default to cure the default, unless additional time is reasonably required to cure. If EVMWD fails to cure said default within the time provided, it shall be deemed to be in breach of this Agreement.

8.02 <u>Default by Hydro</u>. In event Hydro fails to timely and duly perform any obligation or satisfy any condition required under this Agreement, it shall be deemed in default. Unless EVMWD deems the default to be an incurable breach, Hydro shall have 10 business days from written notice of default to cure the default, unless additional time is reasonably required to cure. If Ilydro fails to cure said default within the time provided, it shall be deemed to be in breach of this Agreement.

8.03 Dispute Resolution. In the event of any dispute between the Parties arising out of this Agreement, including a claim of breach, the Parties shall first attempt to resolve their disputes by way of mediation before the Hon. J. Richard Haden at JAMS San Diego within sixty (60) days from the onset of the Dispute. Mediation fees shall be split equally between the Parties. If Judge Haden is unavailable or unable to serve, the Parties shall meet and confer within five (5) days of notice of unavailability, and mutually agree on a replacement mediator. If the Parties cannot mutually agree on a replacement mediator, either Party may petition the court for the appointment of a replacement mediator on an ex parte basis after proper notice under the California Rules of Court. Notwithstanding the foregoing, nothing in this section shall preclude either party from seeking a provisional remedy in a court of competent jurisdiction pending completion of the mediation process.

8.04 <u>Rights and Remedies in Event of Breach</u>. In the event of a breach of this Agreement, the Parties shall be entitled to pursue all remedies available at law or in equity. In any action by Hydro under this section 8.04, nothing shall preclude Hydro from seeking and

10

1

recovering as a component part of its damages for breach of this Agreement by EVMWD, the sunk costs alleged as damages in the Lawsuit, to the extent such sunk costs would have been recoverable by Hydro upon the successful completion of the Project No. 14227.

8.05 <u>Attorney's Fees and Costs</u>. In any suit, arbitration or other proceeding brought to interpret or enforce this Agreement, or to assert this Agreement as a defense to any proceeding, the prevailing Party shall be entitled to an award of reasonable attorneys' fees, expert witness fees, and costs, in addition to any other relief to which it is entitled. This provision shall not apply to any action brought as part of the return to status quo ante set forth in Article 9.0.

9.0 CONDITION SUBSEQUENT

In the event Hydro is not in breach of any of the covenants contained in this Agreement and has negotiated diligently and in good faith, and the Parties have engaged in dispute resolution pursuant to this Agreement, but the Parties cannot reach a definitive WSMA consistent with the terms in the Agreement in Principle, Hydro shall have the right to declare a return to the status quo ante. For purposes of this Agreement, a return to the status quo ante shall include a setting aside of the dismissals of the Lawsuit nunc pro tunc, nullification of the Releases, including but not limited to the Release of Claims set forth in Sections 4.02, 4.03, 5.01, 5.02, 5.03, 5.04, and 5.05 of this Agreement with each Party retaining each and every right or defense on both the First Amended Complaint and Cross-Complaint, that it had or may have had as of the date of dismissal without regard to waivers and releases contained in this Agreement. For purposes of this section, each Party expressly agrees that all time accrued from the date of filing of the original Complaint to the date of dismissal provided in Article 6.0 shall not count against the five year period provided by Code of Civil Procedure section 583.310. In the event Hydro elects to return to the status quo ante, this Agreement and all of the obligations herein, unless expressly stated otherwise, shall terminate and be of no further force and effect. In the event the Court enters the Consent Judgment, and that Consent Judgment becomes final and enforceable, the Condition Subsequent will be deemed satisfied.

10.0 GENERAL PROVISIONS

10.01 <u>Good Faith Negotiation</u>. The Parties to this Agreement, and each of them, acknowledge: (a) this Agreement and its reduction to final written form is a result of extensive good faith negotiations between the Parties through their respective counsel; (b) the Parties understand the meaning and effect of this Agreement after having had an opportunity to consult with counsel; and (c) any statute or rule of construction that ambiguities are to be resolved against the drafting parties shall not be employed in the interpretation of this Agreement.

10.02 <u>Governing Law</u>. This Agreement is made and entered into in the State of California and shall in all respects, be interpreted, enforced and governed by the laws of the State of California.

10.03 <u>Interpretation: Severability</u>. Paragraph headings are for reference only and shall not affect the interpretation of any paragraph herein. Should any provision of this Agreement be declared by any Court to be illegal or invalid, the validity of the remaining parts, terms, or

11

1_

provisions shall not be affected thereby, and said illegal and/or invalid part, term, or provision shall be deemed not to be a part of the Agreement.

10.04 <u>No Admissions</u>. Each Party understands that this Agreement is the result of a compromise, and the furnishing of the above described consideration shall never at any time for any purpose be construed as an admission of any liability by any Party hereto, and each Party denies having engaged in any wrongful conduct.

10.05 <u>Final Agreement: Modification and Waiver</u>. This Agreement constitutes the entire agreement between the Parties hereto pertaining to the subject matter hereof, and all prior or contemporaneous agreements, representations or understandings by and between the Parties, whether written or oral, are superseded and merged herein. No supplement, amendment or modification of this Agreement shall be valid or binding unless in writing and executed by both Parties. Neither Party shall be deemed to have waived any provision in this Agreement, unless specifically agreed to in writing and signed by the Party effecting the waiver. No waiver of any provision of this Agreement shall be deemed to constitute a continuing waiver of that provision, nor shall it be deemed to constitute a waiver of any other provision.

10.06 <u>Binding on Successors</u>. This Agreement is and shall be binding upon, and shall inure to the benefit of the Parties, and each of them, including their respective past, present and future officers, directors, stockholders, attorneys, agents, servants, representatives, employees, subsidiaries, affiliates, partners, members, predecessors, successors-in-interest, heirs, assigns and all other persons, firms or corporations with whom any of the former have been, or now or may hereinafter be affiliated.

10.07 <u>Time is of the Essence</u>. Time is of the essence in the performance of each and every material obligation contained in this Agreement.

10.08 <u>Further Assurances</u>. The Parties shall do, execute, acknowledge and deliver such further acts, deeds, conveyances, assignments, notices of assignment or transfer and assurances as the requesting Party may reasonably require in order to better assure, convey, grant, assign, transfer and confirm upon the requesting Party the rights now or hereafter intended to be granted under this Agreement or any other instrument executed in connection with this Agreement; provided, however, no Party shall be obligated to provide any further assurance that would materially increase the liabilities or obligations of such Party hereunder or materially reduce the rights and benefits of such Party hereunder.

10.09 Notices. All notices, demands, requests, consents and waivers under this Agreement shall be in writing, shall refer to this Agreement and shall be delivered electronically and personally, or by registered or certified mail, postage prepaid, return receipt requested, or by a nationally recognized overnight courier, and addressed as set forth below. Any notice shall be deemed to have been given on the first (1st) Business Day on or after the date of electronic transmission.

III

10

To Hydro:

Rexford J. Wait Nevada Hydro Company, Inc. 2416 Cades Way Vista, California 92083 rwait@controltechnology.org

With copies to

David W. Baumgarten, Esq. Yale & Baumgarten, LLP 1450 Frazee Rd., Suite 403 San Diego, California 92108 baum@yblaw.com

David Aladjem Downey Brand LLP 621 Capitol Mall, 18th Floor Sacramento, CA 95814 daladjem@downeybrand.com

To EVMWD:

John Vega, General Manager Elsinore Valley Municipal Water District 31315 Chaney St. Lake Elsinore, CA 92530

With copies to

James Gilpin, Esq. Best Best & Krieger LLP 655 West Broadway, 15th Floor San Diego, California 92101 James.Gilpin@bbklaw.com

Steven Anderson, Esq. Best Best & Krieger LLP 655 West Broadway, 15th Floor San Diego, California 92101 Steve.Anderson@bbklaw.com

10.10 <u>Execution in Counter-Parts</u>. This Agreement may be executed in counter-parts, with the same force and affect as if executed in one complete document. A signature sent by

127

one party to this Agreement to the other party via facsimile or in Portable Document Format ("PDF") shall be treated as an original.

10.11 <u>Warranty of Capacity</u>. Each individual executing this Agreement warrants that he or she has the authority to sign, and, as the case may be, pay or receive the Additional Monetary Compensation, on behalf of the person or entity for whom he or she is signing.

In witness whereof, the undersigned have executed this Agreement on the dates affixed by their respective signatures.

d, doing da Hydro
District

02335.00306\31299624.1

2

one party to this Agreement to the other party via facsimile or in Portable Document Format ("PDF") shall be treated as an original.

10.11 <u>Warranty of Capacity</u>. Each individual executing this Agreement warrants that he or she has the authority to sign, and, as the case may be, pay or receive the Additional Monetary Compensation, on behalf of the person or entity for whom he or she is signing.

In witness whereof, the undersigned have executed this Agreement on the dates affixed by their respective signatures.

Dated: July, 2018	The Hydro Company, Incorporated, doing business in California as the Nevada Hydro Company, Inc.
	By: Rexford J. Wait, President
Dated: July, 2018	Elsinore Valley Municipal Water District
	By: QQ (bc John Vega, General Manager

02335.00306\31293624.1

EXHIBIT 1

DEVELOPMENT AGREEMENT by and between ELSINORE VALLEY MUNICIPAL WATER DISTRICT and THE HYDRO COMPANY, INCORPORATED

This DEVELOPMENT AGREEMENT ("Agreement"), made this 15th day of May, 1997, by and between the ELSINORE VALLEY MUNICIPAL WATER DISTRICT, a Municipal Water District organized pursuant to section 71000 *et seq.* of the Water Code of the State of California ("District") and THE HYDRO COMPANY, INCORPORATED, a corporation organized under the laws of the State of Nevada ("Company"), with District and Company sometimes being referred to herein as the "Parties".

RECITALS

WHEREAS, District wishes to utilize the stabilization benefits of the Lake Management Project to develop a revenue source for the costs associated with the Lake Management Facilities through the generation of hydroelectric power; and

WHEREAS, to meet this goal, District has begun the process to develop the Lake Elsinore Advanced Pumped Storage Project and related transmission facilities ("Project"); and

WHEREAS, District has received a preliminary permit from the Federal Energy Regulatory Commission ("FERC"), Project No. 11504-000, dated April 7, 1995, to begin development of the Project, a copy of which is attached to this Agreement as Exhibit "A" ("Preliminary Permit"); and

WHEREAS, the Preliminary Permit requires that an application be submitted to the FERC within three years to obtain the license required to construct and operate the Project ("FERC License"); and

WHEREAS, District supports the continued development of the Project as in the public interest but does not wish to spend the remaining funds required to obtain the FERC License and to construct and operate the Project; and

WHEREAS, Company desires to continue with the development of the Project, namely, to proceed with the FERC License application process, to acquire the FERC License in the District's name or jointly in the District's and Company's name, and to construct and operate the Project; and

RVBUS\DMM\44723

1

•

WHEREAS, District and Company have agreed that it is mutually beneficial to enter into this Agreement to allow the Project to proceed with minimal additional expenditure of public funds and without delay in the FERC License application and in the construction and operation of the Project.

AGREEMENT

NOW, THEREFORE, for and in consideration of the foregoing premises and the agreements, covenants, representations, and warranties hereinafter set forth and other good and valuable consideration, the receipt and adequacy of which are acknowledged and agreed, the Parties agree as follows:

1. Completion of the Project Entitlements; Certain Related Matters.

1.1 Company promptly and timely will take all actions required and necessary to fully entitle the Project. Such actions will include, without limitation, completion and submittal of the FERC License application for the Project, development of all studies, reports, plans, and such other data as required in support of the FERC License application, including, without limitation, a draft Environmental Assessment or Environmental Impact Statement pursuant to the National Environmental Policy Act. Company also agrees to conduct any necessary scoping, consultation, and sites visits required as part of the FERC License application.

1.2 Company promptly and timely will obtain any other federal, state, and local entitlements required for the FERC License application and for the construction and operation of the Project ("Related Entitlements").

1.3 The FERC License application and applications for Related Entitlements will be submitted only in either the name of "District" or the name of "District and Company" as Company shall determine in its sole discretion.

1.4 Company will provide all necessary funding and will pay all expenses and costs to complete and submit the FERC License application, to obtain the FERC License, and to obtain Related Entitlements.

2. Development Rights of Company.

2.1 At the Effective Time (as defined in Section 4.1 hereof) and except as otherwise stated in Section 2.2 hereof and elsewhere in this Agreement, District hereby shall grant to Company the exclusive right to develop the Project, which exclusive right shall include, without limitation, the right: (i) to arrange for all necessary licenses and permits, including, without limitation,

RVBUS\DMM\44723

-2-

the FERC License and Related Entitlements; (ii) to arrange for construction financing; and (iii) to raise equity and to determine other equity participants in the Project, if any.

2.2 Subject to District's Condition Subsequent (as defined in Section 12 hereof), the exclusive right referred to in Section 2.1 hereof shall include the right (i) to form a separate legal entity to hold title to the Project, which entity shall be owned exclusively by the Company and other equity participants, if any; (ii) to acquire from District, at no additional cost, all legal and equitable title and interests in and to the Project, the FERC License and Related Entitlements belonging to the District or belonging jointly to District and Company; and (iii) to transfer by sale, lease, assignment, or any other means, all legal and equitable title and interests in and to the Project, the FERC License and Related Entitlements, and this Agreement, subject to the consent of the District, which consent shall depend solely upon the financial capacity of the transferee of Company to construct and/or operate the Project, and which consent shall not be unreasonably withheld.

2.3 District hereby agrees to make every reasonable effort necessary or appropriate to effectuate the rights referred to in Sections 2.1 and 2.2 hereof, including, without limitation, the execution of deeds of conveyance, assignments, releases, and powers of attorney.

2.4 Subject to Section 6.7 hereof, Company will provide all necessary funding and . will pay all expenses and costs in connection with construction and operation of the Project.

3. Payment To District.

3.1 After satisfaction of District's Condition Subsequent and at the successful closing of all financing and/or equity contribution required to construct and operate the Project, and solely contingent upon such successful closing, Company will pay, within thirty (30) days thereafter, District as follows, which amounts, unless otherwise agreed herein, shall comprise the sole consideration to which District is entitled herein:

a. Company will reimburse District for all of its expenditures, together with interest thereon at the rate of six percent (6%) per annum calculated from the date each such expenditure was made, in connection with the Project through the date of such closing. Such expenditures include, without limitation, expenditures accrued but not paid and expenditures for consultant and attorneys' fees and costs. The Parties agree that the amount of such expenditures, including interest, at the Effective Time as defined in Section 4.2 hereof shall be \$978,752.43. District shall provide Company with reasonable access to District's books and records maintained in accordance with generally accepted accounting principles as consistently applied by District and as necessary for Company to verify the foregoing amount or any adjustment thereto.

b. Company will pay District five percent (5%) of the "net profit" received by Company. For this purpose, the term "net profit" means: The total amount of funds available to

RVBUS\DMM\44723

-3-

the Company as of the closing of all necessary construction financing (whether such funds are received in the form of debt, equity, or otherwise) ("Total Available Funds")—*less:*

(i) Company's ordinary and necessary expenditures, together with interest thereon at the rate of six percent (6%) per annum, in connection with the Project incurred through the date of such closing; and

(ii) amounts payable to District pursuant to the next above Clause

(a); and

4

(iii) One percent (1%) of the Total Available Funds, to be paid to the Company as a development fee.

c. Unless otherwise provided herein, District shall have no other interest in or claim to any amounts received by Company at the closing of construction financing or accruing to the Project during its operation due to energy sales, capacity sales, or otherwise.

3.2 Company will pay District for the performance of water management services, which performance shall include, without limitation, maintaining the water level sufficient for operation of the Project, at Lake Elsinore from revenues resulting from the power generation operations of the Project District's cost for such performance of services plus an amount equal to ten percent (10) thereof for District's overhead costs.

3.3 In its good faith discretion, Company will use reasonable efforts to obtain reimbursement for District for some portion of the expenses and costs incurred by District in connection with the Lake Management Project. District represents that such expenses and costs are in the total amount of \$39,538,897.98. District shall provide Company with reasonable access to District's books and records maintained in accordance with generally accepted accounting principles as consistently applied by District and as necessary for Company to verify the foregoing amount or any adjustment thereto. Because the Parties recognize that the Project could not be financed if repayment of such amount is required, this provision is not a material term of this Agreement.

4. Effectiveness: Actions of District and Company; Termination; Default

4.1 <u>Effective Time</u>. The effectiveness of this Agreement ("Effectiveness") shall be at 10:00 A.M. Lake Elsinore, California, local time on the fifth business day following the execution of this Agreement, unless otherwise agreed to by the Parties ("Effective Time").

4.2 <u>Action of District at Effective Time</u>. At the Effective Time, District shall deliver or have delivered to Company the following:

RVBUS\DMM44723

-4-

(i) copies of resolutions duly adopted by District authorizing and approving District's performance of the transactions contemplated in this Agreement and the delivery of the documents described hereunder, certified as true and of full force as of the Effective Time by appropriate representatives of District;

(ii) a certificate, dated as of the Effective Time, of an appropriate representative of District certifying that as of the Effective Time all of the representations and warranties by or on behalf of District contained in this Agreement are true and correct and the covenants and agreements of District to be performed prior to or as of the Effective Time pursuant to this Agreement have been performed; and

(iii) a certificate of incumbency, dated as of the Effective Date, for the representation of District making the certifications described hereunder and for executing this Agreement.

4.3 <u>Action of Company at Effective Time</u>. At the Effective Time or other time stated herein, Company shall have delivered to District the following:

(i) copies of resolutions duly adopted by Company authorizing and approving Company's performance of the transactions contemplated in this Agreement and the delivery of the documents described hereunder, certified as true and of full force as of the Effective Time by appropriate officers of Company;

(ii) a certificate, dated as of the Effective Time, of an officer of Company certifying that as of the Effective Time all of the representations and warranties by or on behalf of Company contained in this Agreement are true and correct and the covenants and agreements of Company to be performed prior to or as of the Effective Time pursuant to this Agreement have been performed;

(iii) a certificate of incumbency, dated as of the Effective Date, for the officer of Company making the certifications described hereunder and for executing this Agreement; and

(iv) within thirty (30) days after execution of this Agreement, a copy, certified by the Company as true and correct, of its application for a certification of qualification to do business of Company from the State of California.

4.4 <u>Termination</u>. If the FERC denies the License, this Agreement shall terminate upon the earlier to occur of default (as defined in Section 4.5 hereof) or the receipt of notice of the denial, unless Company, in its sole discretion, seeks FERC reconsideration or appellate review. If
 FERC reconsideration or appellate review is unsuccessful, this Agreement shall terminate upon

RVBUS\DMM44723

1 . T

receipt of notice of final completion of the review process. Termination shall relieve both parties of any further obligations under this Agreement, although each shall continue to have any and all remedies for any breach of any Agreement obligation which occurred prior to the date of termination. If the FERC grants the License without conditions, or grants the License with conditions acceptable to the Company in its sole discretion, this Agreement shall remain in force until the earlier of the following two events: (i) end of the life of the project; or (ii) the Company's sale, lease, assignment, or transfer by any means, of the Company's legal and equitable title and interests in and to the Project.

4.5 <u>Default</u>.

4.5.1 <u>Default by Company</u>. The occurrence of any one or more of the following events shall constitute an "Event of Default" hereunder by Company:

a. The failure by company to obtain qualification to do business in the State of California.

b. The failure by Company to make any payment required to be made by hereunder, as and when due, where such failure shall continue for a period of ten (10) days after the amount is due. If any payment due from Company is not received by District within ten (10) days of when due, Company shall pay District an additional sum of ten percent (10%) of the overdue payment as a late charge. The parties agree that this late charge represents a fair and reasonable estimate of the administrative cost that District will incur by reason of a late payment by Company. Acceptance of any late payment charge shall not constitute a waiver from exercising any of the other rights and remedies available to District under this Agreement, at law or in equity, including, but not limited to, any interest charges imposed herein.

c. The failure by Company to observe or perform any of the express or implied covenants of this Agreement to be observed or performed by Company, where such failure shall continue for a period of thirty (30) days after written notice thereof is received by Company from District; provided, however, that it shall not be deemed an Event of Default by Company if Company shall commence to cure such failure within said thirty (30)-day period and thereafter diligently prosecute such cure to completion.

d. If there occurs an Event of Default by Company, in addition to any other remedies available to District at law or in equity, District shall have the option to terminate this Agreement and all rights of Company hereunder.

4.5.2 <u>Default by District</u>. The occurrence of any one or more of the following events shall constitute an "Event of Default" hereunder by District:

RVBUS\DMM\44723

41

٩.

a. The failure by the District to perform any responsibility or transfer any interest as specified in this Agreement

b. The failure by District to observe or perform any of the express or implied covenants of this Agreement to be observed or performed by District, where such failure shall continue for a period of thirty (30) days after written notice thereof is received by District from Company; provided, however, that it shall not be deemed an Event of Default by District if District shall commence to cure such failure within said thirty (30)-day period and thereafter diligently prosecute such cure to completion.

c. If there occurs an Event of Default by District, in addition to any other remedies available to Company at law or in equity, Company shall have the option to terminate this Agreement and all rights of District hereunder.

5. <u>Representations and Warranties of District</u>. As of the date hereof District represents and warrants to Company the following:

5.1 <u>Capacity</u>. District is a Municipal Water District duly organized and validly existing under the laws of the State of California with all requisite power and authority.

5.2 <u>Authorization: Contract Binding</u>. The execution, delivery, and performance by District of this Agreement and other agreements and transactions contemplated hereby are within District's power. No provisions exist in any document or instrument to which District is a party or by which District is bound which would be violated by the execution of this Agreement or the consummation of the transactions contemplated hereby. This Agreement will, upon execution, constitute the valid, legal, and binding obligation of District, enforceable against District in accordance with its terms, except as such may be limited by bankruptcy and other laws of general applicability affecting sellers' and creditors' rights and general equitable principles.

6. <u>Representations and Warranties of Company</u>. As of the date hereof Company represents and warrants to District the following:

6.1 <u>Capacity</u>. Company is a corporation duly organized, validly existing, and in good standing under the laws of the State of Nevada with all requisite power and authority, and, within thirty (30) days of the date hereof, will submit a complete application and do all things necessary to obtain qualification to carry on its business in the State of California with all requisite power and authority.

6.2 <u>Authorization: Contract Binding</u>. The execution, delivery, and performance by Company of this Agreement other agreements and transactions contemplated hereby are within Company's power. No provisions exist in any document or instrument to which Company is a party

RVBUS\DMM\44723

1

۰.

or by which Company is bound which would be violated by the execution of this Agreement or the consummation of the transactions contemplated hereby. This Agreement will, upon execution, constitute the valid, legal, and binding obligation of Company, enforceable against Company in accordance with its terms, except as such may be limited by bankruptcy and other laws of general applicability affecting sellers' and creditors' rights and general equitable principles.

6.3 <u>Licenses</u>. Company (including its agents and subcontractors) has all engineering and other professional licenses and permits required or necessary to develop the Project, including, without limitation, to proceed in accordance with the instructions and requirements of the Preliminary Permit.

6.4 <u>Litigation or Proceedings</u>. There are no such claims, actions, proceedings, or investigations of which Company has received notice pending or threatened challenging the validity or propriety of the transactions contemplated by this Agreement. Company is not now, and has not been, a party to any injunction, order, or decree restricting the method of the conduct of its business or the marketing of any of its services, nor has any governmental agency investigated or requested (other than on a routine basis) information with respect to such methods of business or marketing of services; Company has not received any claim that Company currently violates any federal, state, or local law, ordinance, rule or regulation, which could have a material adverse effect on the Project, and no such claim is or has been threatened; and there have been no developments materially adverse to Company with respect to any pending or threatened claim, action or proceeding of an administrative or judicial nature.

6.5 <u>Payments</u>. Neither Company nor any affiliate or representative thereof has, directly or indirectly, paid, delivered or agreed to pay or deliver any fee, commission, or other sum of money or item of property, however characterized, to any person, government official or other party with respect to the Project that was or is illegal under any federal, state or local law.

6.6 <u>Absence of Liabilities</u>. As of the date hereof, the Company has no liabilities.

6.7 <u>Sufficient Resources</u>. Company has sufficient resources, including, without limitation, personnel, working capital, and adequate funding sources to do all things reasonably necessary to obtain the FERC License. Company will use its best efforts to obtain additional equity and financing necessary to construct the Project. In the event Company in its sole discretion determines that it is unable to obtain equity and or financing necessary to construct the Project, it shall inform District of such determination and discuss with District the reasons for such determination. Following such discussions, Company, in its sole discretion, may cease efforts to further develop the Project. In the event of such cessation, and whether or not the FERC has granted the License, Company shall make the transfers to District contemplated under Section 12.2 of this Agreement.

RVBUS\DMM\44723

-8-

τ.

•____

6.8 <u>Expertise</u>. Company has the expertise and will exercise its best and reasonable judgment therewith to continue with the FERC License application; to construct the Project, and to operate the Project

6.9 <u>No Misleading Statements</u>. No representation or warranty by Company contained in this Agreement, the documents to be delivered at the Effective Time by or on behalf of Company to District or any of its representatives in connection with the transactions contemplated hereby, and no written statement made or delivered by Company in connection with this Agreement or the transactions contemplated hereby, contains or will contain any untrue statement of a material fact, or, to the best of their knowledge after due inquiry, omits or will omit to state any material fact necessary, in light of the circumstances under which it was or will be made, in order to make the statements herein or therein not misleading. Copies of all documents described herein shall be true, correct and complete, and all descriptions of such documents shall be true and complete.

7. <u>Covenants of District</u>. District covenants and agrees as follows:

7.1 <u>Best Efforts</u>. District shall use its best efforts to proceed toward the Effectiveness and to cause the conditions to Effectiveness to be met as soon as practicable and consistent with other terms contained herein. District shall notify Company as soon as practicable of any event or matter which comes to District's attention which may reasonably be expected to prevent the conditions to District's obligations being met.

7.2 <u>Consents</u>. Subject to Sections 1.4 and 2.4 hereof, District will use its reasonable best efforts to obtain all permits, approvals, authorizations, and consents of all third parties, necessary in the reasonable opinion of Company, desirable for the purpose of (i) consummating the transactions contemplated hereby or (ii) enabling Company to proceed with development of the Project.

7.3 Acquisition of Land Rights. District will assist the Company to the maximum extent possible with the acquisition of land and rights of way as necessary to allow construction and operation of the Project; however, Company shall be responsible for payment of compensation, if any, for such acquisition and of District's expenses, including, without limitation, reasonable attorneys' fees and costs, provided such compensation, expenses and costs were approved in advance by Company in writing.

7.4 <u>Notice: Efforts to Remedy</u>. District promptly shall give written notice to Company upon becoming aware of the impending occurrence of any event which would cause or constitute a breach of any of the representations, warranties, or covenants of District contained or referred to in this Agreement and shall use its reasonable best efforts to prevent or promptly remedy the same:

RVBUS\DMM\44723

2

1

7.5 <u>Water Management Services</u>. Upon the completion of the Project to its operational stage, District shall provide all water management at Lake Elsinore necessary for operation of the Project, including, without limitation, maintenance of the water level in Lake Elsinore.

7.6 <u>Future Project Entitlements</u>. Subject to Sections 1.4 and 2.4 hereof, District will act as lead agency for all licensing and permitting requirements including environmental, FERC, and other regulatory requirements and submittals.

8. <u>Covenants of Company</u>. Company covenants and agrees as follows:

8.1 <u>Best Efforts</u>. Company shall use its best efforts to proceed toward the Effectiveness and to cause the conditions to Effectiveness to be met as soon as practicable and consistent with other terms contained herein. Company shall notify District as soon as practicable of any event or matter which comes to Company's attention which may reasonably be expected to prevent the conditions to Company's obligations being met.

8.2 <u>Expenditure Records</u>. Company shall keep adequate books and records maintained in accordance with generally accepted accounting principles for all expenditures incurred in connection with the Project for the purpose of, among others, determining net profit under Section 3.1(b) hereof.

8.3 <u>Consents</u>. Company will use its reasonable best efforts to obtain all permits, approvals, authorizations, and consents of all third parties, necessary in the reasonable opinion of District, desirable for the purpose of (i) consummating the transactions contemplated hereby or (ii) enabling Company to proceed with the Project.

8.4 <u>Notice: Efforts to Remedy</u>. Company promptly shall give written notice to District upon becoming aware of the impending occurrence of any event which would cause or constitute a breach of any of the representations, warranties, or covenants of Company contained or referred to in this Agreement and shall use its reasonable best efforts to prevent or promptly remedy the same.

8.5 <u>Project Entitlements</u>. Company promptly and timely shall prepare and submit the FERC License application, applications for Related Entitlements, all other associated documents, studies, and data necessary to complete the application and all related services.

8.6 <u>Progress Reports</u>. Company shall maintain progress reports on the Project.

8.7 <u>Public Relations</u>. Company promptly and timely shall respond to all matters relating to public and community relations for the Project.

RVBUS\DMM\44723

-10-

1.

8.8 <u>Preliminary Permit</u>. Company will comply with all terms and conditions of the Preliminary Permit.

8.9 <u>Notification</u>. In the event Company fails to meet any FERC or any other regulatory filing deadlines during the FERC License application process, Company will timely notify District and will undertake all actions necessary to cure such failure.

8.10 Insurance. At the Effective Time, Company shall provide District with satisfactory evidence of general liability and personal property insurance, normally carried by similar businesses engaged in the transactions contemplated hereunder, sufficient to protect all personal property owned or controlled by District from theft, fire, or other loss or damage while upon such property. To the extent allowed or allowable, Company hereby releases District and District's Board of Directors, affiliates, agents, and employees from liability or responsibility for any loss or damage resulting from any cause or hazard for which insurance is required to be carried by Company pursuant to this Section 8.10, including any loss or damage resulting from any loss of the use of any property. This release shall apply between the Parties, and it also shall apply to any claims under or through either Party as a result of any asserted right or subrogation.

9. Indemnification.

9.1 Indemnification by District. From and after the Effective Time and continuing only until such time when the FERC License is issued, District shall indemnify and hold harmless Company and its respective officers, directors, employees, and agents (collectively, "Company Indemnified Parties") from and against any and all liabilities, losses, damages, demands, claims, suits, actions, judgments, causes of action, assessments, costs and expenses, including, without limitation, interest, penalties, attorneys' fees, any and all expenses incurred in investigating, preparing, and defending against any litigation, commenced or threatened, or any claim whatsoever, and any and all amounts paid in settlement of any claim or litigation (collectively, "Damages"), asserted against, resulting to, imposed upon, or incurred or suffered by any of them, directly or indirectly, as a result or arising from the following:

(i) any inaccuracy in or breach or nonfulfillment of any of the representations, warranties, covenants, or agreements made by District in this Agreement or the other agreements contemplated hereby;

(ii) any liability of District arising prior to the Effectiveness which is imposed on Company, except to the extent such liability has been expressly assumed by Company pursuant to this Agreement; and

RVBUS\DMM\44723

-11-

11. P.

(iii) any misrepresentation in or any omission from any certificate or other document (collectively, the "Additional Documents") furnished or to be furnished by or on behalf of District under this Agreement.

To be entitled to such indemnification, Company Indemnified Party shall give District prompt written notice of any breach or of the assertion by a third party of any claim with respect to which Company Indemnified Party may bring a claim for indemnification hereunder, and in all events must have supplied such notice to District within the period for the defense of such claims by District. District shall have the right, at its own expense, to defend and litigate any such third party claim, and such Company Indemnified Party shall cooperate to the maximum extent with District to permit District to do so. Should such Company Indemnified Party settle or compromise any claim or matter for which an indemnity would be payable by District hereunder without the prior written consent of District, District shall be relieved of any liability hereunder to Company Indemnified Party with respect to such claim or matter.

9.2 <u>Indemnity by Company</u>. From and after the Effective Time, Company shall indemnify, defend and hold harmless District and its Board of Directors, affiliates, agents, and employees (collectively, the "District Indemnified Parties") from and against any and all Damages asserted against, resulting to, imposed upon, or incurred or suffered by any of them, directly or indirectly, as a result or arising out from the following:

(i) any inaccuracy in or breach or nonfulfillment of any of the representations, warranties, covenants or agreements made by Company in this Agreement or the other agreements contemplated hereby;

(ii) any liability of Company arising prior to the Effectiveness which is imposed on District, except to the extent such liability has been expressly assumed by District pursuant to this Agreement; and

(iii) any misrepresentation in the Additional Documents furnished or to be furnished by or on behalf of Company under this Agreement.

To be entitled to such indemnification, a District Indemnified Party shall give Company prompt written notice of any breach or the assertion by a third party of any claim with respect to which a District Indemnified Party may bring a claim for indemnification hereunder, and in all events must have supplied such notice to Company within the applicable period for defense of such claims by Company. At the request of Company, District Indemnified Party shall contest in good faith by appropriate proceedings any claim or matter for which an indemnity may be payable by Company hereunder. In the alternative, Company shall also have the right, at its own expense, and at its option, to contest any such third party claim, and such District Indemnified Party shall cooperate to the maximum extent with Company to permit Company to do so. Should such District Indemnified Party

RVBUS\DMM\44723

-12-

settle or compromise any claim or matter for which an indemnity may be payable by Company hereunder without the prior written consent of Company, Company shall be relieved of any liability hereunder with respect to such claim or matter.

10. <u>Conditions Precedent to Obligations of District</u>. The obligations of District hereunder are subject to the satisfaction, on or prior to the Effective Time, of the following conditions unless waived in writing by District:

10.1 <u>Representations/Warranties</u>. The representations and warranties of Company contained in this Agreement shall be true and correct as of the Effective Time; and the covenants and conditions of this Agreement to be complied with or performed by Company at or before the Effective Time pursuant to the terms hereof shall have been duly complied with and performed.

10.2 <u>Action or Proceeding</u>. No action, proceeding, investigation or administrative hearing before a court or any other governmental agency or body shall have been instituted or threatened against Company which seeks injunctive relief in anticipation of the transactions contemplated hereunder and may reasonably be expected to prohibit same.

10.3 <u>Consents: Licenses</u>. All notices to, and consents, authorizations, approvals and waivers from, third parties required for Company to consummate the transactions contemplated hereby shall have been made and obtained, except that qualification to conduct business in the State of California shall have been applied for and there shall be no impediment to obtain the same.

10.4 <u>Proceedings and Documents Satisfactory</u>. District shall have received such certificates, opinions and other documents as it or its counsel may reasonably require in order to consummate the transactions contemplated hereby, all of which shall be in form and substance reasonably satisfactory to it and its counsel. All proceedings in connection herewith and all certificates and documents delivered to District pursuant to this Agreement shall be reasonably satisfactory in form and substance to District and its counsel acting reasonably and in good faith.

10.5 <u>Delivery of Certain Documents</u>. At the Effective Time, District shall have delivered to Company all documents, agreements and instruments contemplated by Agreement.

10.6 <u>Adverse Changes</u>. There shall not have occurred after the date hereof any change in or effect on Company that is, or with reasonable certainty might be, materially adverse to its business, prospects, operations, properties, assets, liabilities or condition (financial or otherwise).

10.7 <u>Letter Agreement Among District and the Cities of Anaheim, Azusa, Banning,</u> <u>Colton and Riverside, California ("Letter Agreement With Cities"</u>). District represents and warrants that it has obtained from each of the Cities an effective waiver of the provisions of Section VII of the Letter Agreement With Cities which waiver shall be acceptable to Company in form and content.

RVBUS\DMM\44723

-13-

5

1

Company hereby undertakes to honor District's obligations, if any, under Section V of the Letter Agreement With Cities.

11. <u>Conditions Precedent to Obligations of Company</u>. The obligations of Company hereunder are subject to the satisfaction, on or prior to the Effective Time, of the following conditions unless waived in writing by Company:

11.1 <u>Representations/Warranties</u>. The representations and warranties of District contained in this Agreement shall be true and correct as of the Effective Time; and the covenants and conditions of this Agreement to be complied with or performed by District on or before the Effectiveness pursuant to the terms hereof shall have been duly complied with and performed.

11.2 <u>Action or Proceeding</u>. No action, proceeding, investigation or administrative hearing before a court or any other governmental agency or body shall have been instituted or threatened against District which seeks injunctive relief in anticipation of the transactions contemplated hereunder and may reasonably be expected to prohibit same.

11.3 <u>Consents: Licenses</u>. All notices to, and consents, authorizations, approvals and waivers from, third parties required for District to consummate the transactions contemplated hereby shall have been made and obtained.

11.4 <u>Proceedings and Documents Satisfactory</u>. Company shall have received such certificates, opinions and other documents as it or its counsel may reasonably require in order to consummate the transactions contemplated hereby, all of which shall be in form and substance reasonably satisfactory to it and its counsel. All proceedings in connection herewith and all certificates and documents delivered to Company pursuant to this Agreement shall be reasonably satisfactory in form and substance to Company and its counsel acting reasonably and in good faith.

11.5 <u>Delivery of Certain Documents</u>. At the Effective Time, Company shall have delivered to District all documents, agreements and instruments contemplated by this Agreement.

11.6 <u>Adverse Changes.</u> There shall not have occurred after the date hereof, any change in or effect on District that is, or with reasonable certainty might be, materially adverse to its business, prospects, operations, properties, assets, liabilities or condition (financial or otherwise).

12. District's Condition Subsequent.

12.1 <u>Condition Subsequent</u>. The Parties expressly understand and agree that District's obligations under this Agreement are subject to a condition subsequent that the FERC License will be issued either in the name of "District" or in the name of "District and Company" as Company shall determine in its sole discretion ("District's Condition Subsequent"). District's

RVBUS\DMM/44723

-14-

đ.,

Condition Subsequent is for the benefit of only District and may not be waived by or on behalf of District.

12.2 Failure of District's Condition Subsequent. If District's Condition Subsequent is not satisfied, which non-satisfaction shall arise only upon the denial of the FERC License after the exhaustion of FERC reconsideration and all appellate review, then Company promptly shall take all actions required and necessary to transfer any and all of Company's legal and equitable title and interest in and to the Project, including, without limitation, the Preliminary Permit, the FERC License application, the FERC License (if granted), Related Entitlements, and real property interests, to District, all at no expense or cost to District, free and clear of all liens and encumbrances except such liens and encumbrances as were in place prior to acquisition by District.

12.3 <u>Reimbursement of Company</u>. In the event Company transfers interests to District under the provisions of Section 12.2, and solely in the event District or its agent, contractor, or transferee subsequently develops the Project, upon the successful closing of construction financing and/or equity contribution required to construct and operate the Project and solely contingent upon such successful closing, District will pay, within thirty (30) days thereafter, Company, such amounts as company expended to the date of Company's cessation of efforts to develop the Project, together with interest thereon at the rate of six percent (6%). As necessary for such verification, Company agrees to provide District reasonable access to Company's books and records maintained in accordance with generally accepted accounting principles as consistently applied by Company.

13. Miscellaneous.

13.1 <u>Schedules: Certificates</u>. Each schedule and certificate, if any, to this Agreement shall be considered a part hereof as if set forth herein in full.

13.2 <u>Additional Assurances</u>. The provisions of this Agreement shall be self-operative and shall not require further agreement by the parties except as may be herein specifically provided to the contrary; provided, however) at the request of either party, the other party shall execute such additional instruments and take such additional acts as are reasonably necessary to effectuate this Agreement.

13.3 <u>Consents. Approvals: Discretion</u>. Whenever this Agreement requires any consent or approval to be given by either party or either party must or may exercise discretion, the parties agree that such consent or approval shall not be unreasonably withheld or delayed and such discretion shall be reasonably exercised.

13.4 <u>Choice of Law.</u> THE PARTIES AGREE THAT THIS AGREEMENT SHALL BE GOVERNED BY AND CONSTRUED IN ACCORDANCE WITH THE LAWS OF THE STATE OF CALIFORNIA.

RVBUS\DMM\44723

-15-

÷.,

4

13.5 <u>Benefit: Assignment</u>. Subject to specific provisions herein concerning transfer and assignment of rights, this Agreement shall inure to the benefit of and be binding upon the parties hereto and their respective legal representatives, successors and assigns; provided, however, that no party may assign this Agreement without the prior written consent of the other party.

13.6 <u>Brokerage</u>. Company on one hand and District on the other hand agree to indemnify the other parties from and against all loss, cost, damage or expense arising out of claims for fees or commissions of brokers employed or alleged to have been employed by such indemnifying party.

13.7 <u>Cost of Transaction</u>. Except as otherwise provided in this Agreement, whether or not the transactions contemplated hereby shall be consummated, the parties agree as follows: (i) Company will pay the fees, expenses, and disbursements of Company and its agents, representatives, accountants, and counsel incurred in connection with the subject matter hereof and any amendments hereto; and (ii) District shall pay the fees, expenses and disbursements of District and its agents, representatives, accountants and counsel incurred in connection with the subject matter hereof and any amendments hereto. Company shall pay any transfer taxes and recording fees resulting from the consummation of the transactions contemplated hereby.

Confidentiality. It is understood by the parties that all non-public information 13.8 exchanged between the Parties are of a confidential and proprietary nature. The Parties agree that they will and will use their best efforts to maintain the confidentiality of all such information in connection with the negotiation of this Agreement or in compliance with the terms, conditions and covenants hereof and only to disclose such information to such duly authorized persons as are necessary to effect the transaction contemplated hereby. The Parties further agree that if the transactions contemplated hereby are not consummated, they will return all such information and all copies thereof to the other, and will not use any such non-public information in any way to compete with the other in a manner that would be detrimental to the businesses, financial affairs, or reputations of the other. The Parties recognize that any breach of this Section 13.9 would result in irreparable harm to the other and that the other Party shall be entitled to an injunction to prohibit any such breach, in addition to all of their other legal and equitable remedies. Nothing in this Section 13.9 shall prohibit the use of such confidential information for such governmental filings as are required by law or governmental regulations or the disclosure of such confidential information if such disclosure is compelled by judicial or administrative process or, in the opinion of counsel acting reasonably, other requirements of law.

13.9 <u>Waiver</u>. The waiver by either Party of a breach or violation of any term or provision of this Agreement shall not operate as, or be construed to be, a waiver of any subsequent breach of the same provision by any Party or of the breach of any other term or provision of this Agreement. The delay or a failure of a Party to transmit any written notice hereunder shall not

RVBUS\DMM\44723

-16-

District:

а,

.7

1

constitute a waiver by such Party of any default hereunder or of any other or further default under this Agreement except as may expressly be provided for by the terms of this Agreement.

13.10 Interpretation. Each Party has agreed to the use of the particular language of the provisions of this Agreement including all attached documents, if any, and any questions of doubtful interpretation shall not be resolved by any rule or interpretation against the draftsman but rather in accordance with the fair meaning thereof, having due regard to the benefits and rights intended to be conferred upon the parties hereto and the limitations and restrictions upon such rights and benefits intended to be provided.

13.11 <u>Notice</u>. Any notice, demand or communication required, permitted, or desired to be given hereunder shall be in writing and shall be deemed effectively given when personally delivered or mailed by prepaid certified mail, return receipt requested addressed as follows:

Company:

Elsinore Valley Municipal Water District	The Hydro Company, Incorporated
31315 Chaney Street	1222 Magnolia Avenue
Post Office Box 3000	Suite 105-344
Lake Elsinore, California 92531-3000	Corona, California 91719
(909) 674-3146	(909) 737-7008
Attn: General Manager	Attn: H. L. Mitchell, President

or to such other address, and to the attention of such other person or representative as any party may designate from time to time.

13.12 <u>Severability</u>. In the event any provision of this Agreement is held to be invalid, illegal or unenforceable for any reason and in any respect, such invalidity, illegality, or unenforceability shall in no event affect, prejudice or disturb the validity of the remainder of this Agreement, which shall be in full force and effect, enforceable in accordance with its terms, including, without limitation, those terms which contemplate or require the further agreements of the parties. Furthermore, in lieu of such illegal, invalid or unenforceable provision, there shall be added automatically as a part of this Agreement provision as similar in terms to such illegal, invalid or unenforceable provision as may be possible and still be legal, valid or enforceable

13.13 <u>Gender and Number</u>. Whenever the context of this Agreement requires, the gender of all words herein shall include the masculine, feminine and neuter, and the number of all words herein shall include the singular and plural.

13.14 <u>Divisions and Headings</u>. The divisions of this Agreement into sections and subsections and the use of captions and headings in connection therewith are solely for convenience and shall have no legal effect in construing the provisions of this Agreement.

RVBUS\DMM\44723

-17-

۰.

13.15 <u>Survival</u>. All statements made by the parties hereto herein or in the Schedules or in any other financial statement, document, instrument, certificate, exhibit or list delivered to each other hereunder by or on behalf of parties hereto shall be deemed representations and warranties of the parties hereto regardless of any investigation made by or on behalf of the Parties. Furthermore, the representations, warranties, covenants, and agreements made by the parties herein shall survive the Effective Time.

13.16 Entire Agreement: Amendment. This Agreement supersedes all prior contracts, understandings and agreements, whether written or oral, and constitutes the entire agreement of the parties respecting the within subject matter and no party shall be entitled to benefits other than those specified herein. As between or among the parties, no oral statements or prior written material not specifically included herein shall be of any force and effect; the parties specifically acknowledge that in entering into and executing this Agreement, the parties rely solely upon the representations and agreements contained in this Agreement and no others. No terms, conditions, warranties, or representations, other than those contained herein and no amendments or modifications hereto, shall be binding unless made in writing and signed by the party to be charged.

13.17 <u>Counterparts</u>. This Agreement may be executed in multiple originals or counterparts, each and all of which shall be deemed an original and all of which together shall constitute but one and the same instrument.

13.18 Force Majeure. If by reason of acts of God, earthquakes, droughts, floods, storms, explosion, fires, labor troubles, strikes, insurrection, riots, acts of the public enemy, or federal, state, or local law, order, rule, or regulation, either Party is prevented from complying with any condition of this Agreement, or from complying with any express or implied covenant in the Agreement, then while so prevented the condition shall be suspended and the Party shall be relieved of the obligation of complying with such covenant and shall not be liable for damages for failure to comply with it. Any obligation of either Party shall be extended for as long as it is so prevented from complying with any condition or covenant in the Agreement.

RVBUS\DMM\44723

-18-

IN WITNESS WHEREOF, District and Company have duly executed this Agreement on the day and year first above written.

District:

ŧ

Company:

ELSINORE VALLEY MUNICIPAL WATER DISTRICT, a Municipal Water District,

By:

Ben Wicke President of the Board of Directors

APPROVED AS TO FORM:

By:

John E. Brown Counsel, Elsinore Valley Municipal Water District

THE HYDRO COMPANY, INCORPORATED, a Nevada corporation,

Athel By:

H. L. Mitchell President

RVBUS\DMM\44723

-19-

EXHIBIT 2

Water Supply and Management Term Sheet

The following are the proposed material terms of a proposed Water Supply Agreement to be negotiated between the Hydro Company, Incorporated, doing business in California as The Nevada Hydro Company, Inc. ("Hydro") and Elsinore Valley Municipal Water District ("District"). This term sheet is non-binding and intended to memorialize the elements of a proposed agreement and does not restrict the District's discretion to consider any and all mitigation measures, including a reasonable range of project alternatives or mitigation measures that CEQA would otherwise require to be considered.

- Pronosed Project. A proposed Water Supply and Storage Agreement which would allow Hydro to purchase, import, and store 15,000 AF of water in Lake Elsinore as follows: (1) 9,000 AF would be permanently stored and maintained in Lake Elsinore ("Stored Water"); and (2) 6,000 AF would be stored and available for use in connection with the operation of the LEAPS Project. Hydro would purchase and import future amounts of water from District as necessary to maintain this 15,000 AF pool of imported water in Lake Elsinore.¹
 - a. Imported Water. Subject to availability, District will procure water from Western Municipal Water District ("Western") and/or Eastern Municipal Water District ("Eastern") through its ongoing purchase orders with The Metropolitan Water District of Southern California ("Metropolitan") in sufficient amounts, including actual conveyance losses, to establish and maintain a 15,000 AF pool of water in Lake Elsinore for use in connection with the operation of the LEAPS Project ("Hydro Water"). Hydro will be responsible for all costs associated with securing and delivering the Hydro Water to Lake Elsinore, as set forth in Paragraph 1(d) below ("Actual Costs"). Such deliveries shall not adversely impact water supplies or water quality in Canyon Lake. The parties will, prior to the execution of a definitive settlement agreement and after joint examination of conveyance options, agree upon the methodologies to be used to calculate the

¹ Hydro will be responsible for satisfying and obtaining all necessary regulatory approvals that may be associated with the delivery of water from the State Water Project turnout on the San Jacinto River ("Turnout") to Lake Elsinore. District will fully and promptly cooperate with Hydro's efforts on these issues, subject to reimbursement to District for its costs.

quantities of conveyance losses associated with the delivery of the water from the Turnout to Lake Elsinore. Hydro will pay in advance to District 100% of the estimated costs for the "Initial Fill", provided that, if the Initial Fill occurs over several years, the payments may be made over the same time period as long as payment for water occurs before that water is ordered from Metropolitan and provided further that under no circumstances will any payment be made prior to Hydro giving "notice to proceed" which shall be understood as occurring after the latest of: (i) the issuance of a license for the LEAPS Project by FERC, (ii) the approval of construction financing for the LEAPS Project, and (iii) approval by FERC of a cost-based formula rate for the recovery of the LEAPS Project costs.

- b. Maintenance Water. Subject to the availability of water from Western and/or Eastern, District will procure water through its ongoing purchase orders with Western, Eastern or Metropolitan in sufficient amounts for Hydro to maintain the 15,000 AF pool of Hydro Water in Lake Elsinore ("Maintenance Water"), on the same terms and conditions as for the Initial Fill, except that Hydro will pay District 50% of the estimated costs for Maintenance Water when ordered and the other 50% within 30 days of the receipt of an invoice after water has been delivered to Lake Elsinore.
- c. <u>Evaporative Loss</u>. Hydro shall be responsible for all evaporative loss associated with the Hydro Water. The evaporative loss shall be determined based on the incremental change in surface area of Lake Elsinore associated with Hydro Water and the given Lake level at the time.
- d. <u>Actual Costs.</u> The term "Actual Costs" in paragraphs 1(a) and 1(b) above shall include: (i) EVMWD's actual direct cost of the water delivered to Lake Elsinore charged to the District by Western or others (which may include water and energy costs associated with conveyance), plus (ii) an administrative fee of ten percent (10%) of the total purchase price. Actual Costs may also include any and all other costs which may be incurred by the District associated with such water deliveries as agreed to by the parties subject to good faith negotiations.

Page 2 of 4

- 2. <u>Alternative Water Supplies</u>. Hydro will have the right, in its reasonable discretion, to make alternative arrangements for the acquisition of water supplies for the LEAPS Project, whether for the Initial Fill or the Maintenance Water. Any such efforts shall be fully coordinated with District. District will fully and promptly cooperate in such efforts as needed, subject to reimbursement of its Actual Costs by Hydro. All such sources shall be of such quality as to satisfy the requirements of the Regional Water Quality Control Board for introduction into Lake Elsinore.
- 3. <u>Term of Agreement.</u> The term of the proposed Water Supply and Storage Agreement is to be equal to the term of the FERC license issued to Hydro for the LEAPS Project and would automatically renew upon issuance of a renewal license by FERC. During the term of this agreement, the parties agree that Hydro shall have exclusive rights to generate hydropower at Lake Elsinore.
- 4. Price of Water. Hydro shall pay District the Actual Cost of water purchased by District for Hydro, provided: (i) in the event that District has any unallocated, available Tier 1 water in a given year, such water shall be made available to Hydro and Hydro shall pay the rate applicable to such water at the time of delivery of such water to Lake Elsinore for the benefit of Hydro, (ii) in the event that Article 21 water is available at any time from Metropolitan in a given year, District shall purchase and Hydro shall pay the rate applicable to Article 21 supplies at the time of delivery of such water to Lake Elsinore for the benefit of Hydro, and (iii) in the event that District is able to identify water at a lesser cost than Metropolitan's Tier 2 untreated rate, District shall purchase such water and the parties will split the price difference between that water and the then-current Metropolitan Tier 2 untreated water rate equally. The District and its local needs shall have and retain first priority of use to Tier 1 water supplies notwithstanding that Tier 1 supplies may have been provided to Hydro in prior years.
- <u>Accounting</u>. District will maintain and provide Hydro with an annual accounting of all imports and losses associated with the Hydro Water.

Page 3 of 4

- 6. Operation and Management of Lake Elsinore. The parties agree that neither Hydro Water nor Maintenance Water shall be introduced into Lake Elsinore at times when such supplies will actually or threaten to result in lake elevation exceeding 1247'. The parties agree to cooperate in addressing this and related issues when and if they arise. The District or City will not interfere with the operation or maintenance of the LEAPS Project, as that project may be approved by FERC, provided the LEAPS Project does not result in a permanent diversion or increased evaporation of water already in Lake Elsinore; interfere with the recreational use of Lake Elsinore; adversely impact fish and wildlife enhancement in and around Lake Elsinore; or in any way frustrate the ability of the District or City to accomplish the objectives and purpose of the Lake Elsinore Management Agreement.
- 7. Inclusion of Standard FERC Terms and Conditions in Definitive Agreement. The parties agree and understand that FERC requires licensees to include certain standard terms and conditions in agreements associated with licensed project works, such as Lake Elsinore. Such terms and conditions are likely to include, but are not limited to, a *Linweave* clause granting to Hydro the right to perform, or to obtain the District's performance of, any and all acts required by a FERC order without the prior approval of the District. Hydro agrees that, if the District incurs costs as a result of its compliance with such standard FERC provisions, then Hydro will compensate the District for its Actual Costs of such compliance.
- 8. <u>Indemnity.</u> Hydro or its assigns shall defend, indemnify and hold EVMWD and its authorized agents harmless from and against any and all loss, damage, liability or expense (including costs and attorneys' fees) which EVMWD may incur as a result of the water delivered for, and Hydro's storage and use of the water in Lake Elsinore for the LEAPS Project.

1526052.1

Page 4 of 4

EXHIBIT 3

[EVMWD info]

[Date]

VIA ELECTRONIC FILING

Kimberly D. Bose, Secretary Federal Energy Regulatory Commission 888 First Street, N.E. Washington, DC 20426

RE: Notice of Withdrawal of Comments Filed by Elsinore Valley Municipal Water District in Project No. 14227 Proceeding

Dear Secretary Bose:

On January 30, 2012, May 31, 2012, and May 6, 2014, Elsinore Valley Municipal Water District ("EVMWD") filed with the Federal Energy Regulatory Commission ("Commission") comments with respect to the Nevada Hydro Company Inc.'s ("NHC") development of the Lake Elsinore Advanced Pumped Storage ("LEAPS") Project No. 14227. On [date] NHC and EVMWD entered into an agreement resolving all outstanding disputes associated with their prior attempt to jointly develop the site, which resolution included execution of an Agreement in Principle for a Water Supply and Management Agreement that will allow NHC and EVMWD to work together to plan, prepare and execute a final Water Supply Management Agreement that would govern NHC's use of Lake Elsinore as a lower reservoir for its proposed LEAPS Project. In light of these agreements, and pursuant to Rule 216 of the Commission's Rules of Practice and Procedure, 18 C.F.R. § 385.216, EVMWD hereby gives notice of its withdrawal of its January 30, 2012, May 31, 2012, and May 6, 2014 comments filed in the proceeding for Project No. 14227.

Respectfully submitted,

[EVMWD signatory]

AmericasActive:12266573.1

EXHIBIT 4

LAW OFFICES OF BEST BEST & KRIEGER LLP 665 WEST BROADWAY, 15TH FLOOR SAN DIEGO, CALIFORNIA 92101 0

1 2 3 4 5	JAMES B. GILPIN, Bar No. 151466 james.gilpin@bbklaw.com CHARITY SCHILLER, Bar No. 234291 charity.schiller@bbklaw.com WHITNEY R. BLACKHURST, Bar No. 295239 whitney.blackhurst@bbklaw.com BEST BEST & KRIEGER LLP 655 West Broadway, 15th Floor San Diego, California 92101	9	
6	Telephone: (619) 525-1300 Facsimile: (619) 233-6118		
7 8	Attorneys for Defendant and Cross-Complainan ELSINORE VALLEY MUNICIPAL WATER DISTRICT	EXEMPT FROM FILING FEES, PURSUANT TO GOVERNMENT CODE SECTION 6103	
9			
10	SUPERIOR COURT OF THE STATE OF CALIFORNIA		
11	COUNTY OF SAN DIEGO,	NORTH COUNTY DIVISION	
12			
13	THE HYDRO COMPANY,	Case No. 37-2012-00057077-CU-BC-NC Judge: Hon. Timothy Casserly	
14	INCORPORATED, doing business in California as THE NEVADA HYDRO	Judge: Hon. Timothy Casserly Dept.: N-31	
15	COMPANY, INC.,	[IMAGED FILE]	
16	Plaintiff,	CONSENT JUDGMENT	
17	v.	Complaint Filed: September 12, 2012	
18	ELSINORE VALLEY MUNICIPAL		
19	WATER DISTRICT; and DOES 1 TO 25, inclusive,		
20	Defendant.		
21			
22	AND RELATED CROSS-ACTION.		
23			
24			
25			
26			
27			
28			
	CONSENT	T JUDGMENT	
		1	

1

This Consent Judgment is hereby stipulated and agreed to by, between, and among Plaintiff and Cross-Defendant The Hydro Company, Incorporated, doing business in California as The Nevada Hydro Company, Inc. ("Hydro") and Defendant and Cross-Complainant Elsinore Valley Municipal Water District (the "District" or "EVMWD") (each of whom shall be referred to individually as a "Party" or collectively as the "Parties") regarding all claims and actions raised in the above-captioned litigation, THE HYDRO COMPANY, INCORPORATED, doing business in California as THE NEVADA HYDRO COMPANY, INC. v. ELSINORE VALLEY MUNICIPAL WATER DISTRICT, San Diego County Superior Court Case No. 37-2012-00057077-CU-BC-NC (the "Litigation"), as follows:

RECITALS

WHEREAS, EVMWD is a municipal water district organized and operating under the California Municipal Water Act of 1911, California Water Code section 71000, et seq.

WHEREAS, EVMWD is engaged in the business of providing water and water treatment services to rate payers in the Elsinore Valley and is a member agency of Western Municipal Water District ("Western") which, in turn, is a member agency of the Metropolitan Water District of Southern California ("Metropolitan").

WHEREAS, under California Water Code section 71662, EVMWD is authorized to provide, generate, and deliver hydroelectric power, and acquire, construct, operate, and maintain any and all works, facilities, improvements, and property necessary or convenient for such utilization.

WHEREAS, in April, 1995, EVMWD, consistent with California Water Code section
71662, obtained a Preliminary Permit ("Preliminary Permit") from the Federal Energy Regulatory
Commission (the "FERC") for the development of the Lake Elsinore Advanced Pumped Storage
(LEAPS) Project (Project No. 11504). Project No. 11504 proposed the development of a 250megawatt hydroelectric facility and related transmission lines.

WHEREAS, Hydro is an engineering and energy consulting firm, with specialized knowledge in the development of hydroelectric facilities and related transmission lines.

WHEREAS, on or about May 15, 1997, EVMWD entered into a written contract with
Hydro for the development of the LEAPS Project, ("the Development Agreement") (Project No.
11504). A copy of the Development Agreement is attached hereto and incorporated by reference
as Exhibit 1.

28

//

23

- 1 -

Consent Judgment

NL.

1

2

3

4

5

6

7

8

9

10

11

12

13

14

15

16

17

WHEREAS, pursuant to the terms of the Development Agreement, EVMWD and Hydro agreed, in part, to proceed jointly with the FERC licensing application process, acquire FERC licensure, and construct and operate the LEAPS Project.

WHEREAS, under the terms of the Development Agreement, the District agreed, in part, 4 that upon completion of the Project to its operational stage, the District would provide all water management services at Lake Elsinore necessary for operation of the Project ("Water 5 Management Services"), including, without limitation, maintenance of the water level in Lake 6 7 Elsinore.

WHEREAS, on or about February 2, 2004, the District and Hydro filed a new joint application with the FERC for the development of revised Lake Elsinore Advanced Pumped Storage Project (Project No. 11858). The 1997 Development Agreement was included as an attachment to the joint application for Project No. 11858.

WHEREAS disputes subsequently arose between the Parties concerning the development 11 12 of the LEAPS Project (Project No. 11858).

WHEREAS, on or about May 6, 2011, FERC issued a "request for just cause" letter to 13 Hydro and EVMWD, requesting that the Parties provide an explanation as to why the joint 14 application for licensure of the LEAPS Project should not be dismissed. 15

WHEREAS, Hydro and EVMWD responded separately to the request for just cause letter. WHEREAS, on July 12, 2011, FERC dismissed the Parties' application for licensure of the LEAPS Project, citing "the co-applicants' divergent responses to the May 6, 2011 just cause 18 letter".

WHEREAS, on or about July 18, 2011, EVMWD provided Hydro with a written Notice 19 of Termination and Notice of Default purporting to terminate the 1997 Development Agreement, 20 and made demand for the reimbursement of certain fees paid to the State Water Resources 21 Control Board ("State Water Board") in connection with the LEAPS Project. 22

WHEREAS, on or about July 14, 2011, Hydro filed a new application with the FERC, in 23 its name alone, for the development of the Lake Elsinore Advanced Pumped Storage Project (Project No. 14227). Project No. 14227 is essentially the same project as Project No. 11858 and 24 would consist of the following: (1) A new upper reservoir (Decker Canyon) with a 200-foot-high 25 main dam and a gross storage volume of 5,750 acre-feet at a normal reservoir surface elevation of 26 2,792 feet above mean sea level (msl); (2) a single 21-foot-diameter concrete power shaft and 27 power tunnel with two steel lined penstocks; (3) an underground powerhouse with two reversible 28

> -2-Consent Judgment

1

2

3

8

9

10

16

17



pump-turbine units with a total installed capacity of 500 megawatts; (4) an existing lower reservoir (Lake Elsinore) with a gross storage volume of 54,500 acre-feet at a normal reservoir surface elevation of 1,245 feet above msl; and (5) about 32 miles of 500-kV transmission line connecting the project to an existing transmission line owned by Southern California Edison located north of the proposed project and to an existing San Diego Gas & Electric Company transmission line located to the south.

WHEREAS, on or about June 4, 2012, Hydro served a claim with EVMWD under the California Government Claims Act to recover more than \$24 million in "sunk costs" on the LEAPS Project, ('Claim").

WHEREAS, on or about July 13, 2012, EVMWD rejected the Claim.

WHEREAS, on September 12, 2012, Hydro filed the Litigation against the District in San Diego County Superior Court Case No. 37-2012-00057077. The complaint in the Litigation included one cause of action for breach of contract which alleged that the District breached the Development Agreement ("Complaint"). The Complaint alleges that, contrary to the express and implied provisions of the Development Agreement, EVMWD subverted Hydro's efforts to entitle the Project, which caused FERC to dismiss the pending application for licensure, scuttling the Project, and resulting in damage to Hydro in excess of \$24 million.

WHEREAS, on or about October 24, 2012, FERC granted Hydro a preliminary permit to study the feasibility of the Lake Elsinore Advanced Pumped Storage Project ("Project No. 14227").

18 WHEREAS, on or about November I, 2012, EVMWD filed an answer denying the 19 allegations in the Complaint, and filed a cross-complaint ("Cross-Complaint"), alleging that Hydro breached the Development Agreement by failing to prosecute reasonably the FERC 20 License Application; failing to prosecute reasonably the Clean Water Act Section 401 water 21 quality certification for the Project; and by failing to timely pay Project-related permitting fees, 22 including the two separate Section 401 Water Quality Certification application/processing fees 23 assessed by the State Board of Equalization on behalf of the State Water Board in the amounts of 24 \$131,294.68 for fiscal year 2010-2011 and \$113,860.00 plus continually accruing interest and 25 penalties for fiscal year 2011-2012 in fees owing the State Water Board.

26 WHEREAS, on or about December 14, 2012, Hydro filed an answer denying the 27 allegations in the Cross-Complaint.

1

28

//

- 3 -

2

Consent Judgment

1

2

3

4

5

6

7

8

9

10

11

12

13

14

15

16

17

WHEREAS Hydro subsequently amended and supplemented the Complaint to include a claim for reimbursement of certain fees paid to the United States Department of Agriculture, Forestry Service, which were erroneously refunded to EVMWD instead of Hydro.

WHEREAS EVMWD denies the allegations in the amended and supplemented Complaint.

WHEREAS Hydro is now attempting to revive the LEAPS Project, and has filed a new application for FERC licensure under Project number 14227-003, with the support of Grafton Asset Management, Inc., a global energy investment firm.

WHEREAS the Parties attended private mediation conferences with the Hon. J. Richard Haden, Ret., and have since discussed the potential for the global resolution of the Lawsuit.

WHEREAS, throughout the settlement negotiations, the Parties faced difficulty in reaching a compromise that was mutually acceptable. After numerous meetings and circulating draft versions of the documents back and forth, the Parties were able to reach a fair and equitable settlement for both Hydro and the District.

WHEREAS, the Parties desire to resolve the Lawsuit in its entirety, and establish their respective rights and responsibilities relative to the LEAPS Project on a going forward basis, and to that end have entered into an Agreement for Settlement and Release of Claims ("Settlement Agreement") which is attached hereto as Exhibit "A" and incorporated herein by reference.

WHEREAS, one of the provisions of the Settlement Agreement includes entry of a Consent Judgment outlining the obligation of the Parties related to Water Management Services associated with the pending LEAPS Project.

CONSENT JUDGMENT

20 THE PARTIES JOINTLY REQUEST THIS COURT TO ENTER A FINAL
 21 JUDGMENT BASED UPON THE TERMS SET FORTH BELOW IN THE CONSENT
 22 JUDGMENT.

In consideration of the mutual covenants, agreements, representations, and warranties contained in the Settlement Agreement and this Consent Judgment, the Parties hereby stipulate and agree that the Superior Court of California, County of San Diego has subject matter jurisdiction over the matters alleged in this Litigation and personal jurisdiction over the Parties and may enter this Consent Judgment on the terms set forth below:

1. The Development Agreement is terminated, and all rights and obligations thereunder are extinguished, provided however, that consistent with prior obligations set forth in

- 4 -

Consent Judgment

I

2

3

4

5

6

7

8

9

10

11

12

13

14

15

16

17

18

19

27

28

Paragraph 7.5 of the Development Agreement, the District shall agree to continue to provide Water Management Services to the LEAPS Project upon licensing and satisfaction of the terms and conditions set forth in this Consent Judgment.

2. The Water Management Services to be provided by the District shall include facilitating, at Hydro's cost (as described below), the purchase, importation, and storage of fifteen thousand acre feet (15,000 AF) of water to be introduced into Lake Elsinore as follows: (1) 9,000 AF to be permanently stored and maintained in Lake Elsinore; and (2) 6,000 AF to be stored and available for use in connection with the operation of the LEAPS Project. As described herein, Hydro will purchase 15,000 AF of "Initial Fill" water through the District and purchase future water supplies to offset losses necessary to maintain this 15,000 AF pool of imported water in Lake Elsinore. The Parties anticipate that water acquired for the benefit of the LEAPS Project ' will be released from the State Water Project or adjacent turnout on the San Jacinto River ("Turnout") and be conveyed through the San Jacinto River channel via Canyon Lake to Lake Elsinore.

3. Subject to availability, the District will procure water from Western and/or Eastern Municipal Water District ("Eastern") through ongoing purchase orders with Metropolitan in sufficient amounts, including actual conveyance losses, to establish and maintain a 15,000 AF pool of water in Lake Elsinore for use in connection with the operation of the LEAPS Project ("Hydro Water"). Hydro will be responsible for all costs associated with securing and delivering the Hydro Water to Lake Elsinore ("Actual Costs")¹ and an administrative fee of ten percent (10%) of the total purchase price of the water. Such deliveries shall not adversely impact water supplies or water quality in Canyon Lake.

a. Before the Initial Fill water is ordered, the Parties shall establish the methodology to project the anticipated conveyance losses associated with the delivery of Hydro Water from the Turnout to Lake Elsinore which are currently estimated by EVMWD to be 30%. Each Party shall designate a technical representative (who shall be a professional engineer licensed by the State of California experienced in water matters) to address the technical questions relating to conveyance losses and evaporative losses that may arise in connection with the implementation of this Consent Judgment. The two

¹ The term "Actual Costs" shall include EVMWD's actual direct cost of the water delivered to Lake Elsinore charged to the District by Western or others (which may include water and energy costs associated with conveyance). Actual Costs may also include any and all other costs which may be incurred by the District associated with such water deliveries as agreed to by the Parties, subject to good faith negotiations.



I

2

3

4

5

6

7

8

9

10

11

12

13

14

15

16

17

18

19

20

21

22

23

24

25

26

- 5 -Consent Judgment designated representatives shall select a third neutral individual, who shall also be a professional engineer licensed by the State of California experienced in water matters. The two designated Party representatives and the neutral individual shall attempt to reach consensus on questions related to conveyance losses and evaporative losses that may arise in connection with the implementation of this Consent Judgment. In the event that the two designated Party representatives and the neutral individual cannot reach consensus, the decision shall be made by the neutral individual. The Parties may seek to develop alternative conveyance facilities to minimize conveyance losses associated with the delivery of Hydro Water to Lake Elsinore.

b. Hydro will pay in advance to District 100% of the estimated costs for the "Initial Fill", provided that, if the Initial Fill occurs over several years, the payments may be made over the same time period as long as payment for water occurs before that water is ordered from Metropolitan and provided further that under no circumstances will any payment for such water delivery be made to the District prior to Hydro giving "notice to proceed" which shall be understood as occurring after the latest of: (i) the issuance of a license for the LEAPS Project by FERC, (ii) the approval of construction financing for the LEAPS Project, and (iii) approval by FERC of a cost-based formula rate for the recovery of the LEAPS Project costs.

5. Subject to the availability of water from Western and/or Eastern, District will procure water through its ongoing purchase orders with Western, Eastern or Metropolitan in sufficient amounts for Hydro to maintain the 15,000 AF pool of Hydro Water in Lake Elsinore ("Maintenance Water"), on the same terms and conditions as for the Initial Fill, except that Hydro vvill pay District 50% of the estimated costs for Maintenance Water when such water is ordered by the District and the other 50% within 30 days of Hydro's receipt of a District invoice after water has been delivered to Lake Elsinore.

6. Hydro will be responsible for satisfying and obtaining all necessary regulatory
 approvals that may be associated with the delivery of Hydro and Maintenance Water from the
 Turnout to Lake Elsinore. District will fully and promptly cooperate with Hydro's efforts on
 these issues, subject to reimbursement to District for costs incurred to cooperate with Hydro's
 efforts.

7. Following delivery of the Hydro and Maintain Water, the District shall prepare and provide Hydro with an accounting of the actual conveyance losses experienced with each

- 6 -

Consent Judgment

11

1

2

3

4

5

6

7

8

9

10

11

12

13

14

15

16

27

28

delivery.

a. Actual conveyance losses shall be based upon the difference between the amount of imported water released at the Turnout and the amount imported water which reaches Lake Elsinore as measured at the following gauging stations: USGS Sun City Gauge #11070365; USGS Ramona Expressway Gauge #111070210; and/or USGS San Jacinto Gauge #11070500; or based upon such other gauging facilities as the parties may agree to install.

b. In the event Hydro disputes the amount of actual conveyance losses, the parties shall consult and negotiate with each other in good faith and, recognizing their mutual interests, attempt to resolve the dispute. If the parties are unable to resolve the dispute, the Parties shall convene the two designated Party representatives and the neutral individual described in paragraph 3(a) above to resolve the dispute in compliance with the process identified in that paragraph.

8. In order to more accurately measure, account for and deliver the Hydro Water including conveyance losses, the Parties agree that it may be necessary to install flow meters, valves and other measuring devices to increase the accuracy of calculating conveyance losses, particularly in the San Jacinto River. EVMWD anticipates that the following devices/facilities may need to be installed to facilitate measurement and delivery of Hydro Water: (a) One or two 18-inch valves in Railroad Canyon Dam; (b) A flow meter at Railroad Canyon Dam; (c) A diversion/dissipation structure to direct flows around the dam and into the lower San Jacinto River; (d) A flow meter at the Turnout; (e) Two flow meters in the San Jacinto River; and/or (f) A flow meter at a point just upstream of Lake Elsinore. Subject to agreement in the future by Hydro on the need for and types of devices/facilities, Hydro agrees to pay for the entire cost associated with installing such facilities, including all actual costs incurred by the District.

9. Hydro shall be responsible for all evaporative loss associated with the Hydro Water. The evaporative loss shall be determined based on the incremental change in surface area of Lake Elsinore associated with Hydro Water and the given Lake level at the time.

a. The District shall prepare and provide Hydro with an accounting of the evaporative losses associated with the Hydro Water on an annual basis.

b. In the event Hydro disputes the amount of evaporative losses associated with the Hydro Water, the parties shall consult and negotiate with each other in good faith and, recognizing their mutual interests, attempt to resolve the dispute. If the parties are

-7-

Consent Judgment

ATTACHMENT C - PAGE 51

LAW OFFICES OF BEST BEST & KRIEGER LLP 5 WEST BROADWAY, 15TH FLOOR SAN DIEGO, CALIFORNIA 92101 unable to resolve the dispute, the Parties shall convene the two designated Party representatives and the neutral individual described in paragraph 3(a) above to resolve the dispute in compliance with the process identified in that paragraph.

Hydro will have the right, in its reasonable discretion, to make alternative 10. arrangements for the acquisition of water supplies for the LEAPS Project, whether for the Initial 4 Fill or the Maintenance Water. Any such efforts shall be fully coordinated with the District. The 5 District will cooperate in such efforts as needed, subject to reimbursement by Hydro of the costs 6 incurred by the District. The Parties may enter into "in-lieu" arrangements wherein 7 Eastern/Western deliver imported surface water to the District and pump additional groundwater 8 from their respective service areas. The Parties may also enter into "exchange" agreements 9 wherein Eastern/Western exchange imported water for alternative sources of supply. All such 10 sources shall be of such water quality as to satisfy the requirements of the Regional Water Quality 11 Control Board for introduction into Lake Elsinore.

Hydro shall pay the District the Actual Costs of water purchased by the District for 12 11. Hydro plus an administrative fee of ten percent (10%) of the total purchase price of the water, 13 provided: (i) in the event that the District has any unallocated, available Tier 1 water in a given 14 year, such water shall be made available to Hydro and Hydro shall pay the rate applicable to such 15 water at the time of delivery of such water to Lake Elsinore for the benefit of Hydro, (ii) in the 16 event that Article 21 water is available at any time from Metropolitan in a given year, the District shall purchase and Hydro shall pay the rate applicable to Article 21 supplies at the time of delivery of such water to Lake Elsinore for the benefit of Hydro, and (iii) in the event that the District is able to identify water at a lesser cost than Metropolitan's Tier 2 untreated rate, the District shall purchase such water and the Parties will split the price difference between that water 20 and the then-current Metropolitan Tier 2 untreated water rate equally. The District and its local 21 needs shall have and retain first priority of use to Tier 1 water supplies notwithstanding that Tier 22 1 supplies may have been provided to Hydro in prior years.

23 District will maintain and provide Hydro with an annual accounting of all imports 12. 24 and losses associated with the Hydro Water on an annual basis.

Neither Hydro Water nor Maintenance Water shall be introduced into Lake 25 13. Elsinore at times when such supplies will actually or threaten to result in lake elevation exceeding 26 1247' msl. The Parties agree to cooperate in addressing this and related issues when and if they 27 arise. 28

17 18 19

1

2

3

- 8 -

Consent Judgment

14. District will not interfere with the operation or maintenance of the LEAPS Project, as that project may be approved by FERC, provided the LEAPS Project does not result in a permanent diversion or increased evaporation of water already in Lake Elsinore; interfere with the recreational use of Lake Elsinore; adversely impact fish and wildlife enhancement in and around Lake Elsinore; or in any way frustrate the ability of the District or City to accomplish the objectives and purpose of the Lake Elsinore Management Agreement.

15. Hydro or its assigns shall defend, indemnify and hold EVMWD and its authorized agents harmless from and against any and all loss, damage, liability or expense (including costs and attorneys' fees) which EVMWD may incur as a result of the water delivered for, and Hydro's storage and use of the water in Lake Elsinore for the LEAPS Project, provided that nothing in this paragraph shall require Hydro to indemnify, defend or hold EVMWD harmless from and against any and all loss, damage, liability or expense (including costs and attorneys' fees) arising out of EVMWD's sole negligence or intentional wrongdoing. EVMWD or its assigns shall defend, indemnify and hold Hydro and its authorized agents harmless from and against any and all loss, damage, liability or expense (including costs and attorneys' fees) which Hydro may incur as a result of EVMWD's negligence or intentional wrongdoing associated with the water delivered for, and Hydro's storage and use of the water in Lake Elsinore for the LEAPS Project, provided that nothing in this paragraph shall require EVMWD to indemnify, defend or hold Hydro harmless from and against any and all loss, damage, liability or expense (including costs and attorneys' fees) which Hydro may incur as a result of EVMWD's negligence or intentional wrongdoing associated with the water delivered for, and Hydro's storage and use of the water in Lake Elsinore for the LEAPS Project, provided that nothing in this paragraph shall require EVMWD to indemnify, defend or hold Hydro harmless from and against any and all loss, damage, liability or expense (including costs and attorneys' fees) arising out of Hydro's sole negligence or intentional wrongdoing.

18 16. The term of the obligations to provide Water Supply and Storage is to be equal to
 19 the term of the FERC license issued to Hydro for the LEAPS Project and would automatically
 20 renew upon issuance of a renewal license by FERC.

During the term of the FERC license issued to Hydro for the LEAPS Project, 17. 21 Hydro shall have exclusive rights to generate hydropower at Lake Elsinore. The Parties agree 22 and understand that FERC requires licensees to include certain standard terms and conditions in 23 agreements associated with licensed project works, such as Lake Elsinore. Such terms and 24 conditions are likely to include, but are not limited to, a Linweave clause granting to Hydro the 25 right to perform, or to obtain the District's performance of, any and all acts required by a FERC 26 order without the prior approval of the District. Hydro agrees that, if the District incurs costs as a result of its compliance with such standard FERC provisions, then Hydro will compensate the 27 District for its costs incurred in connection with such compliance. 28

-9-

Consent Judgment

1

2

3

4

5

6

7

8

9

10

11

12

13

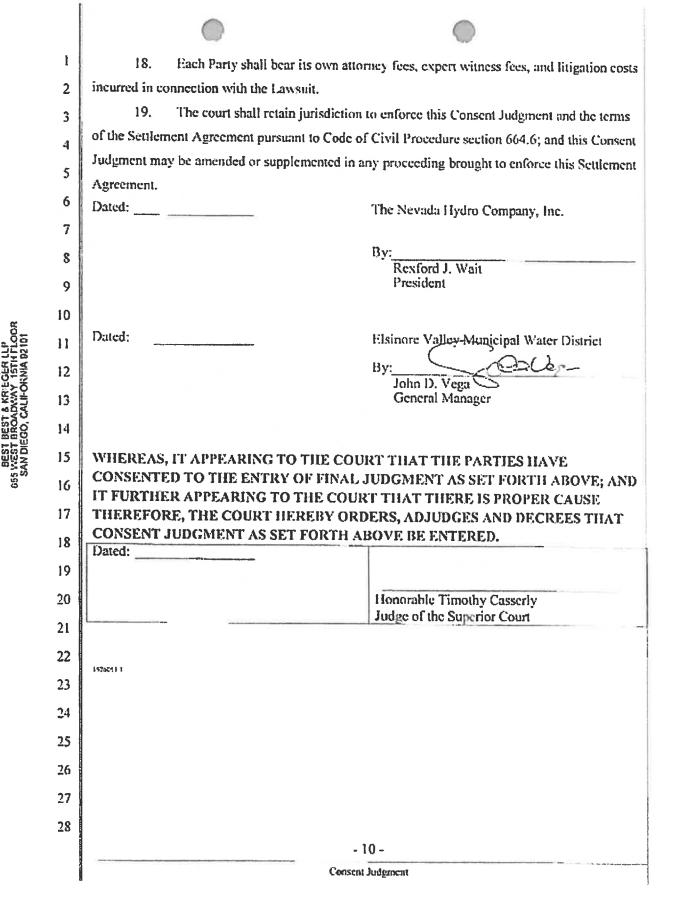
14

15

16

17

		· · · · · · · · · · · · · · · · · · ·			
	T	18. Each Party shall bear its own attorney fees, expert witness fees, and litigation costs			
	2	incurred in connection with the Lawsuit.			
	3	19. The court shall retain jurisdiction to enforce this Consent Judgment and the terms			
	4	of the Settlement Agreement pursuant to Code of Civil Procedure section 664.6; and this Conser			
	5	Judgment may be amended or supplemented in any proceeding brought to enforce this Settlement			
	6	Agreement.			
	7	Dated: 7-24-18 The Nevada Hydro Company, Inc.			
		By:			
	8 9	Rexford J. Wait President			
	10				
10015	11	Dated: Elsinore Valley Municipal Water District			
NIA 92	12	By:			
KRIE(KRIE(MAY, LIFOR	13	John D. Vega General Manager			
COAD COAD COAD	14				
EST BI EST BI I DIEG	15	WHEREAS, IT APPEARING TO THE COURT THAT THE PARTIES HAVE			
SES WI	16	CONSENTED TO THE ENTRY OF FINAL JUDGMENT AS SET FORTH ABOVE; AND			
Ť		IT FURTHER APPEARING TO THE COURT THAT THERE IS PROPER CAUSE			
	17	THEREFORE, THE COURT HEREBY ORDERS, ADJUDGES AND DECREES THAT CONSENT JUDGMENT AS SET FORTH ABOVE BE ENTERED.			
	18	Dated:			
	19				
	20	Honorable Timothy Casserly Judge of the Superior Court			
	21				
	22	(\$220)\$1 1			
	23				
	24				
	25				
	26				
	27				
	28				
		-10- K			
		Consent Judgment			



20190726-5002 FERC PDF (Unofficial) 7/25/2019 8:50:37 PM

0190726-5002 FERC PDF (Unofficial) 7/25/2019 8:50:37 PM
Occument Content(s)
Comments of City of Lake Elsinore.PDF