

SEGH Geochemistry and Health



International Union of Geological Sciences

Manual of

Standard Methods for Establishing the Global Geochemical Reference Network

#### edited by

Alecos Demetriades, Christopher C. Johnson, David B. Smith, Anna Ladenberger, Paula Adánez Sanjuan, Ariadne Argyraki, Christina Stouraiti, Patrice de Caritat, Kate V. Knights, Gloria Prieto Rincón and Gloria Namwi Simubali

International Union of Geological Sciences Commission on Global Geochemical Baselines Special Publication No. 2

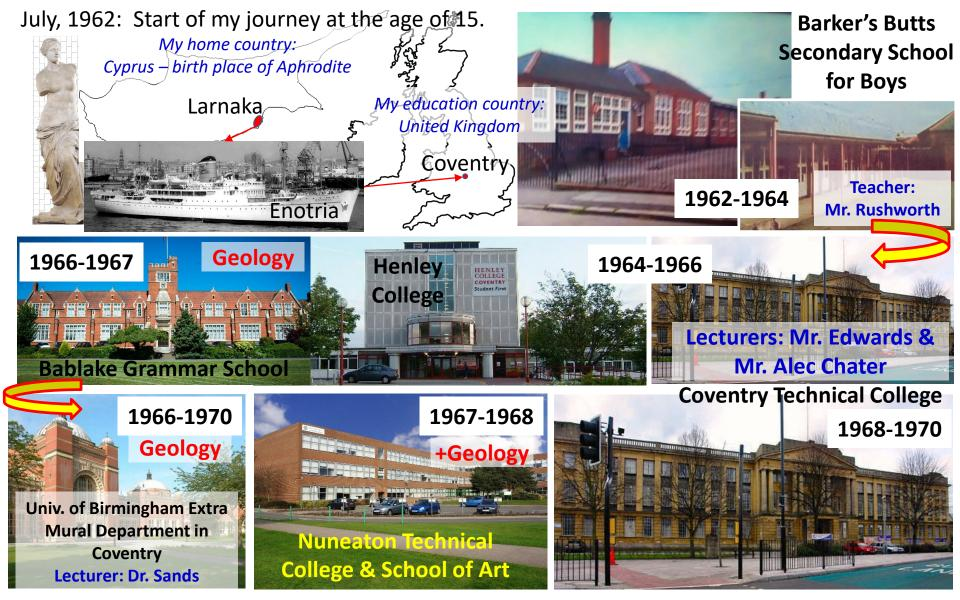
#### International Union of Geological Sciences Manual of Standard Methods for Establishing the Global Geochemical Reference Network

<u>Alecos Demetriades</u>, Christopher C. Johnson, David B. Smith, Anna Ladenberger, Paula Adánez Sanjuan, Ariadne Argyraki, Christina Stouraiti, Patrice de Caritat, Kate V. Knights, Gloria Prieto Rincón and Gloria Namwi Simubali IUGS Commission on Global Geochemical Baselines

Published by The International Union of Geological Sciences Commission on Global Geochemical Baselines

ISBN: 978-618-85049-1-2

the IUGS 60<sup>4</sup>



#### University of London (1970-1974)

#### Queen Mary College B.Sc.(Hons) Geology

1970-1972 & 1973-1974

1974-1975

100

Senate House

Birkbeck College (Geochemistry, Geophysics, Photogeology)

1972-1973

University of Leicester M.Sc. Mining Geology & Mineral Exploration 1974: Prof. John S. Webb Father of "British Applied Geochemistry" INORGANIC GEOCHE MISTRY

> Department of Mineralogy British Museum (Natural History) London

Pergamon Press

💐 Prof. Clifford H. James



a share i is a

Finally, during my retirement at the age of 70 completed my Ph.D. in Applied Geochemistry (2017) at the

> University of Patras School of Natural Sciences Department of Geology



Professor Sotiris Varnavas

#### Why did I do my Ph.D. at such a late age?

As a professional applied geochemist, and not interested to follow an academic career, I was totally devoted to my work at the Hellenic Geological Survey. Hence, I was interested in professional titles and followed the Continual Professional Development (CPD) programme of the Geological Society of London, the European Federation of Geologists and the Institute of Materials, Minerals & Mining for the professional titles of:

- Chartered Geologist (C.Geol.),
- Chartered Scientist (C.Sci.),
- European Geologist (EurGeol), and
- Chartered Engineer (C.Eng.).

As I was registered for the Ph.D. title from 2002, the doctorate thesis was completed out of respect to Professor Sotiris Varnavas before his retirement.



Worked at Rio Tinto Finance and Exploration Ltd. (RioFinEx) as a Researcher in the development of a Global Mineral Deposit Inventory 1972-1973 & Summer months of 1974. Mr. Keith R. Greenleaves




Worked at the Hellenic Institute of Geology and Mineral Exploration (I.G.M.E.) as an Applied Geochemist:

- Eastern Macedonia & Thrace Regional Branch (Oct. 1976 to Sept. 1981), and
- Division of Geochemistry (Oct. 1981 to Nov. 2011 - retired) – Director of the Division from 2008 to 2011.

Since my retirement from the end of November 2011 to the present time, I devoted my time in the work of the EuroGeoSurveys Geochemistry Expert Group and the IUGS Task Group & since 2016 Commission on Global Geochemical Baselines.

During my professional career the four applied geochemists that had a great influence on me were:

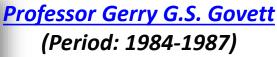


Dr. Arthur Y. Smith (Period: 1976-1978)



Dr. Ashlyn Armour-Brown (Period: 1976-1978)







Professor Bjørn Bølviken (Period: 1986-1993)



From 1976 of my career as an Applied Geochemist until 2022, after 46 years, apart from internal I.G.M.E. project & contract reports and European Commission co-financed project reports, I have actively participated in the writing and editing of:

- 3 European Project Reports
- 3 Geochemical Atlases of Europe
- 1 Text book on Urban Geochemistry
- 6 Mapping Manuals
- 3 Quality Control reports
- 3 Special Issues of the Journal of Geochemical Exploration

And over 100 peer-reviewed papers published

#### SEGH members may be interested in these 3 publications:

Mapping the Chemical Environment of Urban Areas

Editors

Christopher C. Johnson Alecos Demetriades Juan Locutura

2015 🐋

Johnson, C.C., Demetriades, A., Locutura, J. & Ottesen, R.T. (Editors), 2011. *Mapping the Chemical Environment of Urban Areas*. John Wiley & Sons Ltd., Chichester, U.K., 616 pp. [<u>https://www.wiley.com/en-</u>

gb/Mapping+the+Chemical+Environment+of+Urban+Areas-p-9780470670071].

Demetriades, A. & Birke, M., 2015. *Urban Topsoil Geochemical Mapping Manual (URGE II)*. EuroGeoSurveys, Brussels, 52 pp. [https://doi.org/10.5281/zenodo.7319866].



CCOSE

BGR

URBAN GEOCHEMICAL MAPPING MANUAL Sampling, Sample preparation, Laboratory analysis, Quality control check, Statistical processing and Map plotting

uroGeoSurve

trussals 2015

Demetriades, A. & Birke, M., 2015. Urban Geochemical Mapping Manual: Sampling, Sample preparation, Laboratory analysis, Quality control check, Statistical processing and Map plotting. EuroGeoSurveys, Brussels, 162 pp.

[https://doi.org/10.5281/zenodo.7319969].

#### What are the elements to achieve success in your work?

Success in your work needs the following 9 elements:

- ✓ Perseverance
- ✓ Patience
- ✓ Determination
- ✓ Self improvement
- ✓ Teamwork
- ✓ Enthusiasm
- ✓ Positive thinking
- ✓ Passion
- ✓ Balance

If one of these elements is missing, then you must think if this profession is right for you.

#### How to deal with your work and be successful?

"<u>Michael Faraday</u> (1791-1867) may have suggested that the formula for scientific success is:

"Work, Finish, Publish"

but Faraday said that back in the 19<sup>th</sup> century. In 2016, there are plenty of compelling reasons to tack another item onto the end of the list. Millions of scientific articles are published each year, making your work just a drop in the ocean (and we have authors who do a lot of work). In order to ensure that your work is read, cited, and has impact, it's becoming increasingly necessary to add a little self-promotion to your workflow." Hence, <u>The Electrochemical</u> <u>Society</u> is proposing to add "**Promote**" at the end of the list:

#### "Work, Finish, Publish, Promote"

#### How to deal with your research work and be successful?

<u>Jules Henri Poincaré</u> (1854-1912) was a French mathematician, theoretical physicist, engineer, and philosopher of science. He is often described as a polymath, and in mathematics as "*The Last Universalist*", since he excelled in all fields of the discipline as existed during his lifetime. His quotation is of interest to your research work as applied geochemists concerned with environmental and health related issues:

"Science is built up with facts, as a house is with stones.

But a collection of facts is no more a science than a heap of stones is a house".

I will end up this philosophical opening with another quotation by <u>Michael Faraday</u>: "Nothing is too wonderful to be true if it be consistent with the laws of nature. There's nothing quite as frightening as someone who knows he is right. It is right that we should stand by and act on our principles; but not right to hold them in obstinate blindness, or retain them when proved to be erroneous."

So, the only way to show your magnanimity and professionalism is to accept when you are proven wrong.





#### 1984

#### Initial concept of a world radiometric map

At the International Atomic Energy Agency's workshop in Sweden there was a discussion:-

On the global mapping of the naturally occurring radioactive elements (K, U, and Th) using ground and airborne scintillometry.

It was recognised that other elements should be included.





## What was the incident that shocked the World with a possible global disaster?





## The Chernobyl accident in Ukraine, 26 April 1986, catalysed interest in global-scale geochemistry.

Source: https://www.siasat.com/ukraine-risks-repeating-chernobyl-disaster-2384806/





## However, Is it the only anthropogenic induced hazard that humanity is facing?





# We are now in a New destructive era the Anthropocene

Humans, ever since their appearance on Earth have been modifying the natural environment in order to improve their living and working conditions.

So, we are now in a new geological era, the <u>Anthropocene</u>, characterised by humanity's extensive destructive impact on the Earth's landscapes.

According to Margaret Atwood (2015\*)

"It's Not Climate Change – It's Everything Change"

\*(https://medium.com/matter/it-s-not-climate-change-it-s-everything-change-8fd9aa671804)





We are now in a New destructive era the Anthropocene


These anthropogenic induced environmental changes affect the quality of:

the air we breathe (see <u>Xiangdong</u> <u>Li's SEGH Fellows webinar</u>);

- > the water we drink, and
- $\succ$  the soil in which we grow our food.

In fact, they affect our exposure to infectious diseases, and even the habitability of the places where we live, work and play.

The **Anthropocene** defines Earth's most recent geological time period as being human-influenced, or anthropogenic, based on overwhelming global evidence that atmospheric, geological, hydrological, biospherical and other earth system processes are now altered by humans.



#### **ESRI's Anthropocene Atlas**





We are Living in The Age of Humans



of Earth's land surface outside of ice sheets is managed by humans.

The map at left, developed by the Wildlife Conservation Society, reflects patterns of roads, urban concentrations, agriculture and other factors to show the extent of human modification of the landscape. Green represents minimal human impact; orange, red and purple reflect a high degree of human activity.

CLICK on the locations below to see examples of highly managed landscapes:

The Netherlands is home to this geometric array of fields and villages called the Zuiderzeewerken, an expanse of reclaimed land created by diking and draining portions of the Zuiderzee, a shallow inlet of the North Sea.

Green indicates the least modification (e.g., by agriculture, deforestation, urbanisation) and Red the most.

#### Forest Landscape Integrity Index 2019 map of the Earth: Annual global index of forest condition measured by degree of anthropogenic modification

<u>Grantham et al. (2020) "Anthropogenic modification of forests means only 40%</u> of remaining forests have high ecosystem integrity". Nature Communications, **11**(1), 5978.

#### Forests taken over by agriculture





#### **Mining operations**



#### **Industrial operations**



https://sogh.se/soghs-mission-on-planetary-health/



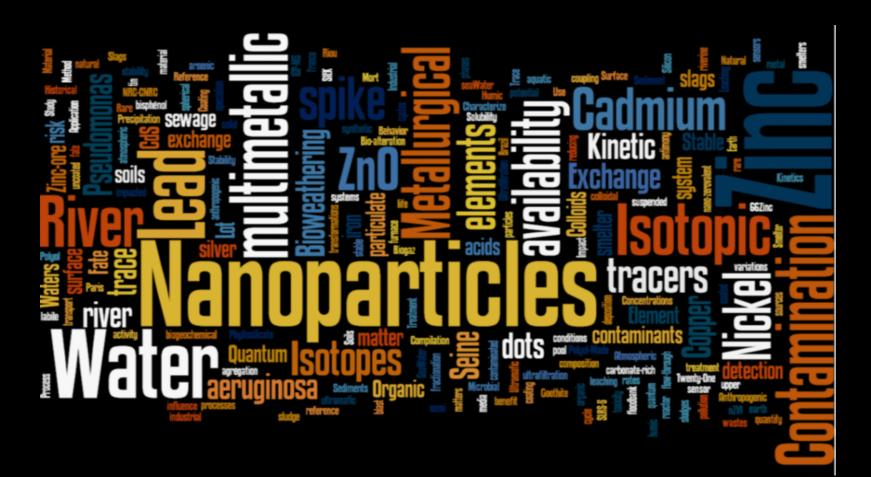
Cape Coral, Florida, home to more canals than any other city in the world. Photograph: Planet

Rubbish tips, full of long-lived materials, will far outlast humans. (Mahmoud Zayat: AFP)



Plastics Recycling, Nairobi, Kenya. Photo © Edward Burtynsky

#### **Anthropocene and Emerging Contaminants**



https://www.researchgate.net/lab/Anthropocene-and-Emerging-Contaminants-Yann-Sivry



http://www.globalgeochemicalbaselines.eu/

#### SO, HOW CAN WE STUDY THE CHANGES?

# Geochemical mapping provides the tools of visualising the spatial variation and intensity of the human induced threats

https://blog.efmdglobal.org/2019/07/09/leadership-for-the-anthropocene/





# The question is what sort of global geochemical baseline mapping do we need?

# We do not need just any global geochemical database.

Darnley *et al.* (1995, p.x) justified the need of a harmonised global geochemical database with the following timeless statements:



"Everything in and on the Earth - mineral, animal and vegetable - is made ..... from naturally occurring chemical elements.

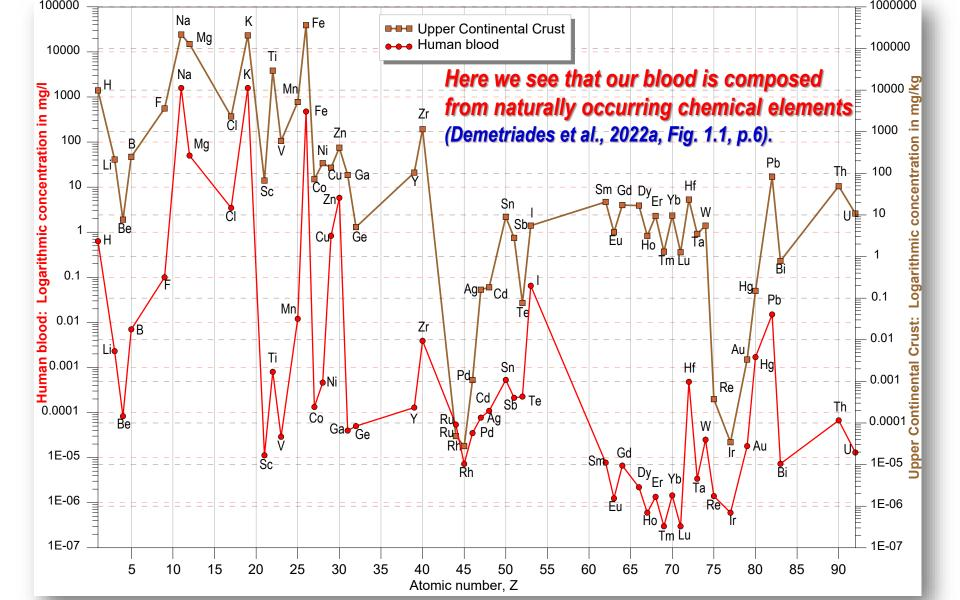
Arthur G. Darnley 1930-2006 Project leader of IGCP 259 & 360

IUGS Commission on 'Global Geochemical Baselines'

Mapping the Geochemist

of the Earth's Land Surface

The existence, quality and survival of life depends upon the availability of elements in the correct proportions and combinations" (Darnley et al., 1995, p.x).





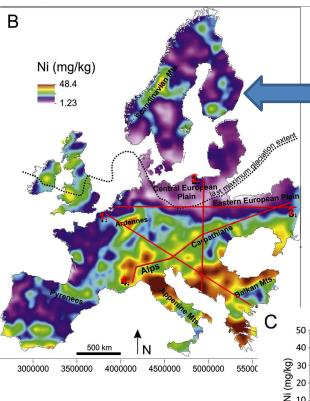




2000 Presidential Address: Grand Challenges in Earth and Environmental Sciences: Science, Stewardship, and Service for the Twenty-First Century stated "Documenting and understanding natural variability is a vexing topic in almost every environmental problem: How do we recognize and understand changes in natural systems if we don't understand the range of baseline levels?" (Zoback, 2001, p.41).

Source GSA Today, December 2001:

https://www.geosociety.org/gsatoday/archive/11/12/pdf/i1052-5173-11-12-41.pdf



#### (Jordan et al., 2018, Fig. 5, p.149)

10 0

Ó

500

1000

distance (km)

1500

#### Variable geochemical baseline levels

B. Interpolated Ni concentrations map with traces of crosssections shown below.

C. Cross-sections of Ni concentrations made in different directions to capture the main spatial features. Large slope-breaks are shown with thick red lines and trend envelope with orange dashed line.

0

Ó

500

1000

distance (km)

1000

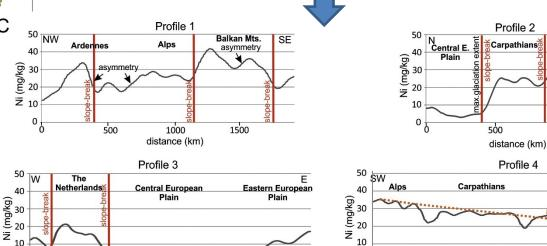
1500

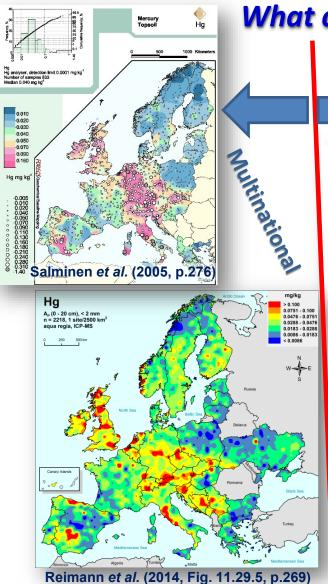
NE

Eastern European

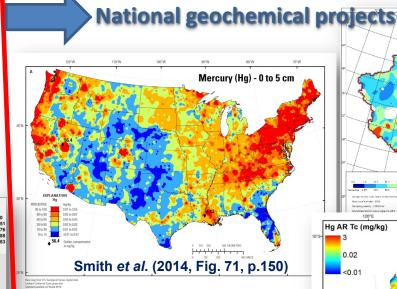
Plain

\*\*\*\*\*\*\*\*\*\*\*

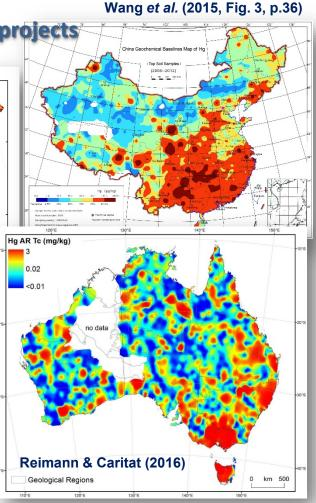




### What continental-scale geochemical surveys are presently available?



Further, there are ongoing national geochemical surveys in Mexico, Colombia, Peru, Argentina .....



## Question 1: Are geochemical data interoperable at the National and International scales?



Source: EuroGeoSurveys (https://www.eurogeosurveys.org/)

Question 1: Are geochemical data *interoperable* at the National and International scales?

## <u>**Answer 1**</u>: Definitely NOT because of lack of standardised:-



- Sample preparation,
- Quality control and
- Analytical protocols

make it difficult to impossible to merge the existing geochemical data sets.

## Question 2: How can <u>standardisation</u> and <u>harmonisation</u> of geochemical data be achieved at the National and International level?





Mapping the Geochemistry of the Earth's Land Sur<u>face</u>

IUGS Commission on Global Geochemical Baselines Question 2: How can standardisation and

harmonisation of geochemical data be achieved at the National and International level?

<u>Answer 2</u>: The answer to the second question is given in the "Blue Book" and the recently published "International Union of Geological Sciences Manual of Standard Methods for Establishing the Global Geochemical Reference Network" for the production of internally consistent qualitycontrolled global geochemical data sets for multipurpose use.

#### A global geochemical database

for environmental and resource management

Final Report of IGCP Project 259.



Report of IGCP 259 "International Geochemical Mapping" published in 1995

> http://globalgeochemicalbaselines.eu.176-31-41-129.hsservers.gr/datafiles/file/Blue\_Book\_GGD\_IGCP259.pdf

International Union of Geological Sciences Manual of

Standard Methods for Establishing the Global Geochemical Reference Network

#### edited by

Alecos Demetriades, Christopher C. Johnson, David B. Smith, Anna Ladenberger, Paula Adánez Sanjuan, Ariadne Argyraki, Christina Stouraiti, Patrice de Caritat, Kate V. Knights, Gloria Prieto Rincón and Gloria Namwi Simubali

International Union of Geological Sciences Commission on Global Geochemical Baselines Special Publication No. 2

Approved as official publication for the IUGS 60<sup>th</sup> anniversary celebration 2022

Published by The International Union of Geological Sciences Commission on Global Geochemical Baselines

ISBN: 978-618-85049-1-2

http://www.globalgeochemicalbaselines.eu/content/174/iugs-manual-ofstandard-methods-for-establishing-the-global-geochemical-referencenetwork-/

2022

# Standardised procedures must be used:-

- Randomised sampling.
- Samples collected by the same procedure, using the same equipment.
- Samples prepared in the same laboratory, and
- Samples analysed in the same laboratory with the same analytical method or methods.

At all stages a strict quality controlled procedure must be installed.

All standardised procedures are described in:

International Union of Geological Sciences Manual of

Standard Methods for Establishing the Global Geochemical Reference Network

#### edited by

Alecos Demetriades, Christopher C. Johnson, David B. Smith, Anna Ladenberger, Paula Adánez Sanjuan, Ariadne Argyraki, Christina Stouraiti, Patrice de Caritat, Kate V. Knights, Gloria Prieto Rincón and Gloria Namwi Simubali

International Union of Geological Sciences Commission on Global Geochemical Baselines Special Publication

No. 2

Published by The International Union of Geological Sciences Commission on Global Geochemical Baselines

ISBN: 978-618-85049-1-2

ublication fo the IUGS 60<sup>#</sup>

celebratic 2022

#### The subject of this webinar:

Demetriades, A., Johnson, C.C., Smith, D.B., Ladenberger, A., Adánez Sanjuan, P., Argyraki, A., Stouraiti, C., Caritat, P. de, Knights, K.V., Prieto Rincón, G. & Simubali, G.N. (Editors), 2022. International Union of Geological Sciences Manual of Standard Methods for Establishing the Global Geochemical **Reference Network.** IUGS Commission on **Global Geochemical Baselines, Athens,** Hellenic Republic, Special Publication, 2, xliv, 515 pages, 375 figures, 35 Tables, 5 Annexes and 1 Appendix, ISBN: 978-618-85049-1-2; https://www.globalgeochemicalbaselines.eu/

<u>content/174/iugs-manual-of-standard-</u> methods-for-establishing-the-global-

geochemical-reference-network-/;

https://doi.org/10.5281/zenodo.7307696.

International Union of Geological Sciences Manual of

Standard Methods for Establishing the Global Geochemical Reference Network

edited by Alecos Demetriades, Christopher C. Johnson, David B. Smith, Patrice de Caritat, Anna Ladenberger, Gloria Prieto Rincón, Gloria Namwi Simubali, Paula Adánez Sanjuan, Christina Stouraiti and Ariadne Argyraki

International Union of Geological Sciences Commission on Global Geochemical Baselines Special Publication No. 2



"Everything in and on the Earth - mineral, animal and vegetable - is made from one, or generally some combination of, the natural chemical elements occurring in the rocks of the Earth's crust and the surficial materials derived from them. Everything that is grown, or made, depends upon the availability of the appropriate elements. The existence, quality and survival of life depends upon the availability of elements in the correct proportions and combinations. Because natural processes and human activities are continuously modifying the chemical composition of our environment, it is important to determine the present abundance and spatial distribution of the elements across the Earth's surface in a much more systematic manner than has been attempted hitherto" (Damley et al., 1995, p.x). Although such a global database is urgently needed for multi-purpose use, the systematic attempt is still in its infancy because of the non-existence of a manual of comprehensive and standardised methods of sampling and other supporting procedures. The current 'International Union of Geological Sciences Manual of Standard Methods for Establishing the Global Geochemical Reference Network fills this gap. The Manual follows the concept of 7356 Global Terrestrial Network grid cells of 160x160km, covering the land surface of Earth, with five random sites within each grid cell for the collection of samples. This allows the establishment of the standardised Global Geochemical Reference Network with respect to rock, residual soil, humus, overbank sediment, stream water, stream sediment and floodplain sediment. Apart from the instructions for the collection of samples, the Manual covers sample preparation and storage. development of reference materials, geoanalytical methods, guality control procedures, geodetic and parametric levelling of existing data sets, data conditioning for the generation of time-independent geochemical data, management of data and map production, and finally project management. The methods described herein, apart from their use for Establishing the Global Geochemical Reference Network, can be used in other geochemical surveys at any mapping scale.



https://www.globalgeochemicalbaselines.eu/content/174/iugs-manual-of-standard-methodsfor-establishing-the-global-geochemical-reference-network-/





The Executive Committee of the International Union of Geological Sciences at its 77<sup>th</sup> meeting in Paris (16-18 March 2022), unanimously approved the "International Union of Geological Sciences Manual of Standard Methods for Establishing the Global Geochemical Reference Network" to be published as a formal IUGS Publication for its 60<sup>th</sup> Anniversary celebration.

The IUGS Executive Committee members John Ludden (President), Hassina Mouri (Vice President), Daekyo Cheong (Vice President), Stanley C. Finney (Secretary-General), Hiroshi Kitazato (Treasurer), Qiuming Cheng (Past President), Silvia Peppoloni (Councillor), Claudia Inés Mora (Councillor), Jennifer McKinley (Councillor), and Ludwig Stroink (Councillor) are thanked for approving the publication of this Manual. International Union of Geological Sciences Manual of

Standard Methods for Establishing the Global Geochemical Reference Network

edited by Alecos Demetriades, Christopher C. Johnson, David B. Smith, Patrice de Caritat, Anna Ladenberger, Gloria Prieto Rincón, Gloria Namwi Simubali, Paula Adánez Sanjuan, Christina Stouraiti and Ariadne Argyraki

International Union of Geological Sciences Commission on Global Geochemical Baselines Special Publication No. 2



\*Everything in and on the Earth - mineral, animal and vegetable - is made from one, or generally some combination of, the natural chemical elements occurring in the rocks of the Earth's crust and the surficial materials derived from them. Everything that is grown, or made, depends upon the availability of the appropriate elements. The existence, quality and survival of life depends upon the availability of elements in the correct proportions and combinations. Because natural processes and human activities are continuously modifying th hemical composition of our environment, it is important to determine the present abundance and spatial distribution of the elements across the Earth's surface in a much more systematic manner than has bee attempted hitherto" (Damley et al., 1995, p.x). Although such a global database is urgently needed for multi-purpose use, the systematic attempt is still in its infancy because of the non-existence of a manual of comprehensive and standardised methods of sampling and other supporting procedures. The current 'International Union of Geological Sciences Manual of Standard Methods for Establishing the Global Geochemical Reference Network fills this gap. The Manual follows the concept of 7356 Global Terrestria letwork grid cells of 160x160km, covering the land surface of Earth, with five random sites within each grid cell for the colle samples. This allows the establishment of the standardised Global Geochemical Reference Network with respect to rock, residual soil numus, overbank sediment, stream water, stream sediment and floodplain sediment. Apart from the instructions for the collection samples, the Manual covers sample preparation and storage, development of reference materials, geoanalytical methods, quality trol procedures, geodetic and parametric levelling of existing data sets, data conditioning for the generation of time-independent geochemical data, management of data and map production, and finally project management. The methods described herein, apart from their use for Establishing the Global Geochemical Reference Network, can be used in other geochemical surveys at any mapping scale.

#### 

## **Contents of the Manual**

#### General Introduction Global Terrestrial Network Grid Cells, Selection of Sample Sites, and Samples to be Collected Sample Print Developm

Sampling Methods:

- Rock
- Residual soil
- Humus
- Stream water
- Stream sediments
- Overbank & Floodplain sediments

Coodatic Lovallin	a of Evicting Good	hemical Data Sets
		Helling Data Sets

Parametric Levelling of Existing Geochemical Data Sets

Sample Preparation and Storage

Development of Reference Materials for External Quality Control

**Geoanalytical Methods and Requirements** 

**Quality Control Procedures** 

Data Conditioning Methods: Generating Time Independent Geochemical Data

Data Management and Map Production

**Project Management** 

**Field Observation Sheets** 

#### 51 contributors from 23 countries, and 23 peer reviewers from 13 countries.





# **Question 3:** How is the global-scale geochemical sampling campaign planned?

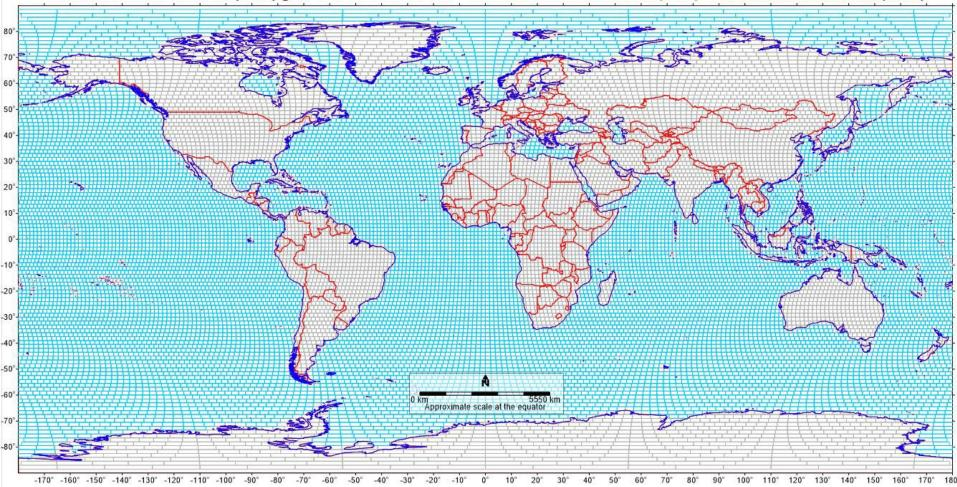
## Answer 3: The starting point is the Global Reference Network (GRN), which consists of 19,833 grid cells of 160x160 km.

#### It consists of the:

Global Terrestrial Network (GTN) and
Global Marine Network (GMN).

## **GLOBAL REFERENCE NETWORK GRID CELLS**

Global Reference Network (GRN) grid cells of 160x160 km = Global Terrestrial Network (GTN) + Global Marine Network (GMN)





....<u>Answer 3</u>....: In our case, the starting point is the Global Terrestrial Network (GTN) grid cells.

The land surface of the Earth is covered by 7356 grid cells of 160x160 km.

